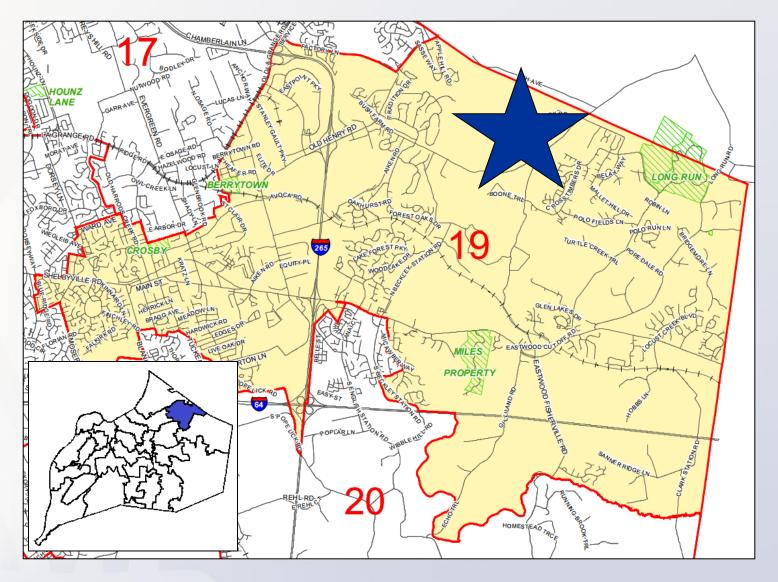
21-ZONE-0001 AIKEN NORTH



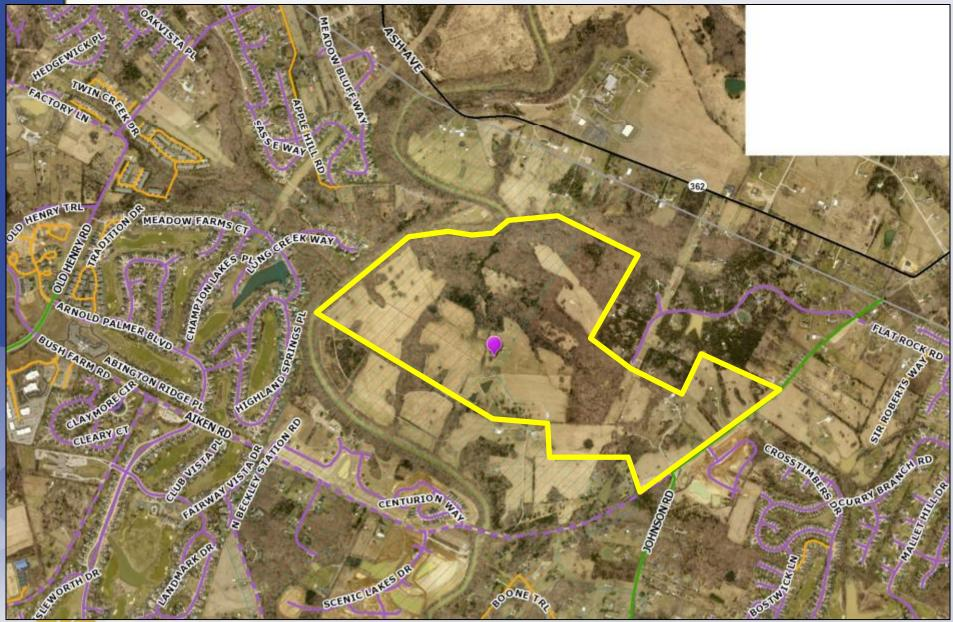


Planning & Zoning Committee
August 31, 2021



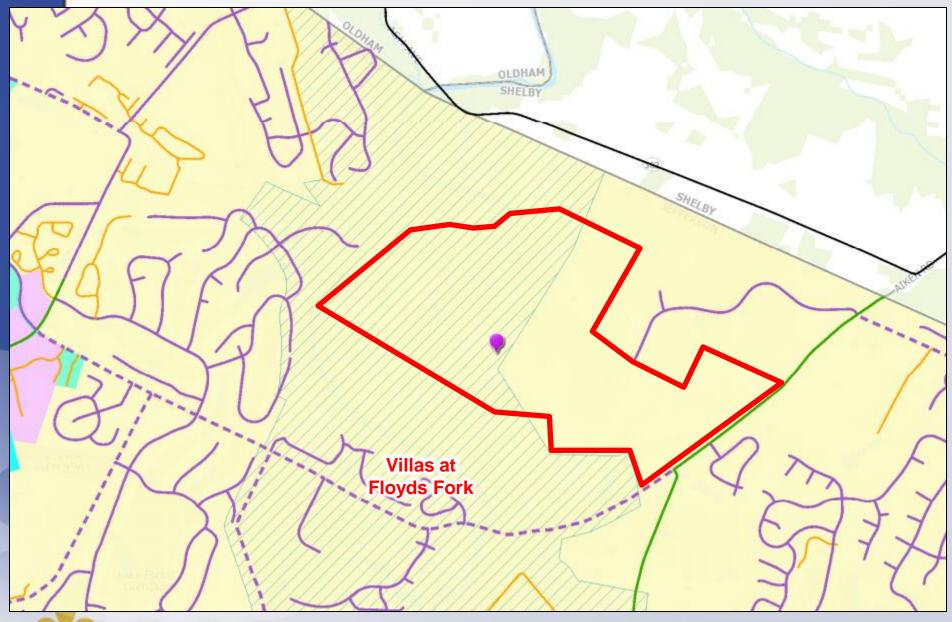
16907, 16907R, 16909 & 17401 Aiken Road District 19 - Anthony Piagentini

Louisville



Louisville

Existing: Single Family/Ag Proposed: Residential



Louisville

Existing: R-4/N Proposed: PRD/N

Requests

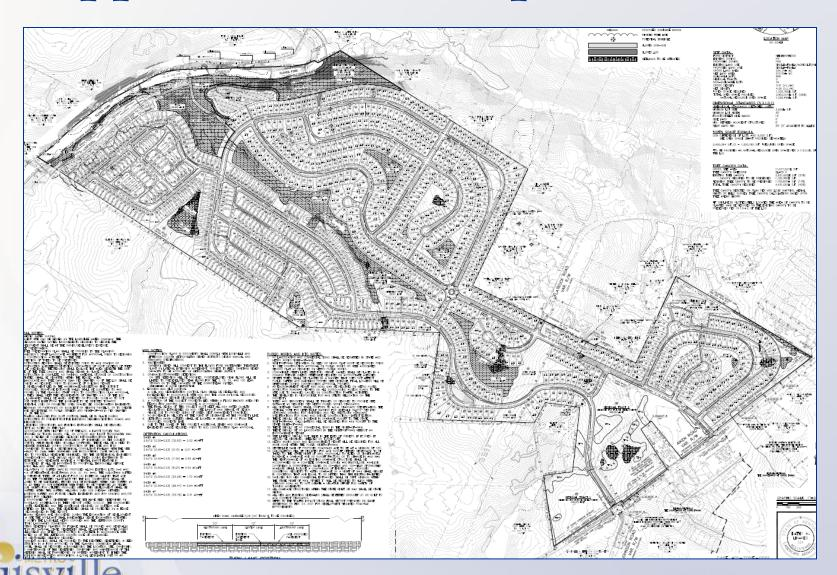
- Change in Zoning from R-4 Single-Family Residential to PRD Planned Residential Development
- Detailed District Development/Major
 Preliminary Subdivision Plan (21-MSUB-0001)



Case Summary

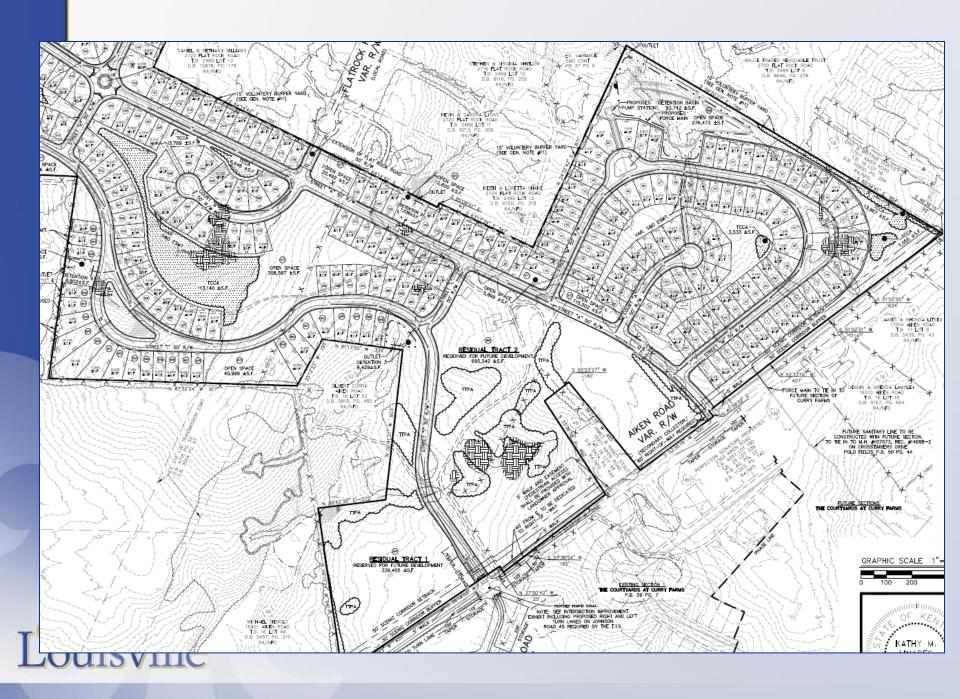
- 866 lots on 254.31 acres
- 2 miles from Old Henry Road activity center
- Public sidewalks and stub connections provided
- Environmental or archaeological reports have been provided with this application and published with the public hearing material.
- Required buffers have been provided on the proposed development plan for Floyds Fork and each cemetery.
- Steep slopes have generally been avoided and any remediation necessary for disturbance of slope or karst features will be provided as described in the karst and slope reports.
- Open space is being provided as required by the Planned Residential Development District for a total of 1.2 million sq. ft.
 of natural resource open space.

Applicant's Development Plan









Public Meetings

- Neighborhood Meeting held 8/24/2019
- LD&T meeting on 7/8/2021
- Planning Commission public hearing on 8/5/2021
 - Two people spoke as neutral.
 - Motion to recommend approval of the change in zoning from R-4 to PRD by a vote of 5-0.

