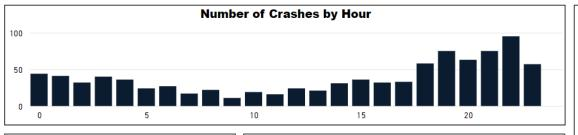


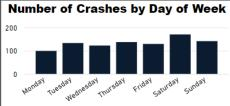
VISION ZERO LOUISVILLE

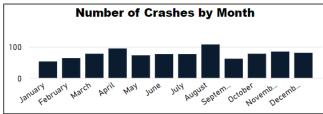
Public Works Committee
May 31, 2022

 $\triangledown \times \blacksquare \ \square \ \triangle \ \nabla \times \blacksquare \ \triangle \times \triangle \ \nabla \times \blacksquare \ \square \ \triangle \times \triangle \ \nabla \times \blacksquare$

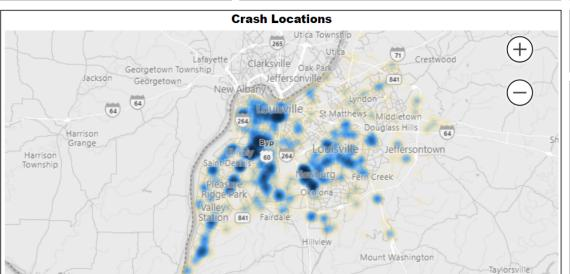
Fatalities January 2014 – March 2022



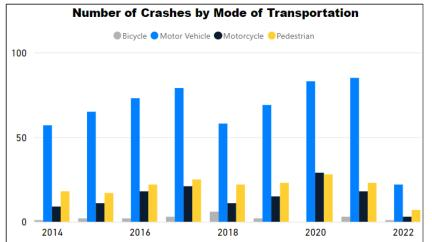


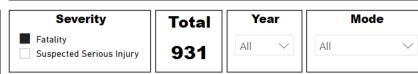


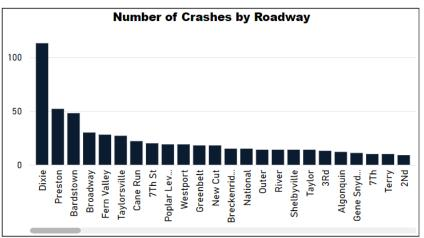
© 2022 TomTom, © 2022 Microsoft Corporation Terms



Shepherdsville







What is Vision Zero?

Traditional

Prevent crashes

Prevent deaths and serious injuries

Improve human behavior

Design for human mistakes/limitations

Control speeding

Reduce system kinetic energy

Individuals are responsible

Share responsibility

Proactively identify and address risks





We know how to save 31,500 lives a year.

3/4 of the way to 42,060, the estimated deaths in 2020

What are we waiting for?

Improved Emergency Response 2,500 lives per year

Source: Rand Report



Modal Shift 3,000 lives per year

Source: APTA Report



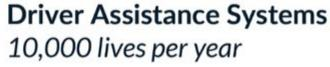
Roadway Design 3,000 lives per year

Source: AAA Report



Lowering Speeds 4,000 lives per year

Source: IIHS Report & NACTO Report

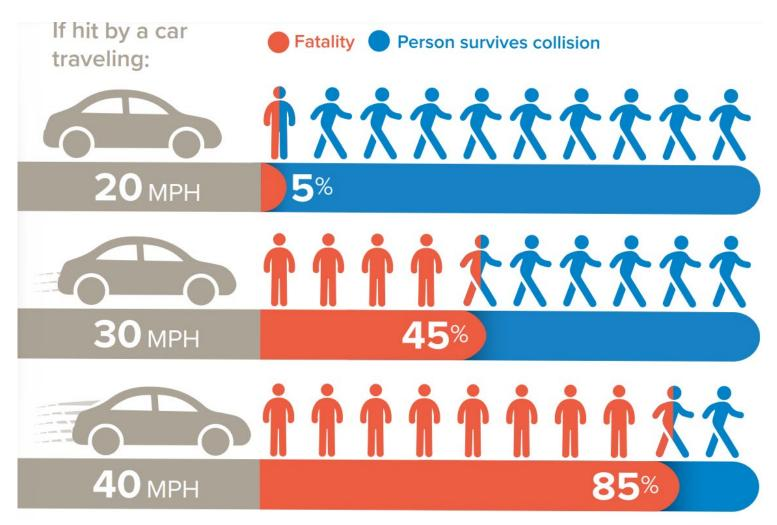


Source: Rand Report

Alcohol Detection Systems 9,000 lives per year

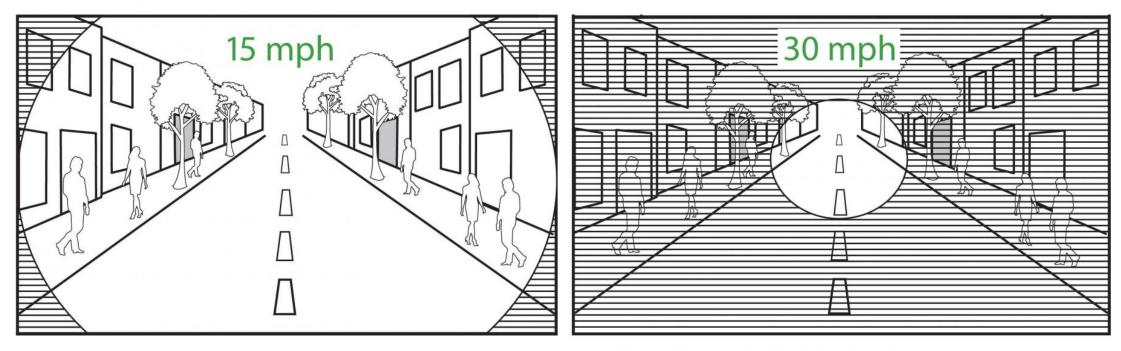
Source: IIHS Report

Reduce Speeds



Source: NTSB "Reducing Speeding-Related Crashes Involving Passenger Vehicles"

Reduce Speeds



Field of vision based on speed of motorist. Source: Walkable City Rules by Jeff Speck

Reduce Speeds

STOPPING DISTANCE FOR A VEHICLE TRAVELING AT...

Roadway Design



Pavement Friction Management



Lighting



Local Road Safety Plans



Road Safety Audit



Backplates with Retroreflective **Borders**



Corridor Access Management



Dedicated Left- and Right-Turn Lanes at Intersections



Reduced Left-Turn Conflict Intersections



Roundabouts



Systemic Application of Multiple Low-Cost **Countermeasures at Stop-Controlled** Intersections



Yellow Change Intervals



Speed Safety Cameras



Variable Speed Limits



Appropriate Speed Limits for All Road Users



Crosswalk Visibility **Enhancements**



Bicycle Lanes



Rectangular Rapid Flashing Beacons (RRFB)



Leading Pedestrian Interval



Medians and Pedestrian Refuge Islands in Urban and Suburban Areas



Pedestrian Hybrid Beacons



Road Diets (Roadway Reconfiguration)



Walkways



Wider Edge Lines



Enhanced Delineation for Horizontal Curves



Longitudinal Rumble Strips and Stripes on **Two-Lane Roads**



SafetyEdgeSM



Roadside Design Improvements at Curves



Median Barriers

Mode Shift



Source: CalBike "What are Complete Streets?"

Nexus with Other Priorities

Complete Streets

Sustainability

Economic Development

Equity



Supporters of Vision Zero Strategies

- AAA Foundation for Traffic Safety
- Advocates for Highway and Auto Safety
- CDC: Centers for Disease Control and Prevention
- FHWA: Federal Highway Administration
- GHSA: Governors Highway Safety Association
- IACP: International Association of Chiefs of Police
- IIHS: Insurance Institute for Highway Safety
- NACTO: National Association of City Transportation Officials
- NHTSA: National Highway Traffic Safety Administration
- NSA: National Sheriffs' Association
- NSC: National Safety Council
- NTSB: National Transportation Safety Board
- TRB: Transportation Research Board of the National Academies
- Vera Institute of Justice

Next Steps



Call to Action

- 1. Commit to zero deaths by 2050.
- 2. Formally join the Vision Zero Network.
- 3. Pursue funding for capital projects.
- 4. Be flexible. Re-evaluate data.
- 5. Look out and take good care of each other.

