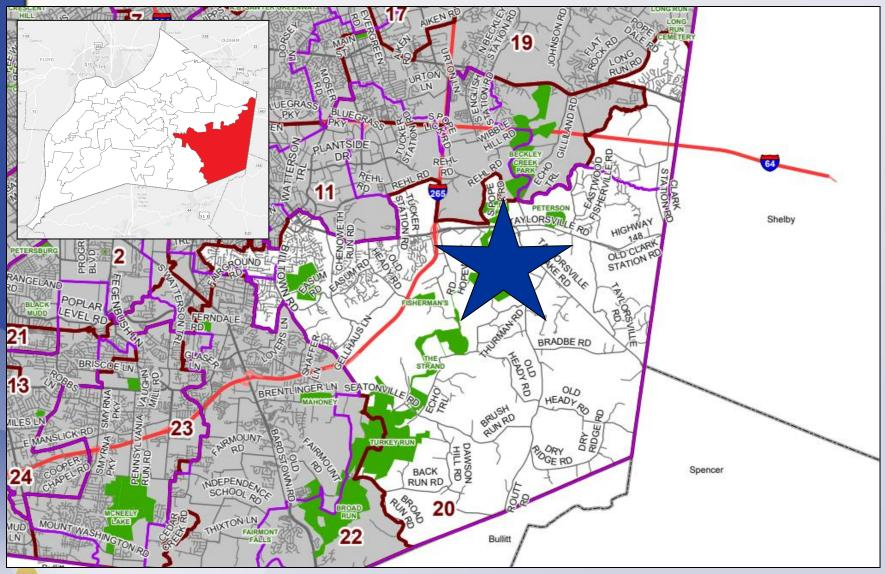
22-STRCLOSURE-0013 OLD TAYLORSVILLE ROAD CLOSURE





Planning & Zoning Committee
November 1, 2022





Request(s)

Closure of Public Right-of-way



Case Summary

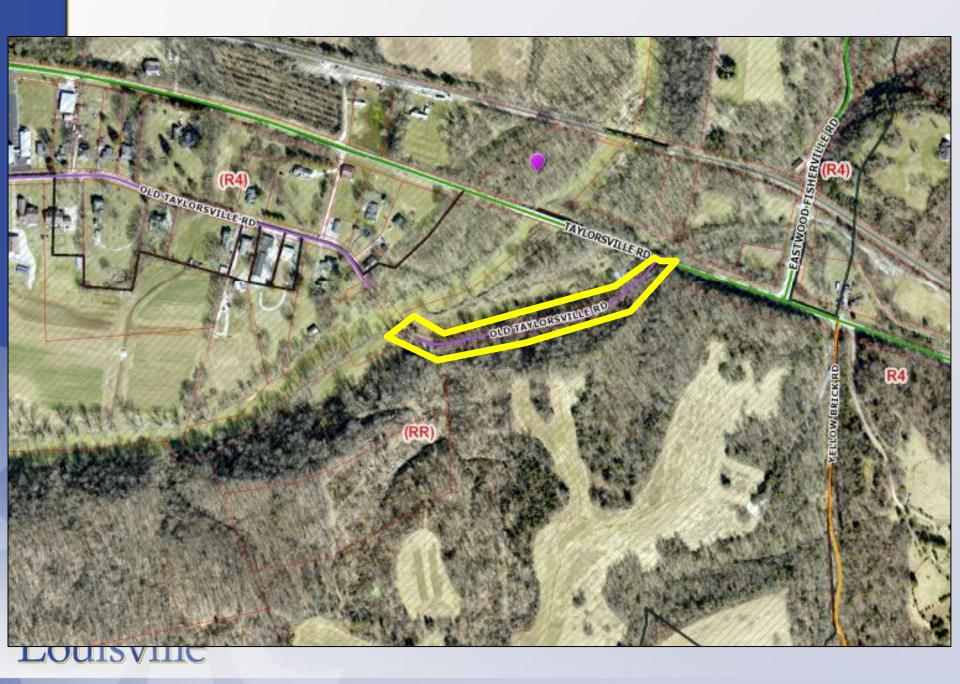
- Close a portion of Old Taylorsville Road south of Taylorsville Road and terminating at Floyds Fork
- Closure area includes a portion of the roadway
- Adjacent to 15217, 15400, and 15202
 Taylorsville Road
- 30' wide access easement proposed to accommodate utilities



Technical Review

- The applicant has agreed to provide easements to the water company and other utilities in the closure area.
- All affected agencies have agreed to the closure or declined to comment.





Site Photos-Subject Property

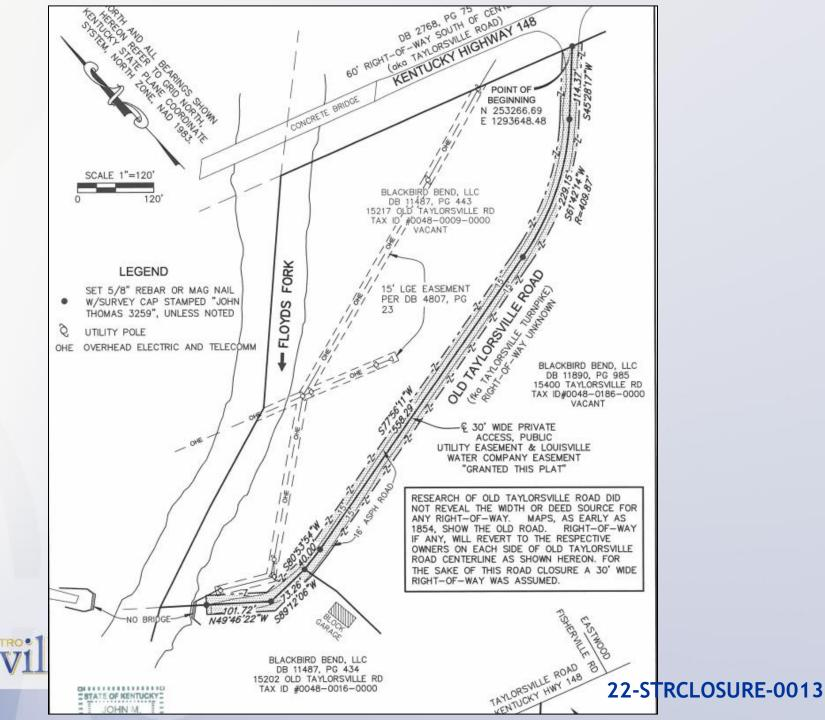








T



Public Meetings

- LD&T meeting on 8/22/2022
- Planning Commission public hearing on 10/6/2022
 - No one spoke in opposition.
 - Motion to recommend approval of the closure passed by a vote of 8-0.

