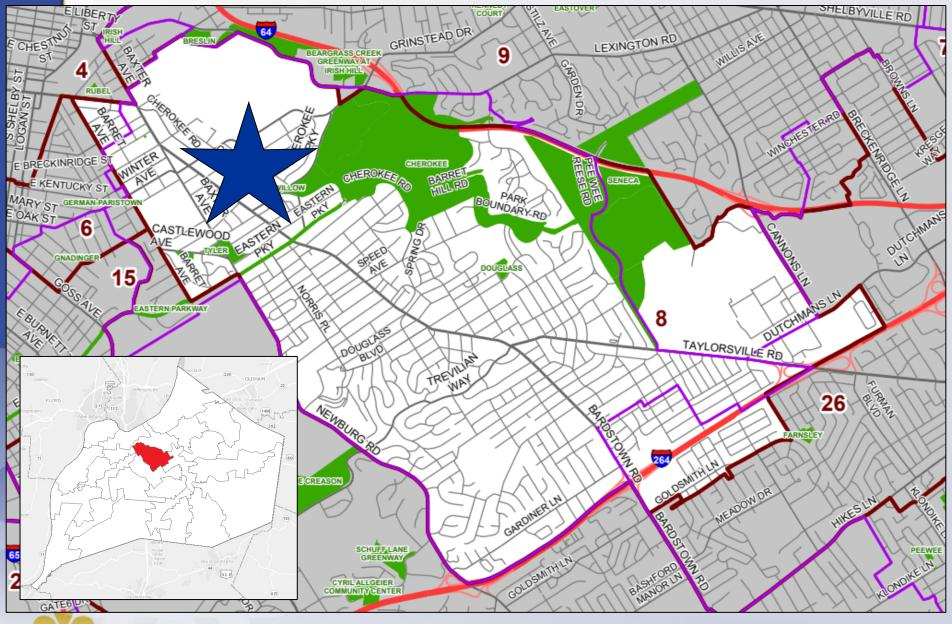
22-ZONE-0097 1140 CHEROKEE ROAD





Planning & Zoning Committee November 15, 2022





1140 Cherokee Road
District 8 - Cassie Chambers Armstrong



Louisville

Existing: Vacant Proposed: Residential



Existing: R-5B/TN Proposed: R-8A/TN

Requests

Change in zoning from R-5B to R-8A

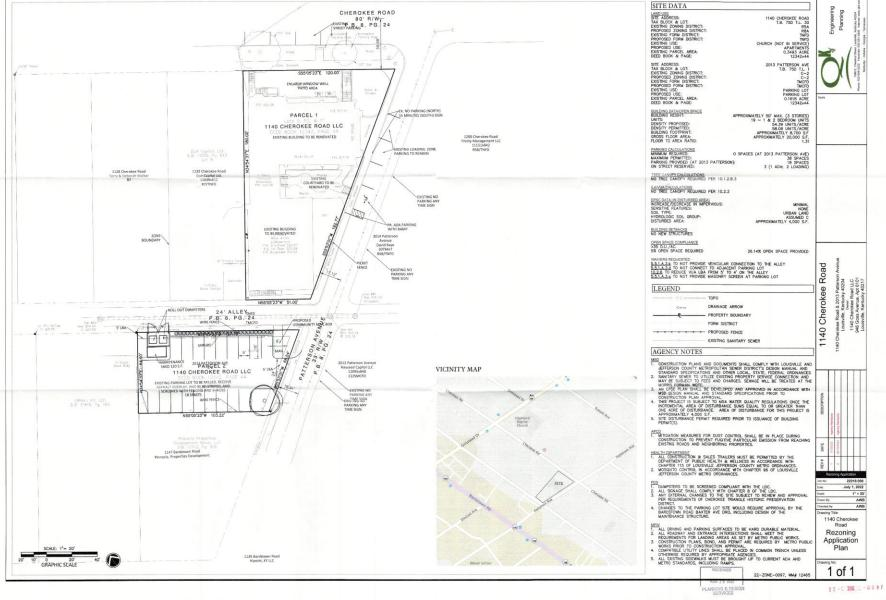
Detailed District Development Plan



Project Summary

- The proposal is to construct up to 19 multifamily dwelling units by renovating a vacant church.
- The subject site contains approximately .3493 acres.
- The site is located in the Cherokee Triangle area of Louisville Metro within the Traditional Neighborhood form district.





Current Elevations – Under review per Cherokee Triangle






Subject Site - Cherokee



Subject Site – At Corner



Subject Site - Patterson





Parking Lot Site





Public Meetings

- Neighborhood Meeting on 12/20/2021
- LD&T meeting on 9/22/2022
- Planning Commission public hearing on 10/18/2022
 - One person spoke in opposition.
 - Motion to recommend approval of the change in zoning from R-5B to R-8A by a vote of 7-0.

