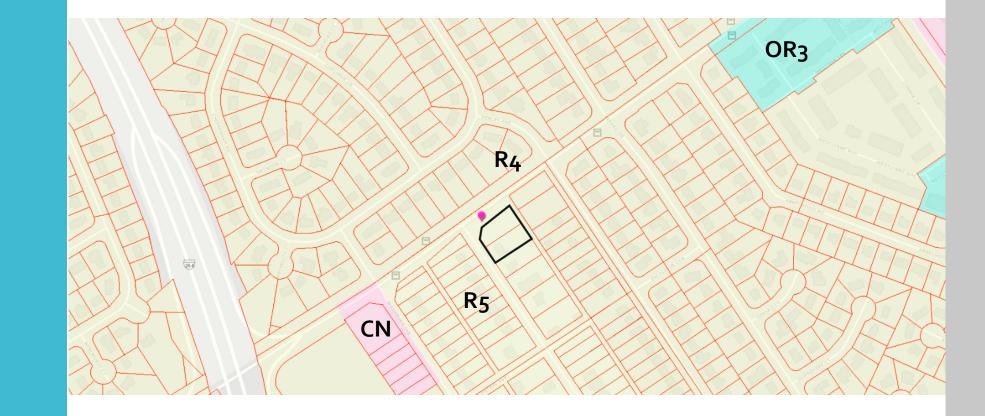
Westport Office Case #21-ZONE-0117 4700 Westport Road & 919 & 17 Fountain Ave Change in Zoning: R-5 to OR



AERIAL VICINITY MAP

ZONING MAP



Subject Property




Subject Property



View West from Subject Property



View across Westport Road



View of Subject Property from Fenley



Development Plan in Context

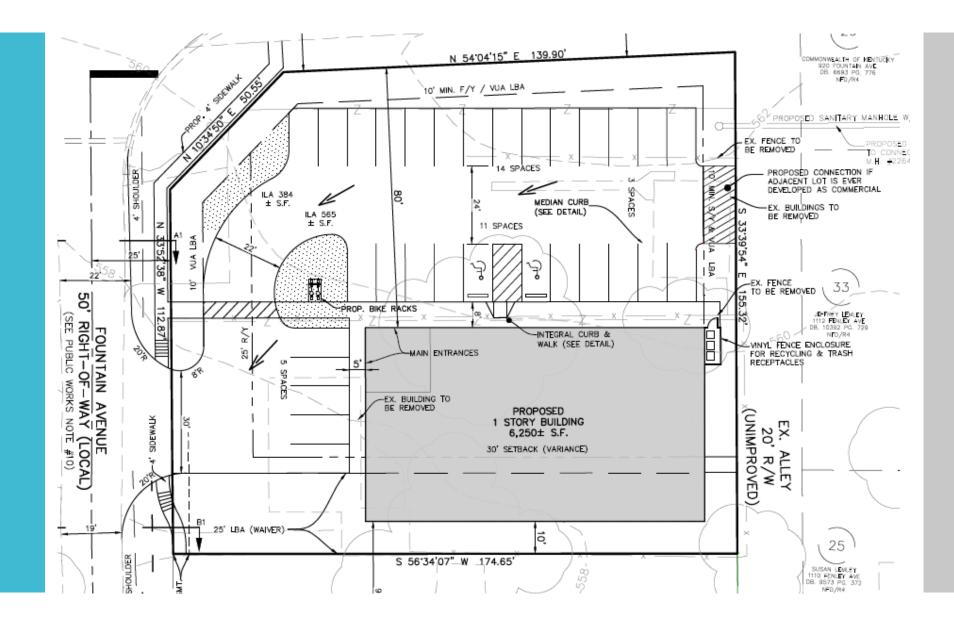


Proposed Development Plan

-Added potential connection to east

-90' between building and adjacent residence.

-Recycling and trash will be enclosed with vinyl fencing.



Site Rendering



Proposed Building Elevations



Proposed Building Elevation

