# 14ZONE1050 Old Forester





Planning/Zoning, Land Design & Development April 21, 2015

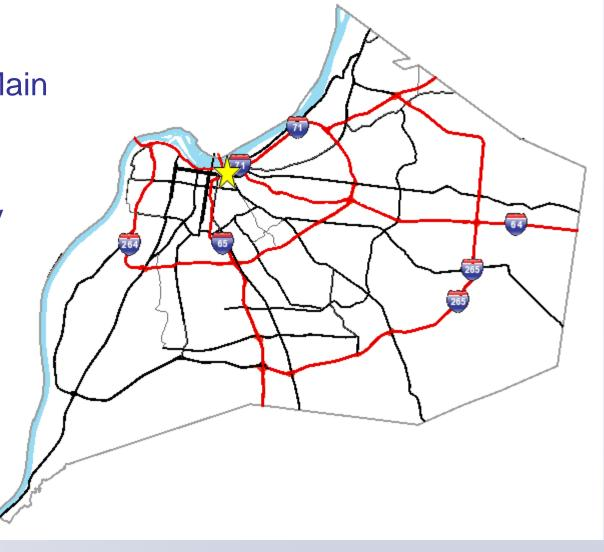
# Location

117-119 West Main

Street

Council District

4 – David Tandy





# Case Summary / Background

- Proposal for change in zoning from C-3 to EZ-1
- Proposed as a mixed use distillery
- Existing four story facades along West Main Street to be incorporated
- New construction will be incorporated into the historic and architectural fabric of the existing block face along West Main Street



# Zoning/Form Districts

#### Subject Property:

Existing: C-3/DT

Proposed: EZ-1/DT

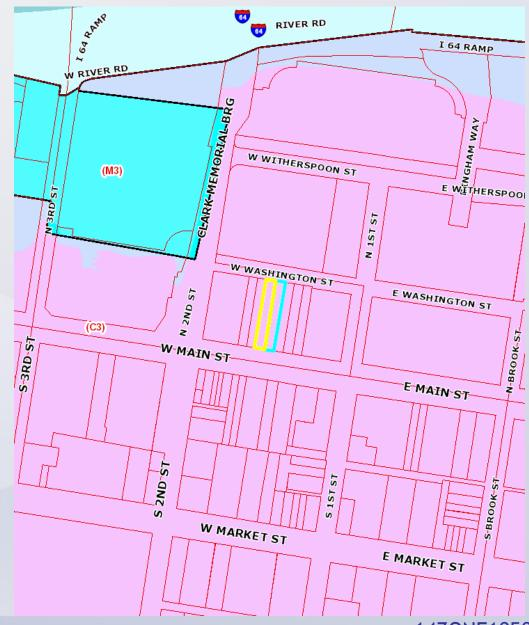
#### Adjacent Properties:

North: C-3/DT

South: C-3/DT

East: C-3/DT

West: C-3/DT





# Aerial Photo/Land Use

#### Subject Property:

Existing: Vacant

Proposed: Mixed Use

**Distillery** 

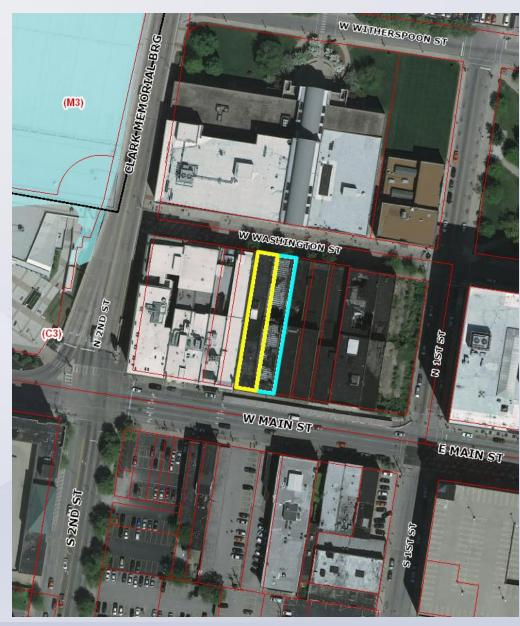
#### Adjacent Properties:

North: Office

South: Parking Lot

East: Vacant

West: Vacant/Restaurant






### Site Photos

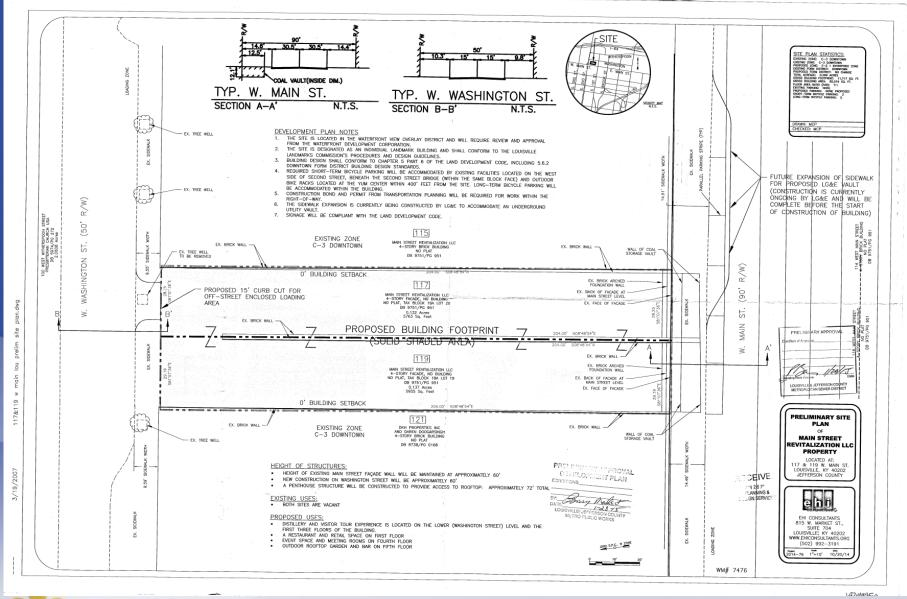


# Site Photos



# Site Photos









111 West Washington Street Louisville, Kentucky 40202



BROWN-FORMAN
---OLD--FORESTER

OLD FORESTER DISTILLERY

HISTORIC WHISKEY ROW LOUISVILLE, KENTUCKY

Irruer and Penis

02-03-15

Project Number: KY181-666

Description:

Exterior Elevations

Scale: 1/8"=1'-0"

All drawings and written material appearing herein constitutes original and unpublished work of the Architect and may not duplicated, used or disclosed without written consent of the Architect.

> A-201 Drawing Number

MAIN STREET ELEVATION
SOULE 1/8'=1'-0'





## **PC** Recommendation

- Public Hearing was held on 3/19/2015
  - No one spoke in opposition to the proposal at the public hearing.
- The Commission made sufficient findings that the proposal complies with the Comprehensive Plan-Cornerstone 2020
- The Commission unanimously recommended approval of the change in zoning from C-3 to EZ-1 to Louisville Metro Council (6 members voted)

