17822 Willow Grande

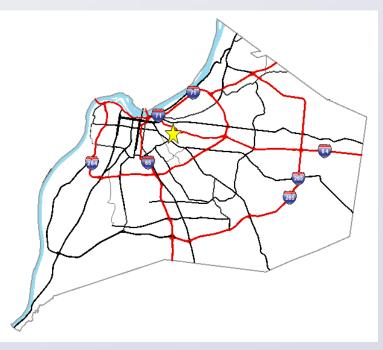
Louisville



Planning/Zoning, Land Design & Development April 28, 2015

Location

- 1418 and 1426 Willow Avenue
- Located in the Cherokee Triangle Preservation District
- Two Olmsted Parks and Parkways are nearby
- Adjacent to Bardstown Road
- Council District
 8 Tom Owen





Case Summary

- The applicant proposes the construction of a new multi-family residential structure:
 - 3 lots with a total of 0.88 acres
 - 24 proposed condo units
 - Existing 3 story apartment complex to be demolished
 - Existing single-family home to remain
 - 11 story condominium building located across Baringer Avenue
 - 4 story apartments across Willow Avenue
 - Other surrounding properties are 3 story single-family residential



Request(s)

- Detailed District Development Plan
- Variances and Waivers have been approved by the Planning Commission



Background

- Rezoning application was first filed in April 2008.
- Cherokee Triangle Architectural Review Committee approved the proposal by a vote 3-2 in February 2012.
 Decision was appealed to the Landmarks Commission.
- Landmarks Commission upheld the Committee's decision in June 2012.
- Amended rezoning was filed in July 2012.
- Planning Commission held a public hearing in April 2013 and recommended denial.



Background

- Metro Council rejected the recommendation of the Planning Commission and approved the rezoning from R-7 to R-8A in August 2013.
- Metro Council further directed the Commission to hold a public hearing on the detailed district development plan (DDDP) and forward its recommendation to Metro Council for final approval.
- The applicant submitted its DDDP and variances/waivers in August 2014.
- Public Hearing was held on 2/25/2015 and 3/19/2015.



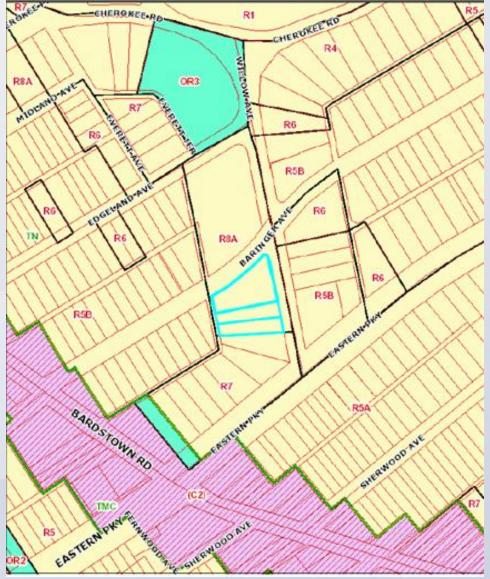
Comparison

	Current Plan	2012 Plan	Difference
Building Stories	15	17	2
Building Height	201.67'	213.5'	11.83'
Gross Square Footage	97,874 SF	114,238 SF	16,364 SF
FAR	2.55	2.98	0.43



Zoning/Form Districts

- Subject Property:
- Existing:R-8A/TN
- Proposed: R-8A/TN
- Adjacent Properties:
- North: R-8A/TN
- South: R-7/TN
- East: R-6 & R-5B/TN
- West: R-5B/TN



Aerial Photo/Land Use

Subject Property:

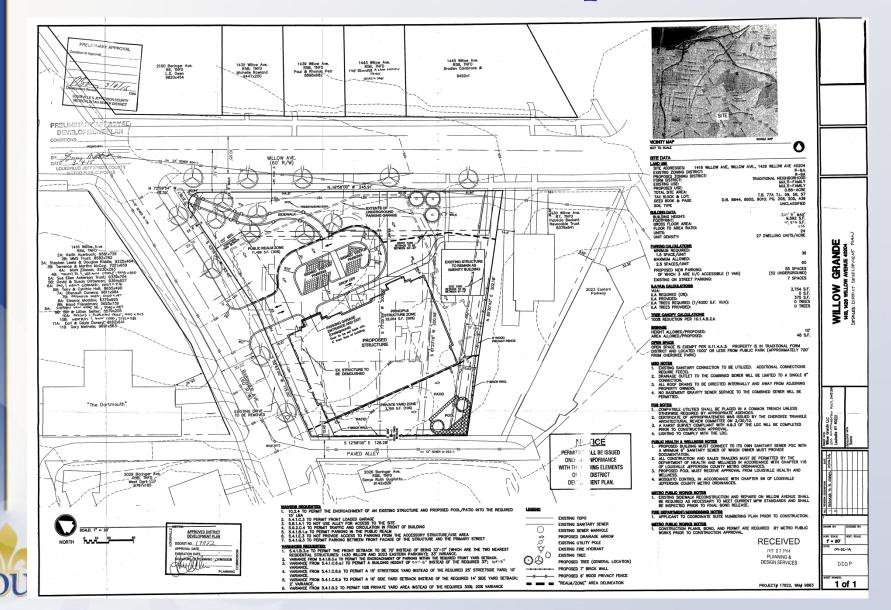
- Existing: Single and Multi-Family Residential
- Proposed: Multi-Family Residential
- Adjacent Properties:
- North: Multi-Family Residential
- South: Single Family Residential
- East: Single and Multi-Family Residential
- West: Single Family Residential



Site Photos-Subject Property




Detailed District Development Plan




Rendered Site Plan




Building Elevations





Aerial View with Proposed Building Superimposed



PC Recommendation

- Public Hearing was held on 2/25/2015 and continued to 3/19/2015
 - 12 people spoke in favor of the requests.
 - 22 people spoke in opposition to the requests.
- The Commission made sufficient findings that the proposal complies with the Comprehensive Plan-Cornerstone 2020 and the Land Development Code with the except of the variances and waivers which were approved
- The Commission recommended approval of the development plan to Louisville Metro Council by a vote of 6-1 (7 members voted)

