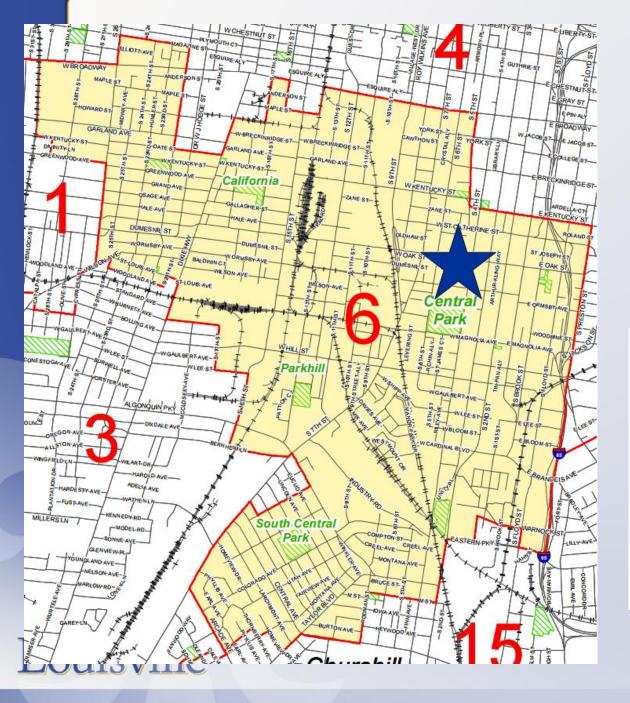
# 15STREETS1001 Unnamed Alley Closure

# Louisville

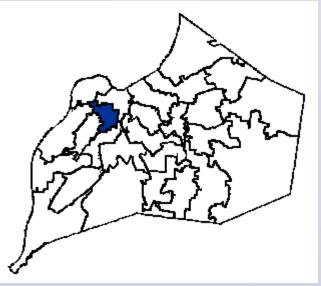


Planning/Zoning, Land Design & Development June 2, 2015



Unnamed Alley southwest of W. Oak Street and S. 4<sup>th</sup> Street Intersection

6 - David James



## Requests

 Closure of the 10-foot wide ally bounded by Garvin Place, W. Oak Street, S. 4<sup>th</sup> Street and a 20-foot wide alley.



### Case Summary / Background

5STRFFTS1001

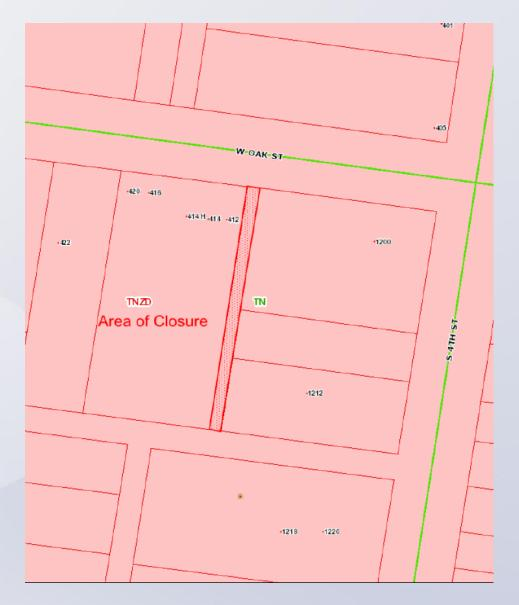
- Proposing to close the unimproved alley
- There are private improvements located within the right-of-way
- The closure area will be consolidated with parcels on the east side of the alley



#### **Zoning/Form Districts**

- Subject Property:
- Existing: TNZD/TW
- Proposed: TNZD/TW
- Adjacent Properties:
- North: TNZD/TW
- South: TNZD/TW
- East: TNZD/TW
- West: TNZD/TW

Louisville






#### Aerial Photo/Land Use

- Subject Property:
- Existing: Right-of-Way
- Proposed: Commercial
- Adjacent Properties:
- North: Street ROW
- South: Alley ROW
- East: Commercial

Louisville

• West: Commercial





Louisville

#### **PC Recommendation**

- Public Hearing was held on 5/7/2015
  - No one spoke in opposition to the request.
- The Commission made sufficient findings that the proposal complies with the Comprehensive Plan-Cornerstone 2020
- The Commission unanimously recommended approval of the alley closure to Louisville Metro Council (7 members voted)

