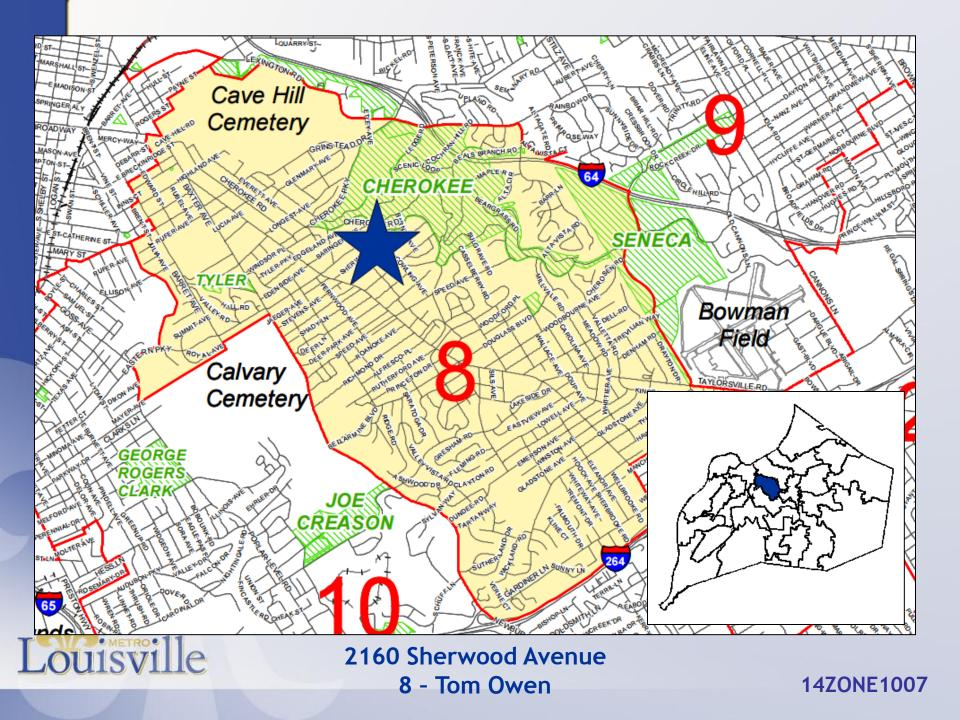
14ZONE1007 2160 Sherwood Avenue





Planning/Zoning, Land Design & Development

June 16, 2015



Request(s)

- Change in zoning from R-5A to R-6
- District Development Plan



Case Summary / Background

- 2 units
- R-5A (12.01 du/ac and FAR of 0.5)
- Proposed R-6 (17.42 du/ac and FAR of 0.75)
- Bonnycastle Neighborhood



Zoning/Form Districts

Subject Property:

Existing:R-5A/TN

Proposed: R-6/TN

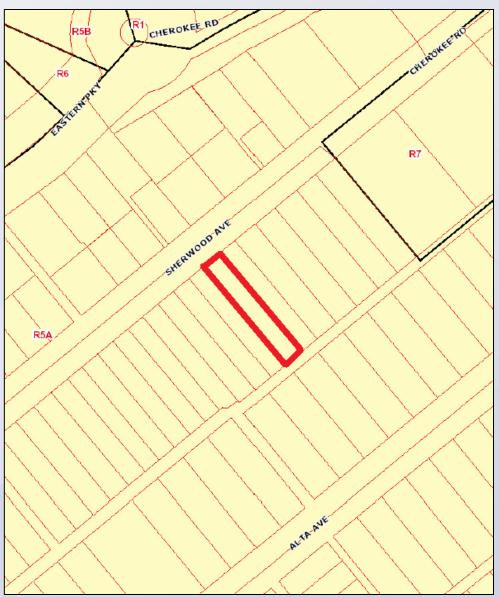
Adjacent Properties:

North: R-5A/TN

South: R-5A/TN

East: R-5A/TN

West: R-5A/TN





Aerial Photo/Land Use

Subject Property:

- Existing: Vacant
- Proposed: Two Family Residential


Adjacent Properties:

- North: Two Family Residential
- South: Single Family Residential
- East: Two Family Residential
- West: Two Family Residential





Site Photos-Subject Property







Site Photos-Surrounding Areas





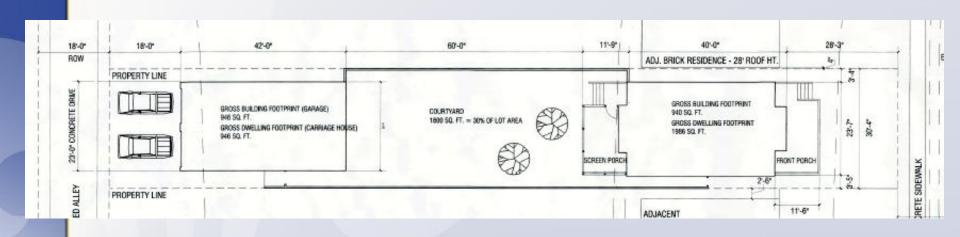




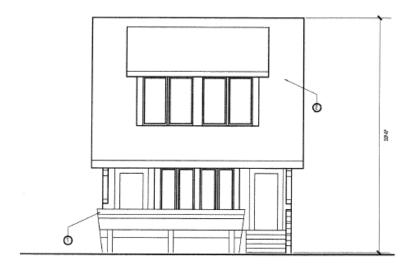
Applicant's Development Plan

Highlights:

- 2 Housing Units
- 940 Square Feet House
- 946 SF Carriage House
- 3 on site Parking spaces

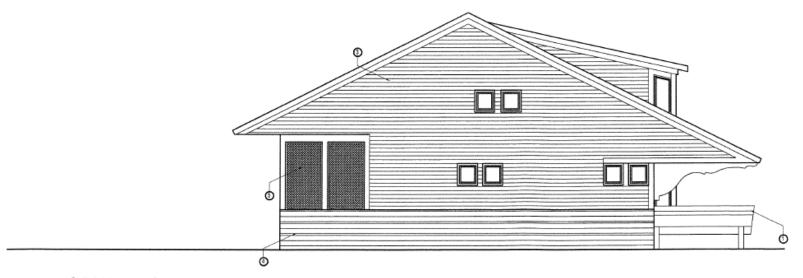






STREET ELEVATION

SCALE: 1/8" = 1'-0"



SIDE ELEVATION SCALE: 1/8" = 1'-0"



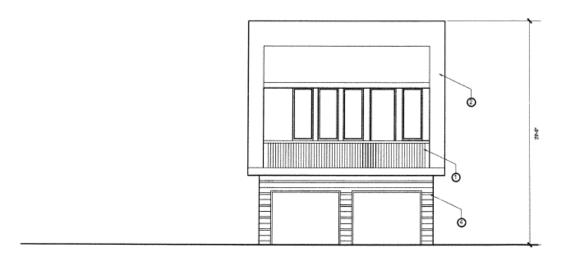
KEYED NOTES

- 1. FRONT PORCH WITH PAINTED
 HARDY BD. RAILS & TREX DECK
 2. ASPHALT SHINGLE ROOF
 3. HARDY BOARD SIDING
 4. MASONRY VENEER
 5. INSECT SCREEN

REC JAN PLA

DESIGN

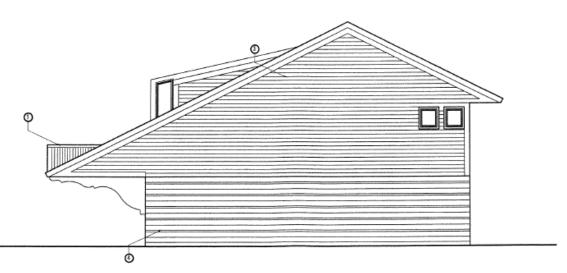
14ZONE1007



KEYED NOTES

- 1. CANTILEVERED PORCH WITH HARDY BD. RAILS & TREX DECK 2. ASPHALT. SHINGLE ROOF 3. HARDY BOARD SIDING 4. MASONRY VENEER

ALLEY ELEVATION SCALE: 1/8" = 1'-0"



SIDE ELEVATION - CARRIAGE HOUSE

SCALE: 1/8" = 1'-0"

PC Recommendation

- Public Hearing was held on 5/7/2015
 - No one spoke in opposition to the request.
- The Commission made sufficient findings that the proposal complies with the Comprehensive Plan-Cornerstone 2020
- The Commission unanimously recommended approval of the zoning change from R-5A to R-6 Louisville Metro Council (7 members voted)

