Louisville Metro Board of Zoning Adjustment July 20, 2015

DOCKET NO. 15CUP1019

Proposed Modified Conditional Use Permit and Revised Detailed District Development Plan with respect to area of previously permitted inorganic filling and organic recycling in an existing former aboveground, now below-ground quarry located at 13905, 14105 Aiken Rd. and 15402 Shelbyville Road

C/O OTTE FAMILY LIMITED PARTNERSHIP

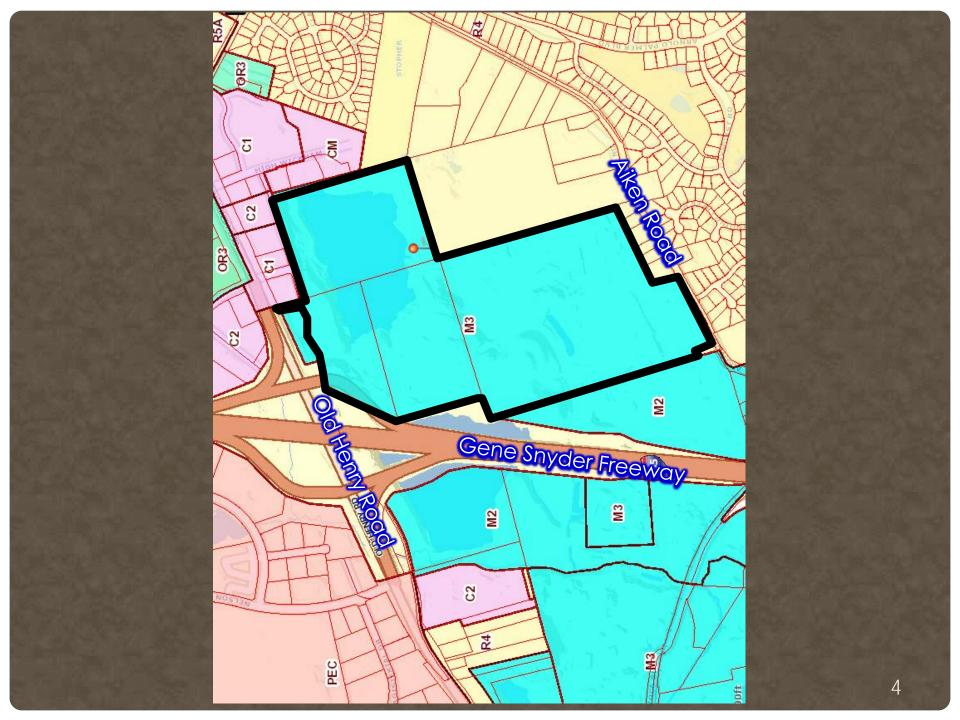
ATTORNEYS: BARDENWERPER, TALBOTT & ROBERTS, PLLC LAND PLANNERS, LANDSCAPE ARCHITECTS & ENGINEERS: LAND DESIGN & DEVELOPMENT



- 1. LOJIC Zoning Map
- 2. Aerial photographs of the site and surrounding area
- 3. Ground level photographs of the site and surrounding area
- 4. Development Plan

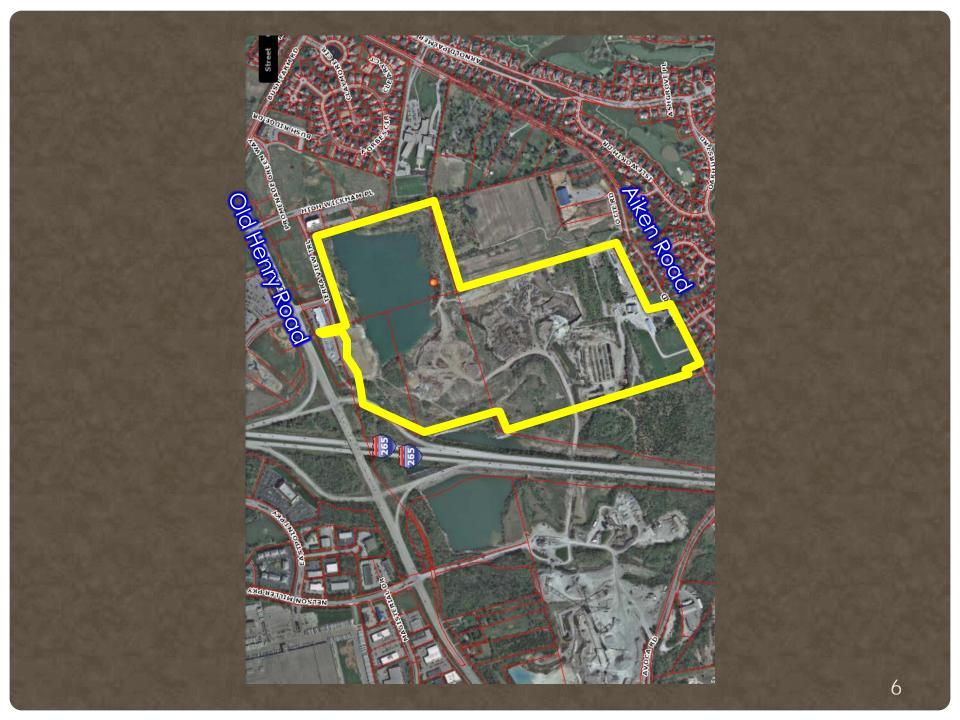


LOJIC ZONING MAP






AERIAL PHOTOGRAPH OF THE SITE AND SURROUNDING AREA






GROUND LEVEL PHOTOGRAPHS OF THE SITE AND SURROUNDING AREA



View of site along Gene Snyder off-ramp at Old Henry Road



View of site from Terra View Trail off Old Henry Road



DEVELOPMENT PLAN

