ORDINANCE NO. 179, SERIES 2015

AN ORDINANCE CLOSING PORTIONS OF WOODLAWN AVENUE, NEVADA AVENUE, PARK BOULEVARD, CRITTENDEN DRIVE, HIAWATHA AVENUE, ORANGE DRIVE AND ROSE DRIVE AND BEING IN LOUISVILLE METRO (CASE NO. 13STREETS1007).

### SPONSORED BY: COUNCILWOMAN MADONNA FLOOD

WHEREAS, the Louisville Metro Planning Commission, as set forth in its minutes and records of Case No. 13STREETS1007, has recommended to the Legislative Council of the Louisville/Jefferson County Metro Government (the "Council") that closing portions of Woodlawn Avenue, Nevada Avenue, Park Boulevard, Crittenden Drive, Hiawatha Avenue, Orange Drive and Rose Drive and being In Louisville Metro be approved since all the rights of way being closed are to be acquired by the Louisville Regional Airport Authority; and

WHEREAS, the Council concurs in and adopts the findings of the Planning Commission in Case No. 13STREETS1007 and approves and accepts the recommendations of the Planning Commission as set out in said minutes and records;

NOW THEREFORE BE IT ORDAINED BY THE LEGISLATIVE COUNCIL OF THE LOUISVILLE/JEFFERSON COUNTY METRO GOVERNMENT AS FOLLOWS:

Section I: That portions of Woodlawn Avenue, Nevada Avenue, Park Boulevard, Crittenden Drive, Hiawatha Avenue, Orange Drive and Rose Drive and being In Louisville Metro as more particularly described in the minutes and records of the Planning Commission in Case No. 13STREETS1007 and as shown on the attached plats be closed, subject to all existing easements of record and all existing utility easements or rights enjoyed by said utility companies as the result of being located in, on or over said right-of-way.

### Section II: This Ordinance shall take effect upon its passage and approval.

H. Stephen Ott

Metro Council Clerk

Greg Fischer

David W. Tandy

President of the Council

**Approved**:

Date

APPROVED AS TO FORM AND LEGALITY:

Michael J. O'Connell Jefferson County Attorney

By:

Mayor

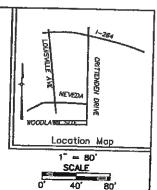
LOUISVILLE METRO COUNCIL READ AND PASSED October 22, 2015

O-310-15

APPROVED:

LOUISVILLE METRO PLANNING COMMISSION

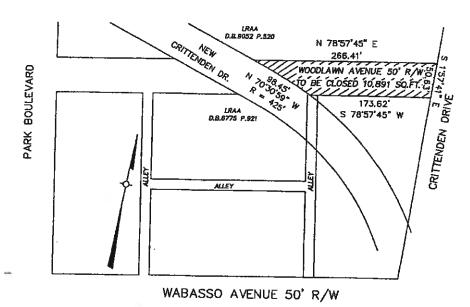
DATE 9/17/15 BY Marid & Wagen



ZONED C-1,C-2,R-6 SUBURBAN WORKPLACE FORM DISTRICT

NOTE:

1.ALL OF THE RIGHT OF WAY BEING CLOSED BE ACQUIRED BY LOUISVILLE REGIONAL AIRPORT PROPERTY AND BE USED FOR AIRPORT RELATED PURPOSES.



HDR

401 West Main Street, Suite 500 Louisville, KY 40202

PHONE (502)584-4118

FAX (502)589-3009

STREET CLOSURE PLAT OF WOODLAWN AVENUE

> Louisville Regional Airport Authority P.O. Box 9129 Louisville, KY, 40209

This property is not in a flood hazard area, This determination has been made from a personal review of flood map 21111C0074E dated, 12-05-05.

#13Streets1007

Date: 11-25-2013 COND035357-WOODLAWN

5/

APPROVED: LOUISVILLE METRO PLANNING COMMISSION ocation Map 1" - 120 DATE 9/17/15 BY David Wapsel ZONED C-1,C-2,R-6 SUBURBAN WORKPLACE FORM DISTRICT NOTE:

1.ALL OF THE RIGHT OF WAY BEING CLOSED BE ACQUIRED BY LOUISVILLE REGIONAL AIRPORT PROPERTY AND BE USED FOR AIRPORT RELATED PURPOSES. BOULEVARD LRAA D.B.6031 P.1 78'57'45" LRAA D.B.9052 P.520 AVENDE TO BE 3526 SO FT. NEW 401 West Main Street, Suite 500 Louisville, KY 40202 PHONE (502)584-4118 FAX (508)559-3009 #13Streets1007 STREET CLOSURE PLAT OF NEVADA AVENUE Louisville Regional Airport Authority This property is not in a flood hazard area. This determination has been made from a personal review of flood map 21111C0074E P.O. Box 9129 Louisville, KY, 40209 doted, 12-05-08. Date: 10-07-13 CON0035357-NEVADA 1

## APPROVED:

LOUISVILLE METRO PLANNING COMMISSION

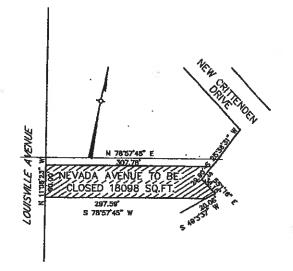
DATE 9/17/15 BY Navid B. Wagul



1" = 120' SCALE 0' 60' 120'

ZONED C-1,C-2,R-6 SUBURBAN WORKPLACE FORM DISTRICT

1.ALL OF THE RIGHT OF WAY BEING CLOSED BE ACQUIRED BY LOUISVILLE REGIONAL AIRPORT PROPERTY AND BE USED FOR AIRPORT RELATED PURPOSES.



#13Streets1007



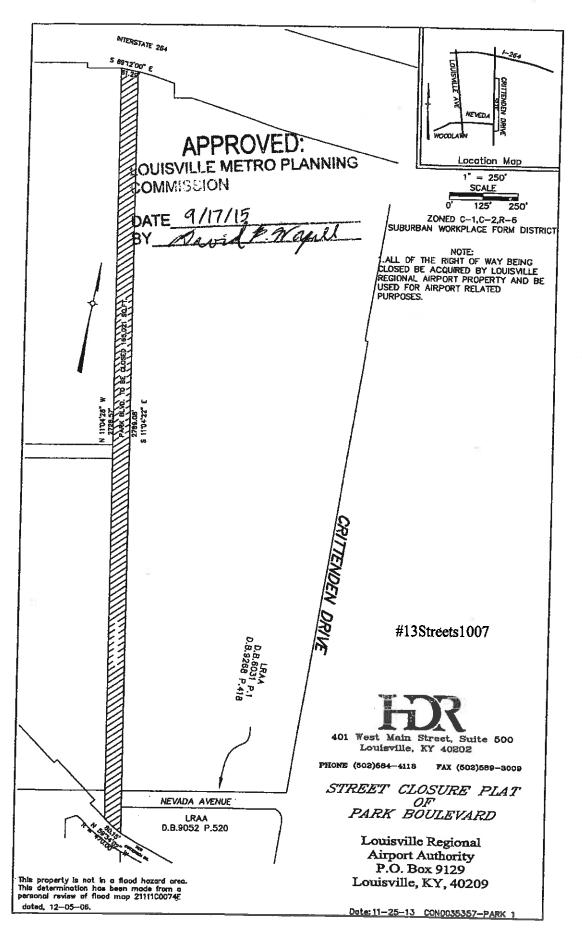
401 West Main Street, Suite 500 Louisville, KY 40202

STREET CLOSURE PLAT OF NEVADA AVENUE

Louisville Regional
Airport Authority
P.O. Box 9129
Louisville, KY, 40209

Bote: 10-07-13 CON0035357-NEVADA 2

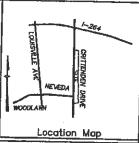
This property is not in a flood hazard area.
This determination has been made from a personal review of flood map 21111C0074E dated, 12~05~06,



# APPROVED:

LOUISVILLE METRO PLANNING COMMISSION

DATE 9/17/15 BY Parish Wagel

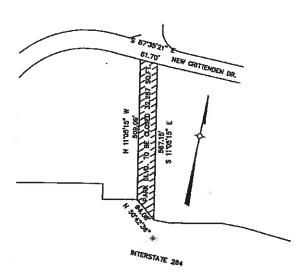


1" = 250' SCALE 0' 125' 250'

ZONED C-1,C-2,R-6 SUBURBAN WORKPLACE FORM DISTRICT

NOTE:

1.ALL OF THE RIGHT OF WAY BEING CLOSED BE ACQUIRED BY LOUISVILLE REGIONAL AIRPORT PROPERTY AND BE USED FOR AIRPORT RELATED PURPOSES.



PORTION NORTH OF INTERSTATE

#13Streets1007

HDR

401 West Main Street, Suite 500 Louisville, KY 40202

PHONE (602)584-4118

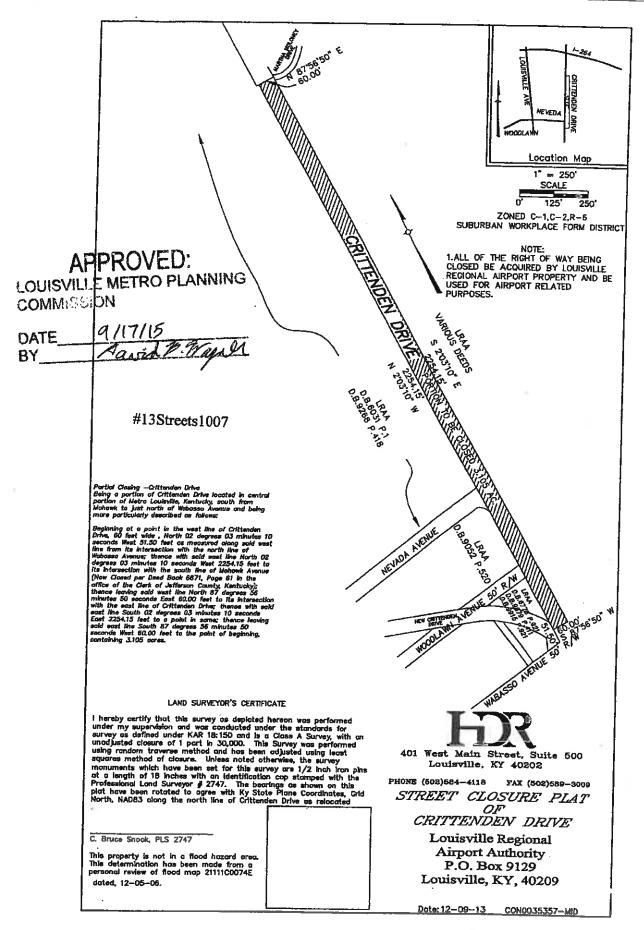
FAX (502)589-3009


STREET CLOSURE PLAT OF PARK BOULEVARD

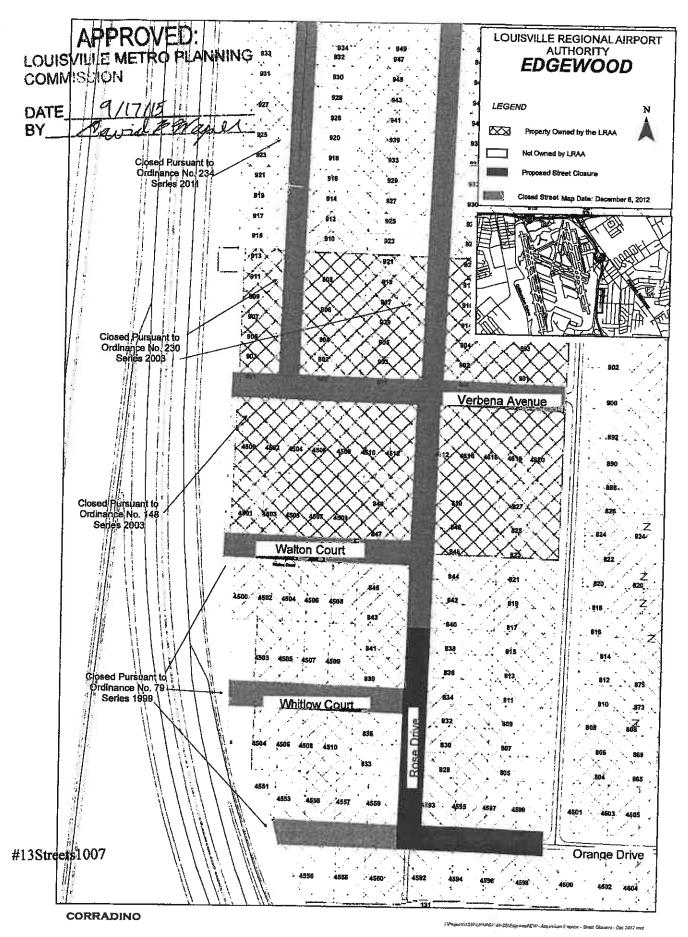
> Louisville Regional Airport Authority P.O. Box 9129 Louisville, KY, 40209

Date: 10-31-13 CON0036357-PARK 2

This property is not in a flood hazard area. This determination has been made from a personal review of flood map 2111100074E dated, 12-05-06.







### EXHIBIT A (Revised)

- 1. Woodlawn Avenue from the west right of way line of Crittenden Drive westerly to the east right of way line of the new Crittenden Drive.
- 2. Nevada Avenue from the west right of way line of Crittenden Drive westerly to the east right of way line of Park Boulevard; then from the west right of way line of Park Boulevard to the east right of way line of the new Crittenden Drive.
- 3. Nevada Avenue from the west right of way line of the new Crittenden Drive westerly to the east right of way line of Louisville Avenue.
- 4. Park Boulevard from the north right of way line of the new Crittenden Drive northerly to the south right of way line of Interstate 264.
- 5. Park Boulevard from the north right of way line of Interstate 264 northerly to the south right of way line of new Crittenden Drive.
- 6. Crittenden Drive from the north right of way line of the new Crittenden Drive northerly to the south right of way line of Martha Maloney Drive, as more particularly described on the street closure plat showing such closure.
- 7. Hiawatha Avenue from the west right of way line of Park Boulevard westerly to the east right of way line of the new Crittenden Drive.

APPROVED:
LOUISVILLE METRO PLANNING
COMMISSION

DATE 9/17/15 BY Favil Nagary

#### **EXHIBIT A**

### Edgewood Area:

Orange Drive from the western right of way line of Rose Drive easterly to the western right of way line of Lotus Avenue.

Rose Drive from the southern lot line of 843 Rose drive southerly to its terminus.

APPROVED: LOUISVILLE METRO PLANNING

COMMISSION

DATE 9/17/15

LO010:00LO7:908663:1:LOUISVILLE