

Brian Mabry, Planning Coordinator 444 S. 5th St., Ste. 300, 40202

brian.mabry@louisvilleky.gov

(502) 574-5256

July 8, 2015

# **TNZD Community Meeting Comments**

1. What changes, if any, would you recommend to the types of uses that are permi	tted in the TNZD?
I would like to exert a medica.	l
Aractice at 1143 S. 15th Store	iet.
This will provide Drumary Cano	and
alternativo medical services un	<u>ce</u>
acupuncture	
2. What changes, if any, would you recommend to the sign regulations in the TNZD?	
I believe stand alone, subso	agard
be allowed	1000
- Marsuir Nan des com la de	(and d
evandobs they ather to conta	
Standarda	
3. What changes, if any, would you recommend to the boundaries of the Neighborhood Cer	
in the TNZD? (See other side)	nter
I would the to on the menthody	W) C
Conter to wonded and I had	Stant
THE PROPERTY.	<u>Mar</u>
4. Do you have any additional comments? (Please attach additional sheets if necessary.)	<i>C</i>
The Old Lowsville District (	feet
For more information, or to submit your	
comments electronically, please contact:  Name (Optional):	H NAIR



### August 11, 2015

### **TNZD Neighborhood Meeting Comments**

1. What changes, if any, would you recommen	d to the <b>types of uses</b> that are permitted in the TNZD
Jan in largor of	allowing medual
Office in the	Neighborthol General
The district porel	y Meldo doctors
office	
2. What changes, if any, would you recommend to	the sign regulations in the TNZD?
The margosals,	made at This
meeting Deens	Very Rasanable.
0	
	<del></del>
3. What changes, if any, would you recommend to in the TNZD2 (See other side)	the boundaries of the Neighborhood Center
	a regritime of
· V	
4. Do you have any additional comments? (Please	attach additional sheets if necessary.)
IND must made	Mongo and the in
	The contract of the contract o
an expearant	manner!
For more information, or to submit your	D NAIO
comments electronically, please contact: Brian Mabry, Planning Coordinator	Name (Optional):
444 S. 5th St., Ste. 300, 40202	Address (Optional):
(502) 574-5256	
brian.mabry@louisvilleky.gov	14

### Mabry, Brian K.

From: Alexander Parets <alex@paretsinvest.com>

**Sent:** Monday, July 13, 2015 11:12 AM

To: Mabry, Brian K.
Cc: Dustin Hensley
Subject: Re: 426 W Oak St

Hi Brian,

Please consider this my request to have 426 W. Oak as neighborhood center or center transition. I cced my business partner Dustin who has an equal stake in the project.

Thanks, Alex

Sent from my iPhone

On Jul 13, 2015, at 10:22 AM, Mabry, Brian K. < <a href="mailto:Brian.Mabry@louisvilleky.gov">Brian Mabry@louisvilleky.gov</a></a>

Hello Alex – We talked some at the TNZD Community Meeting Wednesday night. You expressed interest in 426 W Oak being part of the Neighborhood Center. Your verbal request would benefit if you could provide it to me in writing. An email is fine. It will be made part of the public record. I think you should also request consideration for Neighborhood Center Transition as well, since that is not quite as drastic of a leap but would open up your property to additional uses as well. Thanks and let me know if you have any questions.

Brian Mabry, AICP Planning Coordinator

Develop Louisville Division of Planning & Design Services 444 S. 5th St., Suite 300 Louisville, KY 40202 Phone: (502) 574-5256

http://www.louisvilleky.gov/PlanningDesign/

### TNZD - Public Meeting

My name is Andrew Owen. I live on Belgravia Court. I have been in commercial real estate development, investment, brokerage, and management for almost 20 years. I am currently the chair of the Oak Street Redevelopment Task force. I have been an active member of the OLNC's business task force group. And I am a member of the newly formed Old Louisville Business Association.

As a member of both the Oak Street task force and the business task force for the better part of the past three years, I have been part of a team that has taken a close look at our neighborhood (particularly the retail and commercial services aspect of the neighborhood) from a number of different angles. We have identified strengths and weaknesses. We have analyzed opportunities and challenges. And through it all we have tried to help map a path forward that would encourage more retail and commercial service establishments to open shop in the neighborhood.

During that process, we spoke to dozens and dozens of real estate professionals, commercial property owners, business owners, developers, and neighbors. And while we learned many things through those conversations, one of the primary concerns that was expressed, almost across the board, was a sincere confusion about the TNZD. Nobody seemed to understand what the TNZD is, what the TNZD allowed and didn't allow, what the TNZD was designed to do, or what the TNZD had or had not accomplished. What most everyone we spoke to agreed on, however, was that this general confusion has created a barrier to entry for business owners, developers, and property owners which, in turn, has hindered commercial growth in the neighborhood.

From the beginning we tried to make it very clear that changes to the TNZD were not a silver bullet solution to our neighborhood's lack of commercial options, but were instead just one part of a multi-faceted approach that, at the end of the day, would position the neighborhood to attract more commercial establishments.

Among our Old Louisville neighbors, we certainly understand that people on both sides have very strong opinions about the viability and efficacy of the TNZD. And while we have heard plenty of the "sky is falling" rhetoric that has been used when referring to this proposal we personally believe the changes will simply remove some unnecessary barriers to entry for local businesses and developers and put us on par with all of the other neighborhoods in Metro Louisville.

We also believe the difference of opinion on this issue is rooted primarily in the fear of change and the fear of the unknown in one camp vs. the embrace of change and opportunity in the other. We also believe that the vote that was taken on this subject among the member associations at the OLNC shows that the vast majority of our neighbors have decided to embraced a change that will hopefully lead to the increase of the high-quality commercial establishments that our neighborhood so clearly needs.

7/8/2015

# omments Inside

Case #s 15AREA1001 / 15AMEND1001 TNZD Map and Text Amendment



Old Louisville/Limerick Neighborhood Meeting Brian Mabry, AICP, Planning Coordinator August 11, 2015

Agenda
--------

- Introductions
- Recap of Previous Meeting
- Public Input Highlights
- Organizational Recommendations
- Preliminary Use Recommendations / Q&A
- Preliminary Sign Recommendations / Q&A
- Preliminary Map Recommendations / Q&A
- Next Steps
- Comments / Questions

**Recap of Previous Meeting** 

# Old Louisville / Limerick TNZD • Zoning District • Designed to recognize 6 pro-



- Designed to recognize & protect character of Old Louisville & Limerick
- Predominance of residential uses & open space
- Connected street & alley pattern
- Buildings close to or at the sidewalk
- Well-defined center or transition area that contains a mixture of uses
- Not proposing to change borders

## Resolution 040-2015

- Approved by Metro Council April 2015
- Directs Staff to examine the TNZD's
  - Uses
  - Signs
  - Neighborhood Center boundary

Autouries to disputence date
A STATE OF THE PARTY OF THE PAR

PROJECT, the Main Count when is again the degang property of the Def Learning Imprishment Straight the standardies of that you supplies you provide abouting state over the standard of the Tradition's Supplies you.

Personal processors and control of the control of t

### **TNZD** Uses

- Permitted
- Permitted Where Mapped
- Conditional Use Permit
- Permitted With Standards
- Prohibited
- Resolution: Allow additional nonresidential uses?




2			
n			
.,			

## **TNZD Signs**

- Resolution: Clear Up Conflicts/Confusion
  - Standards in TNZD LDC Section Freestanding signs
     prohibited except for B&Bs and real estate signs
  - Standards in Sign LDC Section Commercial uses
     within TNZD may include freestanding business signs in accordance with the restrictions of the Traditional Neighborhood Form District, subject to TNZD standards
- Allow Additional Sign Types Within Limits?
- Allow Larger Signs?

# Neighborhood Center

Resolution: Expand Along Oak St.?



**Public Input Highlights** 

### **Public Input Highlights**

- Previous Community Meeting
  - Multiple perspectives for and against expansion of uses
  - · Little input on sign standards
  - Generally neutral to negative on expanding Neighborhood Center
- Comment Sheets
  - Expand Neighborhood Center to Brook St. and farther north
  - Eliminate TNZD & replace with C-1, C-2 and R5-A
  - Remove TNZD sign regs and rely on base sign regs
  - Allow monument signs
  - Find funding to rehab existing buildings rather than change the map or change permitted uses

## Public Input Highlights

- Neighborhood Association / Individual Input
  - Expand Neighborhood Center and/or Neighborhood Center -Transition boundaries
  - Significantly expand on permitted uses to mimic, with a few exceptions, C-1 and C-2
  - · Carry over Sign Design Guidelines into LDC
  - Allow / prohibit drive-throughs
  - Don't let B&Bs become party venues
- City Visions Report
  - Fill in vacant corner lots
  - Strengthen the Oak St. corridor
  - Retain the TNZD zoning but with a broader list of uses as contained in the C2 zoning district

**Organizational Recommendations** 

,		
	\$	
	 M.,	

# Organizational

- Consolidate LDC Appendix 2B, the TNZD Use Table and, to a lesser extent, the Signs section of the General Design Guidelines into Section 2.7.4 of the LDC
  - Less duplication
  - Less chance for error when amended later
- Reference Landmark Commission's General Design Guidelines

Preliminary Use Recommendations

# Allow Live/Work Units as CUP

- · Currently not allowed
- Proposed for all neighborhood types
- For individual or group of individuals who will reside and work in the space
- Arts and crafts studios, professional services, one-on-one instructors, computer software and multimedia professionals
- Existing standards in LDC



CUP - good	



# Allow Offices as CUP in Neighborhood General

- Currently not allowed
- Proposal is based on existing doctors office CUP outside of TNZD
- · Professional, medical or business office
- Max floor area is 800 sq ft
- Parking to the rear not between a street and the building
- Shrub screen with minimum height of 5 feet or a wall constructed of brick, stone or wood
- 1 non-illuminated attached sign with max size of four

notly Good	
wall-no	
parking -?	· · · · · · · · · · · · · · · · · · ·

## Allow Offices as CUP in Neighborhood General



 	<del>*************************************</del>	

# Expand Set of Permitted Uses for Corner Commercial craft store

- Art supply & craft store
- · Bank, credit union, S&L
- Bicycle sales and repair
- Computer & mobile device sales/svc
- Dance instruction
- Department store
- Deli
- Drug store (may have alcohol sales)
- Engraving service
- Florist
- Grocery store (may have alcohol sales)

138			A 1	٦ (١
			4	
	A Contract			180
		*		
- Eur	n bus attended	- 1000	ecte:	
	A STATE OF THE PARTY OF THE PAR			
	<b>SET</b>			
		0.000		
4	N Sec. 3	Marin 2002 - 400		A STATE OF THE PARTY OF THE PAR
-				000
SECTION BE				
	السال	100		
15	7	A COUNTY OF THE PARTY OF	₹ .	
Shark the Salah Co.	Carlo Conserved Control	water transferred to	70088888	PR (63-35)

Bowling a	alley -	no-/	DRYK
Tanning			

# **Expand Set of Permitted Uses for Corner Commercial**

- Micro-brewery, -winery, -distillery (where production activities occur indoors in a space 5,000 square feet or less)
- Music & vocal instruction
- Pet grooming and training, indoor
- Picture framing
- Rental business for items whose sale is a permitted use
- Shoes sales & repair
- Tanning salon
- Watch or clock sales & repair



### Expand Set of Permitted Uses for NT - Center & Neighborhood Center

#### <u>Neighborhood Transition - Neighborhood Center</u> <u>Center</u>

- Day care center, day nursery, nursery school and kindergarten
- Micro-brewery, microwinery and microdistillery (where production activities occur indoors in a space Pet grooming, training, indoor 5,000 square feet or less) Rental business

- Alcohol, on- and off-premise consumption, but not tavern or package store
- Billiard parlor
- Bowling alley
- Catering
- Day care, etc.
- Hotels (w/ancillary services)
- Micro-brewery, -winery, -distill

- **Neighborhood Center**
- Tanning salon Tattoo parlor

# Allow B&Bs as Permitted Uses With Special Standards in NT - Center

- Currently requires a CUP
- Allow as permitted use subject to standards (existing requirements)
  - Max 9 guest rooms with two adults per room
  - Length of stay no more than 14 consecutive days
  - Current guest register
  - May provide food service or space for indoor meetings
  - Temporary activities permit required for outdoor activities and/or events attended by nonovernight guests

***				
				,,,
		····		 
		· · · · · · · · · · · · · · · · · · ·		 
		****	· · · · · · · · · · · · · · · · · · ·	 
*38	•			
	,			 
	***************************************			 

Allow Taverns	and	Pac	kage	Stores
as CUPs	in N	Т –	Cente	-r

- These uses may have significant impacts on nearby residential uses, therefore a Conditional Use Permit review should include at a minimum:
  - an analysis of nearby residential uses and potential impacts;
  - screening and buffering needed to protect adjacent residential uses; and
  - limited hours of operation.
- Same general CUP standards as for Outdoor Entertainment Activity

Preliminary Use Recommendations Q&A

**Preliminary Sign Recommendations** 

Restrict type as well

as size

no neon except on

Dak St. corridor

No electronic signs or

internally lighted signs

# Incorporate Director's Interp Allowing Neon Window Signs

- Proposal applies to nonres. and mixed use buildings
- One internally illuminated window sign per entrance
- May include neon, maximum of 5 sq. ft.
- Illuminated and nonilluminated together shall not exceed 25 percent of total window area




# Increase Max. Area for Attached Signs

- Current maximum area for an attached sign is 6 sq ft and is limited to B&Bs and offices
- Proposal is for nonresidential, mixed use and corner commercial buildings to be allowed one lighted or non-lighted attached, awning, canopy, or projecting sign on front of building
- Proposed maximum 12 sq ft

# Allow Monument Signs and Expand Where Permitted

- Currently Freestanding signs only allowed with B&Bs and limited to 6 square feet
- Proposal is to allow nonresidential and mixed use buildings that are not corner commercial a 20 sq ft monument sign
- In place of attached, awning, projecting or canopy
- Max overall height of 4'
- Property must have minimum front yard of 15'from ROW line to front of building
- Sign has 15' minimum side setback


mo neon	
***************************************	






# Allow an Enlarged Attached Sign on One Side Façade

- Currently one attached sign allowed
- Proposed to allow additional sign on side façade a maximum of 24 sq ft
- Not allowed on Corner Commercial



Remove Freestanding Sign and Marquee Sign Conflicts  Remove conflict so that freestanding signs are clearly allowed and marquee signs are clearly not allowed	
Preliminary Sign Recommendations Q&A	
Preliminary Map Recommendations	



·,	 
_	

Preliminary Map Recommendations Q&A

## Recommendations Recap

- Incorporate LDC Appendix 2B, TNZD use table, and part of Signs section of General Design Guidelines in Sec. 2.7.4. of LDC
- 2. Reference General Design Guidelines
- 3. Allow live/work units as conditional use in all neighborhood types
- 4. Allow offices as conditional use in Neighborhood
- 5. Expand set of permitted uses for Corner Commercial


## Recommendations Recap

- 6. Expand set of permitted uses for Neighborhood Center and Neighborhood Transition - Center
- 7. Allow B&Bs as a permitted use with standards in Neighborhood Transition Center
- 8. Allow taverns and package stores as conditional uses in Neighborhood Center Transition.
- Incorporate a Director's interpretation to allow neon window signs on a commercial building.

### **Recommendations Recap**

- 10. Increase maximum permitted area of front attached signs from 6 SF to 12 SF
- 11. Allow free standing signs more widely in the form of monument signs
- Allow a 24 sq ft attached sign on one side façade of a nonresidential or mixed use building that is not corner commercial
- 13. Remove marquee and free standing sign conflicts

# **Next Steps**

- Joint Land Development and Transportation Committee / Planning Commission Hearing TBA
- Metro Council Committee hearing TBA
- Metro Council hearing TBA
- Continually taking public comments
- brian.mabry@louisvilleky.gov (502) 574-5256

_
_
_
_
_
_
_
_
_
_

Louisville Metro Planning & Design Services
444 S. 5th St, 3rd Floor Louisville, KY 40202 502-574-6230
E-customer     service feature     allows the user     to view case     information by
council district, neighborhood, address or case number

### Case Information E-Customer Service

	2000	MATERIAL PROPERTY.	and the same	100	2 E.H.	
Horse	Development		Revise Reports	Amperica		nicular Report
- 14			No. of the second	1000		
<b>Turning Project D</b>	etailReports					
This report above to resplict the block of \$4			SPERMINE HOUSE	the first of the	Des Service	with the
-		the same	y sageta	2		main from a
mate man		- 44	n true - Nago Bridge			
Amer Charles		500/43		EN / P *		
	-					
5 A 40		£ 170	4			
****			and the state of		A STATE OF THE REAL PROPERTY.	
	ancount state	- Section Section 1	The state of the s			and the same
in Specia	But I'm	Reheren		Section 1		46.5
Contract Contract	4.00		400	44 .44	10,000	in jerger ar
100		475.4	2011	27 204 9 6	137 3	
C - 140	Physic	No. 1	- 12		204 3	-
		S +				- 1000 000
10.00	200		700	4.2. 11.5	34. Care	
7.5	::::			5.22.70	Service A	
2			(m)			a 49.00 M
- 10 mm 91			14.0	2017	2.44	
	0.00		Transfer or			
			M++		1011 %	
the comp	0.4		The formula of the	a marine	4 5 K	يبخدنوا ه
0.00	when it	No. Co.		Sec. 44.	-655	
1.1914	had your	100 1004	,©'		0.01	2.2
				0 page		
With the second	Laurence Co.	for the state of		Charles and C	Section 4	an Janes an
	200	20	-			
	9 11 34	to ittellar	1.90	V +3-21	magnific	

Louisville Metro Planning & Design	1	teranse.		keeling meeting property	574		~03g
Services	dinia.	Name of Street	Care Street	H HOSOSICA (nd		details - E	
DCI AICC2	3		-				· Par San ·
444 S. 5th St, 3rd Floor Louisville, KY 40202	4			والكيشد	James & H	Matro Gove	general var
502-574-6230	-	- 1,					es arms gare
302-374-0230							
www.louisvilleky.gov			. 44	· fermy consens	•		
	1504.3						
<ul> <li>View</li> </ul>	2004	1000		Managa karan Malaya Tankana	Acces, 1800	iganis university	- Contract Contract
upcoming	Service:	N NOT-4	2 100	et et et et	Total Basis		
meeting	denna.	4.4	T .6M	W. a. a		* sted	
	Change	10 F200-0	t	-	have been	and Tree	
agendas	Then you	1.59.1	2 mm	from seture	Walter 1	Same Taux	
<ul> <li>Agendas</li> </ul>	Sale-ager Seven	M 900-4	2 194	to an exercise	-	term 1 state	
include links	Named to	1- <0.0	=	1-1-4-4-4-	****	-	
to view staff	TRACES.	W775-	7 mm	The and September 1	Services 1	Same or	
	1 December		2		Serialis 1	State Table	
reports and	Same	-	g .e-	and not recompany	Making Associa	-	
other case	(Acres	April made	T 144	tra mayora.	Managara 1	-	
materials	No.	310000	Timb	0-24 m/24	Garage Marry 1	-	
materials	200		8 144	* 04 84.	****	-	Salvanian P.
	2000	Searchire	T	Bades (Alexandra Carina	Marrian.		

Comments / Questions



brian.mabry@louisvilleky.gov

July 8, 2015

### **TNZD Community Meeting Comments**

1.	. What changes, if any, would you recommend to the <b>types of uses</b> that are permitted in the	TNZD?
	1 Elininate TNZD Enkley	
	2. Cleate a business consider of cz	
	3 Cleate a surrounding area efc1	
	4. Mala The Residential area RS-A.	
2.	What changes, if any, would you recommend to the sign regulations in the TNZD?	
	Make Them match whatever is permitted	
	IN CZ CI.	
3.	What changes, if any, would you recommend to the boundaries of the Neighborhood Center	
	in the TNZD? (See other side)	
	Neighborhood Center should include areas	
	north of 4th & Oak and Oak from 6th	
	to Florid.	
4.	Do you have any additional comments? (Please attach additional sheets if necessary.)	
	Make Old Low The same zoning as The rest	
	of Metro This Specialness is killing us.	
For mo	ore information, or to submit your	
comme	nents electronically, please contact: Name (Optional):	
	Mabry, Planning Coordinator . 5th St., Ste. 300, 40202 Address (Optional):	
	574-5256	



# B. C. plumbing company

Licensed Master Plumber

1215 South 7th Street Louisville, KY 40203 Phone: (502) 634-9725

Fax: (502) 635-7473 www.bcplumbing.net

Email: bcplumbing@bcplumbing.net

January 18, 2016

**Brian Mabry** 

In our meeting on Wednesday the 13<sup>th</sup> I noticed the boundaries of TNZD Transitional Edge fell short of the alley parallel to Ormsby joining seventh just north of Ormsby. I was surprised as I believed the southern boundaries of TNZD Transitional Edge to be this alley. Please consider re-mapping Edge to make its southern boundaries this alley. This small parcel of land has no residential houses and would be by better served in Edge as opposed to Neighbor General.

Thank you for your consideration

Bruce Cohen













# B. C. plumbing company

Licensed Master Plumber

1215 South 7th Street Louisville, KY 40203 Phone: (502) 634-9725 Fax: (502) 635-7473

www.bcplumbing.net Email: bcplumbing@bcplumbing.net

January 8, 2016

**Brian Mabry** 

Concerning the upcoming and ongoing discussion on zoning in TNZD "Neighborhood center" and "Neighborhood center transition". I live and work in Old Louisville, and support the expansion and redefining of uses to parallel existing C-2 zoning.

However "TNZD Transition Edge on the east side of Seventh Street, North and South of Oak Street no mention?? When the TNZD was exacted this One block section of Seventh Street, all commercial was zoned C-2. By moving the boundaries of TNZD from the alley between Sixth and Seventh Streets to the center of Seventh Street, the zoning was change to TNZD Transitional Edge. TNZD Transition Edge was formed through negotiations to prevent a law suit.

Yet no mention of Transitional Edge in any correspondence, I would like TNZD Transition Edge included in any zoning discussion.

I am on the Old Louisville Neighborhood council, president of the Old Louisville Edge Neighborhood Association. I was present and voted at our meeting concerning the effort to make Louisville more business friendly. I have firsthand knowledge of all that has transpired.

I support the proposal to expand TNZD Neighborhood Center and Neighborhood Center Transition, and redefining uses to parallel C-2 zoning. Also TNZD Transition Edge to return to its Pre TNZD zoning of C-2, or redefine uses to parallel C-2

Thank you for consideration

Bruce Cohen

President of BC Plumbing Co.











Charles Cash Every form Dist -> Zong Dist TNDD first me Encourage stop model for 2.D. s + F.D.s - Boulanie - Lots of upo from Planning staff Cisa Hite Conspicuolog abservasse - Check carling Things to avoid, drive thru Task force looked @a lot & CN + pilled thing out of that Not a vast on juich fix. Not Ivery other Thus Might for a year. 100 Dixie Highway Master flow shited C-2 list auto orientes wo grattes what Stope last Make sense & Jala C2 and removed

are make Usable for walling

Gross W.R. melyh,

Druss V. month Wym Dixie-Family Poller? Jocan Corner commercial - No Honts or 4th St. - 4th to bourne (eare alone)

### Mabry, Brian K.

From: Rollins/White <hdrctw34@bellsouth.net>

**Sent:** Thursday, July 09, 2015 3:12 PM

**To:** Mabry, Brian K.

**Subject:** Comment on TNZD case 15AREA1001

July 9, 2015
Dear Mr. Mabry,
please register this email as my commentary on case 15AREA1001,
changes to the boundaries of mapped components within the TNZD,
consequent to the first public meeting on the case in Old Louisville
on Wed. July 8, 2015.

I represent no constituency but myself. I served as a member of the Zoning and Land Use Committee (ZALU) of the Old Louisville Neighborhood Council (OLNC) from summer of 2008 until June 1, 2015; indeed, I was its secretary for most of that time. I gave sworn testimony before the BOZA numerous times and sued the BOZA once in circuit court. From 2012 through 2014 I served on the TNZD Review Group, an ad hoc organ commissioned by the OLNC on the tenth anniversary of the adoption of the TNZD and its body of laws; we completed the documentation of our work in 2014 though we were not allowed to present our work when the legislation to change the TNZD was introduced in Sept. 2014.

My comment to the Planning Services staff is actually a question that I have asked repeatedly and vainly, first at the public forum of the April 2015 OLNC meeting with Councilman James present, then in May 2015 with separate private conversations with both CM James and County Attorney Jon Baker, and at this past May meeting of the ZALU.

### My question:

From where or from whom originates the idea of a map change involving the boundaries of the Neighborhood Center of the TNZD, an idea given specific language and scope in Section II of Resolution 040-2015 introduced by Councilman James in April 2015? To wit:

"Section II: The Metro Council hereby also requests that the Planning Commission examine the current Neighborhood Center boundary on the TNZD Plan Map to determine whether it should be extended, possibly as far as Oak Street, to include properties located either on its periphery or located nearby that have characteristics that would warrant their inclusion in the Neighborhood Center."

#### Please note:

-The legislations presented, debated, and approved by the OLNC do

not contain such idea or language nor implicate a map change; in fact, the proponents of the OLNC legislation stated often: a map change was not desirable for it would prolong the Metro processes. Their refrain was: this is not a zoning change, only a language change. Thus, the OLNC legislations specified only desired changes to the list of permitted commercial uses plus changes to signage regs in the TNZD, Appendix IIb, LDC; these covered by Case 15AMEND1001.

-Councilman James said in public forum that a) he was not the author of the Resolution 040-2015, and b) its author is County Attorney Jonathan Baker.

-In an email correspondence with me, CA Jon Baker said, vis a vis the resolution: "the ideas and discussions of policies contained therein are not mine," and later, "This discussion is one that is best had between you and Councilman James." Baker also suggested that I tell Planning Services staff of my concern.

#### In conclusion:

I strongly object to and oppose the map change prompted by Section II of Resolution 040-2015 and carried forward by Case 15AREA1001; the map change called for is a false element in the resolution and case; it should be deleted.

I believe I have queried of all parties who have legitimately contributed to Resolution 040-2015 in one form or fashion, except for you and your staff. You may wish transparency for this process, but we start with an opaque blur when it comes to Section II of Resolution 040 and Case 15AREA1001 that is generated by it.

"From where or from whom originates the idea of a map change...of the...Neighborhood Center of the TNZD"?

Respectfully yours, Christopher White 119 W. Ormsby Ave., 40203 502-637-2476

### Mabry, Brian K.

From: K MULLEN <karen\_mullen@bellsouth.net>

**Sent:** Monday, August 17, 2015 9:11 AM

To: Mabry, Brian K.

**Subject:** Comments pertaining to recommendations presented at the OL/Limerick Neighbohood meeting

I am writing to make comments about the recommendations presented at the "TNZD Map and Text Amendment" meeting at the Old Louisville/Limerick Neighborhood Meeting on August 11, 2015.

### About extending the TNZD Neighborhood Center:

The Metro Council Resolution 040-2015 asked Metro Planning staff to examine the TNZD, but it did not <u>mandate</u> that the neighborhood center boundary be changed or expanded. However, despite "generally neutral or negative public input" about this at the previous community meeting in July, the planning staff has determined that an expansion is warranted. It appears that this decision was determined in part on comment sheets after the meeting, neighborhood association and individual input, and the City Visions report. Frankly, had I known that the planning staff did not consider the "generally neutral or negative" public meeting input from neighborhood association representatives and individuals in attendance as a reflection of neighborhood association and individual living in the area, would have made additional written comments? Thus, I have learned that written comments after the meeting and letters afterwards are as important as the public input at the meeting and that the sentiments expressed there need to be repeated in written form.

I am opposed to expansion of the neighborhood center as proposed. The Metro Council resolution mandate was to examine <u>properties that have a commercial character</u> to determine if it warrants their inclusion in the TNZD neighborhood center. Most of the properties included in the expansion along W Oak St, Garvin Place, and S. 6<sup>th</sup> Street are currently classified as "Residential". In point, W Oak St on the south side from Garvin Place to S. 6<sup>th</sup> St is fronted by residential properties. Garvin Place northwards from the alley to W. Oak St is fronted by residential properties. Likewise, the 1200 block of S. 6<sup>th</sup> northwards from the alley to W Oak St is also fronted by residential properties. Therefore, they do not have a commercial character and therefore, they are not properties that are mandated to be examined.

Even if these properties are not in the mandate, they should not be part of the TNZD Neighborhood Center. We must not lose housing stock in any expansion of the Oak St corridor.

Secondly, expansion in any form is not warranted. Most of the commercial properties of the <u>current</u> TNZD Neighborhood Center are in dire need of rehabilitation and repair. It makes no sense to expand the area so that there are <u>more</u> commercial properties in need of rehabilitation and repair. Furthermore, even if this expanded area were to suddenly be rehabilitated to become well-presented, needed businesses, most of the current TNZD Neighborhood Center properties would still be in need of rehabilitation and repair. Despite their current inclusion in the TNZD Neighborhood Center and the infrastructure improvements along the Oak St corridor, nothing has been done to any of these commercial buildings to improve their appearance, character, and use. Therefore, efforts need to be focused on addressing the need for rehabilitation and repair of <u>current</u> TNZD Neighborhood Center properties to make them desirable destinations. Therefore, Council James and others need to think out a plan that will improve the area that already exists and not look for an expansion that will increase the numbers of buildings that are in need of improvement.

### About expanding permitted uses:

In general, I do not object to the recommended expanded list of uses for TNZD Neighborhood Center businesses. However, in particular, I object to the inclusion of tanning salons. The TNZD ought not to be permitting a use which is clearly dangerous to health. The Centers for Disease Control and Prevention clearly state that

indoor tanning is not safe. See <a href="http://www.cdc.gov/cancer/skin/basic\_info/indoor\_tanning.htm">http://www.cdc.gov/cancer/skin/basic\_info/indoor\_tanning.htm</a>. As stated there, "Using a tanning bed, booth, or sunlamp to get tan can cause skin cancers including melanoma (the deadliest type of skin cancer), basal cell carcinoma, and squamous cell carcinoma. Exposure to ultraviolet (UV) radiation also can cause cataracts and cancers of the eye (ocular melanoma)." Therefore, a tanning salon should not be on the list of permitted uses nor should it be any list of businesses requiring a conditional use permit.

In addition, I do not object to the expanded permitted use for corner commercial, with the exception of tanning salons. For the same reasons as stated above, tanning salons should not be on the list of permitted corner-commercial uses, either.

Karen Mullen 1422 S. 2nd St in Old Louisville 635-0937

# Mabry, Brian K.

From: Sent: To: Cc: Subject:	Dustin Hensley <dustin@plexpara.com> Tuesday, July 14, 2015 12:38 AM Alexander Parets Mabry, Brian K. Re: 426 W Oak St</dustin@plexpara.com>
Brian.	
As a partner in the 426 W Oak St	project I want to 2nd Alex's request for the rezoning.
l'd also like to add that as a real e	state professional who lives and works in the neighborhood, I support the overall zoning changes being proposed.
Dustin	
On Jul 13, 2015, at 11:11 AM, Ale	xander Parets <alex@paretsinvest.com> wrote:</alex@paretsinvest.com>
Hi Brian,	
Please consider this my reequal stake in the project	equest to have 426 W. Oak as neighborhood center or center transition. I cced my business partner Dustin who has an i.
Thanks, Alex	
Sent from my iPhone	
On Jul 13, 2015, at 10:22	AM, Mabry, Brian K. < Brian. Mabry@louisvilleky.gov > wrote:

Hello Alex – We talked some at the TNZD Community Meeting Wednesday night. You expressed interest in 426 W Oak being part of the Neighborhood Center. Your verbal request would benefit if you could provide it to me in writing. An email is fine. It will be made part of the public record. I think you should also request consideration for Neighborhood Center Transition as well, since that is not quite as drastic of a leap but would open up your property to additional uses as well. Thanks and let me know if you have any questions.

Brian Mabry, AICP Planning Coordinator

Develop Louisville
Division of Planning & Design Services
444 S. 5th St., Suite 300
Louisville, KY 40202
Phone: (502) 574-5256

http://www.louisvilleky.gov/PlanningDesign/

Brian, Thank you for meeting with Old Louisville Wednesday evening. I am sure it was informative to most of the people in attendance.

Before addressing the issues, I would like to give you and understanding of my background. I hold three degrees from the University of Detroit: BA in Urban Planning; Bachelor of Architecture; and Master of Architecture. In addition I had two years of post graduate work in Urban Planning at Wayne State University. I left the program in 1973, before completing my degree, to take an architectural position here in Louisville. I have been in Old Louisville since 1978 and have closely followed its progression from a depressed neighborhood where C2 and R9 were the primary zoning districts to today when we have one of the most progressive zoning districts in the state. During my years here I served as a Co-Chair of the Land Use Committee of Cornerstone 2020 and was heavily involved in the work on Form Districts. Subsequently I served as a member of the Old Louisville / Limerick Task force that was instrumental in developing the TNZD zoning district and implementing it for Old Louisville. Following that I served on the SoBRO Task Force. I also served for three years as a member of the Metro Landmarks Commission and a member of the Old Louisville, Limerick, and Cherokee Triangle Architectural Review Committees. After 40 years as a licensed architect working mainly in the area of historic preservation, I retired my license and now work only in the fields of Historic Preservation and Architectural Forensics.

I would like to address the topics on your meeting comments sheet and a number of other issues that concern me. First and most concerning to me is the apparent lack institutional memory available to you. TNZD was implemented in November of 2002, but the process began three or more years before that. In those years I think everyone involved with the creation of TNZD has left your department. As one of the members of the Old Louisville / Limerick Task Force that began the work on TNZD and one of the few individuals who has continued to be involved in TNZD continuously since then, I was seriously concerned with a number of statements you made at the meeting. They all indicated to me that you understand TNZD, but you do not understand Old Louisville or the implementation of TNZD in Old Louisville. Without this knowledge there is no way anyone can make recommendations consistent with spirit in which TNZD was put in place. I feel it is imperative that you find someone, like Charles Cash, who was involved from the beginning and can bring to the table the institutional memory you must have if you are to do a realistic examination of the issues.

Secondly, I would like to address some of the process by which we have arrived at the point where your department became involved. Three or more years ago the need to tweak TNZD became apparent. To look at the issues the president of the Old Louisville Neighborhood Council (OLNC), Joan Stewart, ask the Zoning and Land Use Committee (ZALU) to create a subcommittee, of which I was a member, to examine and address the subject. The subcommittee quickly determined that a number of modifications were in order and for nearly two years worked on a comprehensive modification proposal. This covered all of the issues you addressed and others. The committee worked with members of the business and residential communities to determine what the real issues were. We examined those issues and developed a list of recommendations we felt would address the concerns, provide for greater business opportunities, and continue to protect the integrity of the historic district.

Most of the committee members felt the recommendations addressed the issues properly and fairly. However there were a few business individuals who insisted that the only way to address business issues and promote development in Old Louisville was to abandon the TNZD requirements for businesses and adopt, without exception, C2 zoning for all business sites.. They also felt it was important that the term "C2" be used because they felt anything else was confusing to developers and was impeding development in Old Louisville. These individuals left the ZALU committee and asked the new president of the OLNC, Howard Rosenbloom, to form a new committee of business people to determine what changes should take place. Mr Rosenbloom, a retired member of the business community, created this committee of only business owners and apparently worked to downplay any further input from the ZALU committee. The Business committee asked to address all the neighborhood associations individually as did the ZALU committee. But when it came to actually addressing the associations, the ZALU committee was rarely informed.

When it came to the point of a final vote a couple of highly questionable things occurred. Fisrt, the proposal by the ZALU committee was not permitted to be a part of the vote. It was either an up or down vote on changing to C2. Secondly, several members of the business community formed their own Associations with little or no membership beyond the person forming the association. Despite the obvious intent of this action, Mr. Rosenbloom allowed all of these associations to become a part of the OLNC with voting rights equal to associations with dozens of members. This increased the number of associations allowed to vote from 14 to 21, all but one of which voted for the C2 proposal.

### Addressing your questions:

### 1. Use Changes

The ZALU subcommittee recommended a number of changes. These were designed to address some of the oversights when the original list of uses was created, change names to reflect the names used in the C2 list of permitted uses, add uses considered appropriate for O.L. but not in the C2 list, modify uses to allow part but not all of the use allowed in C2, etc. Please contact Chuck Anderson, chair of the ZALU committee, for the most current copy of that list. <a href="mailto:chuck.anderson@strand.com">chuck.anderson@strand.com</a> 502.930.1474

In addition I strongly recommend a modification to allow Bed and Breakfast Inns by right, with conditions. Currently a CUP is required and this has resulted in no new B&Bs being created in Old Louisville since 2002. The issue is this: An individual wishing to purchase a house for a B&B will not do so unless he can be guaranteed the issuance of a CUP. Virtually everyone seeking a CUP will need to hire a zoning attorney to assist them and that will cost several thousand dollars with no guarantee of success. The CUP process is not quick, requiring about 6 months at a minimum. No homeowner will agree to take his property off the market for 6 months or more waiting to see if the CUP will be issued. This is not hearsay evidence. I have personally lost two commissions to modify houses for B&Bs because of the issue above. When the recommendation for B&B by right was taken to the neighborhood there was serious push back. While they understood the dilemma outlined above, there was a feeling of need for the neighborhood to express concerns. When it was suggested that the B&B developer be required to have one or

more informational meetings with neighbors, the proposal became acceptable even though they understood they could not stop the B&B.

A use that has become quite popular since TNZD was created and also omitted from C2 is Micro Breweries & Wineries. This has been a popular suggestion among all neighborhood members with whom it was discussed.

A few of our larger houses are simply too big for the requirements of Neighborhood General. As long as one can create an apartment with a minimum of 2250 sf, a second unit is permissible. What if the house is 10,000 sf? Two units is still the max. There needs to be some relief for these bigger houses.

Several of our larger houses are excellent candidates for small neighborhood restaurants. For instance, the Landward house at the corner of 4<sup>th</sup> and Magnolia. With the wall surrounding the yard and onsite parking, a restaurant here would be a superb addition to the neighborhood.

### 2. Sign Regulations

The sign regulations as developed seem to be good with some need for tweaking. When the regulations were developed it was with an eye to historic sign types. However, there several issues that were not considered. Signs of this type below were used during the early 1900s and should be considered historically correct on certain types of buildings.



These were often found in conjunction with a Marque sign, but again they are only correct on a very limited type of building.



Neon came into use about 1910 and would be appropriate, but the use should be limited to specific sign types and building types.

All other signs outlined in TNZD appear to be appropriate but the regulations need to be specified more clearly. Above all the regulations need to be enforced. There are a significant number of illegal signs in the TNZD area and several with the approval of Landmarks and IPL. In several cases I was told these were mistakes and would be corrected when the signs changed. The were not. These include back lit signs as found on the Boost Mobile store on Oak Street and The Cardinal Center on Cardinal Blvd. There are also signs that exceed the allowed size or are installed higher than allowed. In spite of these signs being reported, none have been removed and some have been replaced with different signs of the same illegal type.

Several business owners have become wise to the loop holes in the sign ordinance. TNZD specifically mentions neon. These owners are now installing LED signs arguing that LED is not addressed and therefore legal. To avoid this problem, the sign regulations need to be written more concisely or in a way to indicate intent.

### 3. Neighborhood Center Boundaries

I do not believe there is a need to extend the Neighborhood Center boundaries. There are currently a number of vacant structures and developable properties within the current boundaries.

At the meeting you made the remark that Neighborhood Center could be extended on Oak Street and the Neighborhood Center Transitional simply pushed further down the street. As I mentioned in one of my opening statements, this indicates a failure to understand the reasoning behind what was originally done and possibly a failure to understand basic principles of commercial shopping areas. Early in my career I was heavily involved in the design of shopping centers. The principals that apply to the design of these areas also apply to potential shopping districts like Oak Street. Commercial spaces that violate these principals are virtually doomed. Once empty these spaces then create a perceptual problem for all other commercial space in the area. Before

expanding the commercial area two things need to happen: a lack of space in the existing area that is driving up rent or otherwise creating a greater demand for new space; and an understanding of how the new commercial area will function with the existing area. If both of these things do not exist, the creation of new commercial space is not beneficial.

### 4. Additional Comments

Know your history. The business committee arrived at the conclusion that simply changing the zoning to C2 will start to bring business back to the area. When I try to explain how we arrived where we are, no one wants to hear. After WWII Old Louisville was a thriving commercial area. But over time flight to the suburbs reduced the population, the loss of business west of 9<sup>th</sup> Street further reduced the number of people we depended on, Urban Renewal wiped out residential areas north of Kentucky and south of Cardinal, the creation of one way streets move traffic through the area not into the area, Interstate 65 cut off those people east of us, highrise elderly housing significantly affected the median income, the proliferation of social services made the area less desirable. Where should I stop? And during all this time, as businesses slowly disappeared, the properties were zoned C2 and R9. Tell me how any of the issues I cited are going to change simply by changing back to C2.

For years I have preached several important issues that no one wants to hear. First is to understand the economics of business and development. Unless someone wants to open a very small business or one that preys on the poor, no astute business person is going to invest or locate in an area that has only 1/4<sup>th</sup> the population of other nearby areas and a mean income less than the average for the county.

For years I have heard that all developers say "Old Louisville is too difficult to work with." In my years working with all types of investors and businesses the only ones who make this comment are those who want to do something that is not permitted by code or zoning. Old Louisville is no more difficult to work with than any other zoning district as long as one understands that it is an Historic District and as such is strict about maintaining those things important to the historic character of the area. Both Walgreens and McDonalds found Old Louisville hard to work with when they wanted to build suburban style stores with lots of parking in front. Residents of Louisville have demonstrated on hundreds of occasions that they do not understand Historic Districts and do not want to adjust to working in those areas. Simply changing the name of a zoning district to C2 is not going to make it easier for a person who thinks they should be allowed to do whatever they want.

Brian I could go on for a long time, but I think you get the idea. If you really want to help Old Louisville, tell the people the truth!

I am Howard Rosenberg, Chairperson, of the Old Louisville Neighborhood Council, Inc. a 501(c)(3) nonprofit organization that serves as the official, recognized organizational voice, representative, and advocate of the Old Louisville neighborhood. The council is made up of 21 neighborhood associations and 4 officers. In early 2014, I formed an Ad Hoc Business Task Force made up mainly of Old Louisville business owners most of whom are also residents of Old Louisville. They were to look at factors that support business, do not support business and to make recommendations to the Council. In September 2014, the task force made a motion to change the permitted use list of the TNZD. A final motion was introduced in January 2015. Several new associations joined the council in accordance with the bylaws because of their interest in Old Louisville. On February 24, 2015, the motion was passed by a vote of 18 in favor and 6 opposed. Without the new neighborhood associations, the vote would have passed by a vote of 11 in favor and 5 opposed.

The motion that was passed is as follows:

I will read the motion

"We recommend that the permitted use list from C2 zoning classification be incorporated by reference as the permitted use list for Neighborhood Center and Neighborhood Center Edge Transition components. We recommend that the permitted use list from the C2 zoning classification minus Outdoor Entertainment, which would be permitted only by Conditional Use Permit, be incorporated by reference as the permitted use list for Neighborhood Transition. We recommend adopting the permitted use list prepared by the TNZD Review ad hoc Committee for Corner Commercial within the Neighborhood General component."

1 Antique shops 2 Art galleries 3 Art Supply Stores and Crafts shop 4 Athletic facilities (indoor only) 5 Audio/video recording studios where all activities are within a building, provided the build Bakeries retail sales only 7 Banks, credit unions, and savings and loans 8 Barber shops 9 Beauty shops 10 Bed and Breakfast 11 Bicycle sales and service 12 Billiard parlors; game rooms and similar entertainment uses 13 Book Stores 14 Clothing, dry goods and notions stores 15 Collectibles shops	ding is sound proof
Art Supply Stores and Crafts shop  Athletic facilities (indoor only)  Audio/video recording studios where all activities are within a building, provided the build Bakeries retail sales only  Banks, credit unions, and savings and loans Barber shops Beauty shops Bed and Breakfast Bicycle sales and service Billiard parlors; game rooms and similar entertainment uses Book Stores Clothing, dry goods and notions stores Collectibles shops	ding is sound proof
4 Athletic facilities (indoor only)  5 Audio/video recording studios where all activities are within a building, provided the build  6 Bakeries retail sales only  7 Banks, credit unions, and savings and loans  8 Barber shops  9 Beauty shops  10 Bed and Breakfast  11 Bicycle sales and service  12 Billiard parlors; game rooms and similar entertainment uses  13 Book Stores  14 Clothing, dry goods and notions stores  15 Collectibles shops	ding is sound proof
5 Audio/video recording studios where all activities are within a building, provided the build 6 Bakeries retail sales only 7 Banks, credit unions, and savings and loans 8 Barber shops 9 Beauty shops 10 Bed and Breakfast 11 Bicycle sales and service 12 Billiard parlors; game rooms and similar entertainment uses 13 Book Stores 14 Clothing, dry goods and notions stores 15 Collectibles shops	ding is sound proof
6 Bakeries retail sales only 7 Banks, credit unions, and savings and loans 8 Barber shops 9 Beauty shops 10 Bed and Breakfast 11 Bicycle sales and service 12 Billiard parlors; game rooms and similar entertainment uses 13 Book Stores 14 Clothing, dry goods and notions stores 15 Collectibles shops	ding is sound proof
7 Banks, credit unions, and savings and loans 8 Barber shops 9 Beauty shops 10 Bed and Breakfast 11 Bicycle sales and service 12 Billiard parlors; game rooms and similar entertainment uses 13 Book Stores 14 Clothing, dry goods and notions stores 15 Collectibles shops	
8 Barber shops 9 Beauty shops 10 Bed and Breakfast 11 Bicycle sales and service 12 Billiard parlors; game rooms and similar entertainment uses 13 Book Stores 14 Clothing, dry goods and notions stores 15 Collectibles shops	
9 Beauty shops 10 Bed and Breakfast 11 Bicycle sales and service 12 Billiard parlors; game rooms and similar entertainment uses 13 Book Stores 14 Clothing, dry goods and notions stores 15 Collectibles shops	
10 Bed and Breakfast 11 Bicycle sales and service 12 Billiard parlors; game rooms and similar entertainment uses 13 Book Stores 14 Clothing, dry goods and notions stores 15 Collectibles shops	
<ul> <li>Bicycle sales and service</li> <li>Billiard parlors; game rooms and similar entertainment uses</li> <li>Book Stores</li> <li>Clothing, dry goods and notions stores</li> <li>Collectibles shops</li> </ul>	
<ul> <li>12 Billiard parlors; game rooms and similar entertainment uses</li> <li>13 Book Stores</li> <li>14 Clothing, dry goods and notions stores</li> <li>15 Collectibles shops</li> </ul>	
<ul><li>13 Book Stores</li><li>14 Clothing, dry goods and notions stores</li><li>15 Collectibles shops</li></ul>	
<ul><li>14 Clothing, dry goods and notions stores</li><li>15 Collectibles shops</li></ul>	
15 Collectibles shops	
16 Colleges, schools and institutions of learning	
17 Computer sales and services, (hardware and software), and programming services	
18 Confectionery, ice cream, or candy stores, retail only	
Convenience grocery stores. The selling of malt beverages is permitted ONLY as pa	art of a convenience
grocery store.	
20 Dance Instruction (excludes adult entertainment uses as defined within LMCO Chapter	11)
21 Day care centers, day nurseries, nursery schools and kindergartens	
22 Delicatessins, retail only	
23 Department stores	
24 Dressmaking or millinery shops	
Drug stores The selling of malt beverages, distilled spirits and wine is permitted 0	NLY as part of a
larug store	······································
Dry cleaning, dyeing, pressing, and laundry; distributing stations or retail business when	e no cleaning, dyeing,
pressing or laundry is done for other distributing stations or cleaning establishments	
27 Electric appliance stores	
28 Engraving, watchmaking and jewelry manufacturing, where products sold on premises	
Entertainment Activity (as defined by LDC and is not considered adult entertainment as	further defined by
[LDC) – Indoor only.	
30 Equipment rental, where all activities are within a building	
Establishments selling malt beverages for take out only, not to be consumed on premis	es, are permitted
ONLY as part of a grocery store, convenience grocery store or a drug store	
Establishments selling distilled spirits and wine for take out only, not to be consumed or	n premises, are
permitted <b>ONLY</b> as part of a drug store	
33 Florists shops	
34 Furniture stores	
Grocery stores, including fruit, meat, fish, and/or vegetable. The selling of malt bever	ages is permitted
ONLY as part of a grocery store	

use #	Expanded Corner Commercial Uses as Proposed by the TNZD Subcommittee			
36	Hardware and paint stores			
37	Health spas			
38	Interior decorating shops			
	Jewelry stores			
	Laundry and dry cleaning pick-up shops and self-service laundries			
41	Laundries or launderettes, self-service			
42	Libraries, museums, historical buildings and grounds, arboretums, aquariums, and art galleries			
43	Microbrewery - characteristics are to be defined during consultation w/PDS staff; not a tavern but to be associated with restaurant use as defined below.			
11	Monument sales, provided that all activities are within a building			
	Music stores			
45	Music stores  Music and vocal instructions where all activities are within a building, providing the building is sound proof			
	Nurseries, retail only			
	Pawn Shop			
40	Pet grooming, obedience training and related pet activities, provided the operation is conducted within a			
49	soundproofed building, no animals are boarded, and there are no runs or pens outside of the building			
50	Pet shops			
51	1 Photographic shops			
52	Photography studios			
53	Picture framing			
54	Rental businesses offering items whose sale is a permitted use in this district, videocassette and similar products, rental and sales but not constituting an adult video rental center			
-	Restaurants, including coffee houses, tea room, and cafes where food and drink may be served or consumed			
55	outside or inside (no drve-through service permitted)			
EG	Shoe repair shops			
_	Shoe stores			
	Stationery Stores			
	Tailor			
	Tanning salons			
61	Tattoo, body art, and piercing parlors			
	Theaters, enclosed within a building			
	Toy and hobby stores			
	Upholstery and furniture repair shops			
	Winery - characteristics are to be defined during consultation w/PDS staff; not a tavern but to be associated			
65	with restaurant or retail use as defined above.			

### Be it proposed: the OLNC/Business Task Force motion be amended to read as follows.

- A Incorporate by reference the list of permitted uses from C2 as the permitted use list in Neighborhood Center and in Neighborhood Center Edge Transition, and minus these uses:
  - 1 Automobile parking areas, public and private
  - 2 Automobile rental agencies
  - 3 Automobile rental agencies with no more than 25 rental vehicles stored on site
  - 4 Automobile repair garages
  - 5 Automobile sales agencies
  - 6 Automobile service stations with service bays for repair of no more than two vehicles
  - 7 Boarding and lodging houses
  - 8 Car washes
  - 9 Fraternities, sororities, clubs and lodges where the chief activity of which is a service customarily carried on as a business.
  - 10 Furniture storage
  - 11 Medical laboratories
  - 12 Public utility buildings and facilities
  - 13 Used car sales areas
- B Incorporate by reference the list of permitted uses from C2 as the permitted use list in Neighborhood Transition minus outdoor entertainment which would be permitted only by Conditional Use Permit using current TNZD language (Appendix 2B, Table 2.3.3), and minus these uses:
  - 1 ABC-licensed establishments holding a license allowing consumption of alcoholic beverages on the premises. (taverns). Permitted only with Conditional Use Permit using current TNZD language.
  - 2 Automobile parking areas, public and private
  - 3 Automobile rental agencies
  - 4 Automobile rental agencies with no more than 25 rental vehicles stored on site
  - 5 Automobile repair garages
  - 6 Automobile sales agencies
  - 7 Automobile service stations with service bays for repair of no more than two vehicles
  - 8 Bingo halls and parlors
  - 9 Boarding and lodging houses
  - 10 Car washes
  - 11 Contractor's shop, including but not limited to building, electrical, HVAC, landscape and plumbing contractors, provided all opreations are confined within a building.
  - 12 Dance halls
  - 13 Establishments holding a distilled spirits and wine retail package license, but holding no other ABC licenses that allow consumption on the premises (liquor store).
  - 14 Establishments holding a retail malt beverage license, but don't allow consumption on the premises (beer depot).
  - 15 Fraternities, sororities, clubs and lodges where the chief activity of which is a service customarily carried on as a business
  - 16 Furniture storage
  - 17 Medical laboratories
  - 18 Plumbing and heating shops, storage and sales
  - 19 Public utility buildings and facilities
  - 20 Used car sales areas
- C Adopt the ZALU/TNZD Review Group 's recommendations for Corner Commercial uses.

From: John Sistarenik <johnsistarenik@yahoo.com>

**Sent:** Friday, July 10, 2015 3:53 PM

**To:** Mabry, Brian K. **Subject:** Comments

**Attachments:** 15 0123 Amendment #1 final draft.pdf

Mr. Mabry:

I am submitting the following comments on Cases # 15AMEND1001 and 15AREA1001.

I am the Chair of the Garvin Gate Association (GGA) in Old Louisville. The Association approved an **amended version** of the OLNC/Business Task Force motion at a meeting on January 19, 2015.

The GGA supports increased C1 and C2 permitted uses in the TNZD Neighborhood Center and Neighborhood Center Transition. However, the GGA favors **excluding 13 permitted uses** of the 140 permitted uses allowed in C1 and C2 in the Neighborhood Center, and favors **excluding 20 permitted uses** in the Neighborhood Transition. We feel these uses would be detrimental to the Old Louisville Neighborhood Plan to preserve and build on the positive qualities of our Victorian neighborhood. Please reference the attachment.

The GGA supports the ZALU/TNZD Review Group's recommendations for Corner commercial uses.

We have taken no position on signage.

GGA members were not aware of the move to extend the Neighborhood Center from 4th Street to 7th Street on the west. Hence, an official position has not been taken at this point.

I am personally opposed to this zoning change; the south side of Oak Street is residential and part of the Neighborhood General area. Changing the north side of Oak from Neighborhood Transition to Neighborhood Center would negatively affect these residences and directly violate the main purpose of the TNZD to protect and maintain the residential zoning in effect in 1926.

Sincerely yours,

John Sistarenik, Chair Garvin Gate Association 1208 South Sixth Street Louisville, KY 40203 502 552-1830 My name is Leah Stewart and I'm here tonight as a representative and chair of the Old Louisville Business Task Force. As Howard stated, he appointed this group of resident-business owners to look at the factors that contribute to the success of Old Louisville businesses and what the barriers to success might be. We met monthly, shared experiences, talked to developers and real estate agents and heard recurring themes.

We looked at our location and continue to believe that our proximity to downtown, U of L, Spalding, Simmons and Churchill Downs is an advantage. We also believe that our designation as a National Historic Preservation District and the popularity of Heritage travel works in our favor.

We looked at the perception of crime and found that the reality is that Old Louisville has no more crime than other similar urban business districts.

We looked at the availability of parking and noted that vibrant urban business districts often are parking challenged, such as Frankfort Ave, Bardstown and Nulu, but this does not depress business in those areas.

We recognize that Old Louisville has a range of incomes, but we also know that all our residents buy groceries, goods and services *somewhere*.

What we found was that Old Louisville businesses had a retail vacancy rate nearly four times higher than Metro Louisville as a whole. And we also found that developers reportedly avoid Old Louisville because of a belief that we are too restrictive in what business we permit in the Neighborhood Center, Neighborhood Transition and Corner Commercial components of TNZD.

The Business Task Force took its original presentation and original recommendations to the Old Louisville Neighborhood Council in September of 2014. We then proceeded to make the same presentation and recommendations to nearly every neighborhood association over the next four months. In that process the Task Force answered questions and heard concerns. We responded to concerns regarding the Corner Commercial properties and abandoned our initial recommendation of permitted uses in favor of a permitted use list developed by the neighborhood's land use committee.

Therefore the Business Task Force recommended that we adopt the permitted use list from C2 for Neighborhood Center, the same C2 list minus Outdoor entertainment, which would be available thru a CUP for Neighborhood transition and a permitted use list developed by the neighborhood's land use committee for Corner Commercial. These recommendations were adopted by the Old Louisville Neighborhood Council in February of this year.

This would make the permitted uses in Old Louisville's business district more closely aligned with the other business districts throughout Metro Louisville. We want to be Open for Business.

### Proposed uses allowed in Corner Commercial

(from ZALU's TNZD Task Force recommendations)

- Antique Shops
- Art galleries
- · Art supply shops
- Assisted Living Residence
- Athletic facilities (indoor only)
- Audio/video recording studios, providing the building is sound proof
- · Banks, credit unions, and savings and loans
- Barber shops
- Beauty salons
- Bed and Breakfast
- Bicycle sales and service
- · Billiard parlors; game rooms and similar entertainment uses
- Book stores
- Stationery stores
- · Churches, parish halls, mosques, and temples
- · Clothing, dry goods and notions stores
- · Colleges, schools and institutions of learning
- Computer sales and services (hardware and software) and programming services
- · Confectionery, ice cream, or candy stores, retail
- Collectibles shops
- · Convenience grocery stores
- Craft Shops
- Dance instruction
- Drug stores
- Day care centers, day nurseries, nursery schools and kindergartens
- · Delicatessens, retail
- · Department stores
- Dressmaking or millinery shops
- Dry cleaning, dyeing, pressing, and laundry; distributing stations
  or retail business where no cleaning, dyeing, pressing or
  laundry is done for other distributing stations or cleaning
  establishments Entertainment Activity (as defined by LDC and
  is not considered adult entertainment as further defined by
  LDC) indoor.only.
- · Electric appliance stores
- Engraving, watchmaking and jewelry manufacturing, where products are sold on premises
- Entertainment Activity (as defined by LDC and is not considered adult entertainment as further defined by LDC) – indoor.
   Outdoor with CUP
- Establishments holding a retail malt beverage license, but that do not allow consumption on the premises. Only as part of a grocery store.
- Establishments holding a distilled spirits and wine retail package license, but holding no other ABC licenses that allow consumption on the premises. Only as part of a grocery store.
- Equipment rental, where all activities are within a building
- Extended stay lodging above the first floor.
- Florist shops
- Furniture stores
- · Grocery stores, including fruit, meat, fish, and/or vegetable
- Hardware and paint stores
- Health spas
- · Home occupations

- Interior decorating shops
- Jewelry stores
- Laundries or launderettes, self-service
- Laundering and dry cleaning pick-up shops and self-service laundries
- Libraries, museums, historical buildings and grounds, arboretums, aquariums, and art galleries
- Microbrewery
- Monument sales, provided that all activities are within a building
- Music stores
- Music and vocal instructions
- · Nurseries, retail
- Office Use FIRST \_\_\_\_ FEET OFF OF BUILDING FRONT MUST BE COMMERCIAL
- Pawn Shop
- Pet grooming, obedience training and related pet activities, provided the operation is conducted within a soundproofed building, no animals
- Pet shops
- Pharmacies
- Photographic shops
- Photography studios
- Picture framing
- Rental businesses offering items whose sale is a permitted use in this district, videocassette and similar products, rental and sales but not constituting an adult video cassette rental center
- Restaurants, tea rooms and cafes including: 1) Restaurants, tea rooms and cafes where dancing and entertainment is excluded;
   Restaurant with outdoor seating where entertainment activity is excluded but where alcoholic beverages may be served or consumed outside which is adequately screened and buffered from adjacent residential development.
- Retail stores or businesses not involving any kind of manufacture, processing or treatment of products other than that which is clearly incidental to the business conducted on the premises, and provided that not more than fifty (50) percent of the floor area of the building is used in the manufacture, processing, or treatment of products, and that such operations or products are not objectionable due to noise, odor, dust, smoke, vibration, or other similar causes
- Shoe repair shops
- Shoe stores
- Tailor
- Tanning salons
- Tattoo, body art, and piercing parlors
- Tents, air structures and other temporary structures intended for occupancy by commercial activities including but not limited to occupancy by commercial activities including but not limited to sales, display, and food services, provided that applicable building and fire safety codes are met, and provided further that such structures may not be installed for a period (or periods totaling) more than ten (10) days during a calendar year.
- Theaters
- Toy and hobby stores
- Upholstery and furniture repair shops
- Winery

Motes for Andience Members

Auring Public Comments

15AREA 1001 & 15 AMEND1001 TNZD AREA OF OLD LOUISVILLE/LIMERICK

7/8/15

**OLD LOUISVILLE INFORMATION CENTER** 

MARY MARTIN, RESIDENT, 3<sup>RD</sup> STREET MEMBER, ZALU MEMBER, PROPERTY OWNER

PRESERVATION IS A MAJOR GOAL OF THIS NEIGHBORHOOD AS A HISTORIC PRESERVATION DISTRICT

**DEFINE AS: TO ENHANCE** 

TO PROTECT

TO PRESERVE

METHODS: MORE USES IN MORE AREAS = MORE PRESERVATION

OPPORTUNITIES (MAGES)

PARTICIPANTS (KNOWLEDGE, RESOURCES, CLOUT)

**EYES TO MAINTENANCE** 

**MONEY** 

**EFFORTS** 

**SKILL** 

VACANT BUILDINGS DO NOT PROMOTE PRESERVATION

CORNER COMMERCIAL REVIEW 10/24/14 25% VACANCY RATE

#BLDG 37 OCCUPIED OPPORTUNITIES 48

VACANT OPPORTUNITIES 12

CENTER & TRANSITION REVIEWED 8/21/14 39% VACANCY RATE

OCCUPIED 83

VACANT 52

**RETAIL VACANCIES NATIONALLY 10.3%** 

METRO LOUISVILLE 7.4 TO 10.3%

MORE USES IN MORE AREAS = MORE PRESERVATION



brian.mabry@louisvilleky.gov

July 8, 2015

### **TNZD Community Meeting Comments**

Fall with a new	in A the 2500 how about
Links, a let a land	it to rehalismed the
how after so much	4th + Och ? Interidually on
won't top. that	ist. I've only lived here for,
Bucara CAcin	2 3th have borners trince I ;
2. What changes, if any, would you reco	mmend to the sign regulations in the TNZD?
	<u> </u>
·	
3. What changes, if any, would you reco in the TNZD? (See other side)	mmend to the <b>boundaries of the Neighborhood Center</b>
	mmend to the <b>boundaries of the Neighborhood Center</b>
	mmend to the <b>boundaries of the Neighborhood Center</b>
	mmend to the boundaries of the Neighborhood Center
	mmend to the boundaries of the Neighborhood Center
in the TNZD? (See other side)	
in the TNZD? (See other side)	mmend to the boundaries of the Neighborhood Center  s? (Please attach additional sheets if necessary.)
in the TNZD? (See other side)	
4. Do you have any additional comment	s? (Please attach additional sheets if necessary.)
in the TNZD? (See other side)  4. Do you have any additional comment  for more information, or to submit your	s? (Please attach additional sheets if necessary.)
in the TNZD? (See other side)  4. Do you have any additional comment for more information, or to submit your comments electronically, please contact: Brian Mabry, Planning Coordinator	s? (Please attach additional sheets if necessary.)
in the TNZD? (See other side)  4. Do you have any additional comment  For more information, or to submit your comments electronically, please contact:	s? (Please attach additional sheets if necessary.)

From: Sent: To: Cc: Subject:	Howard Rosenberg <hrosenberg@twc.com> Monday, January 04, 2016 4:25 PM Mabry, Brian K. Liu, Emily; OldLouMary@aol.com; Leah Stewart Old Louisville - TNZD -Transition Edge</hrosenberg@twc.com>	
Brian,		
We look forward to seeing you on January 16 for the meeting on the TNZD. One thing I do want to mention is an issue that we have discussed on several occasions. It relates to Transition Edge and currently impacts BC Plumbing and the property on the northeast corner of 6th and Oak. Part of original the recommendation that was passed last year by the OLNC was that the Transition Edge properties become C2 in the permitted use list of the TNZD. We want to make sure that this is included in your recommendations to the Planning Commission. There is no reason to single out these properties. Please note that they were at one time zoned C2.		
Again, please make sure the recommendation to the Planning Commission is to change Transition Edge to C2 in the permitted use list of the TNZD.		
Thanks for your attention to this very important matter.		
Yours,		
Howard		

From: Kim Mowder
To: Mabry, Brian K.

Subject: Old Louisville TNZD Review

**Date:** Monday, December 14, 2015 9:55:39 PM

#### Hello Brian,

My name is Kim Mowder. I have been a resident in Old Louisville for the past 11 years or so. I love our neighborhood. But, we do need to make some important changes. Specifically, we need to make it easier to have businesses within our neighborhood. Old Louisville needs many more businesses. Right now there is a perceived or real hurdle to set up shop in Old Louisville. That hurdle has to do with the business use list associated with the TNZD. This needs to change.

I would like to be able to walk to the services we need and want, thus increasing the pleasure derived from living in our neighborhood. There are several reasons why increasing the businesses in the neighborhood makes sense. Among them are the simple pleasure of having our services provided within walking distance, and the reduced carbon footprint which comes with reduced use of our vehicles. I also believe the increased businesses could provide work for more individuals that would contribute to the city and specifically Old Louisville in a positive way - people who would have the opportunity to work near where they live.

Having a richly diverse and consolidated business district rather than a small cluster of businesses near Oak and 4th Streets, with a few others scattered around on corners across the neighborhood, would make the area more of a destination and could potentially attract folks from all over Louisville to the area. This could lead to a financial gain for the neighborhood. When businesses are in close proximity to other businesses there is a positive effect on all businesses. Increased traffic to nearby businesses means more exposure, more sales, more profits, and an increased ability to thrive. We have all seen the small mom and pop grocer on the corner that barely keeps the doors open. Compare that small grocer to the same type and size grocer in a shopping center and you will likely see quite a difference in their sales and longevity. the small grocer on the corner struggles while the same type grocer in a shopping center has much more traffic and much higher sales, profit, etc. This difference is strictly due to density of business.

For these reasons I would like to support the expansion of Old Louisville's Neighborhood Center. I would like to see Neighborhood Center identified along Oak Street from 7th Street to 1st. I would further like to see each and every home / building owner along that corridor given the option of having a business in the building or retaining its use as housing. In addition, I would like to see the TNZD zoning adopt the business uses which are currently associated across the city with Commercial Uses (C2) so that there is not a stigma attached

to Old Louisville when businesses investigate setting up shop here as opposed to other areas of the city. I do not support the loss of the TNZD identification as it does allow us to have some guidelines that work uniquely in our neighborhood so a change to the actual zone C2 is not my goal. however, a change in the listed business uses to simply state that the TNZD business uses list is the same as the C2 business uses would make great sense and would relieve some of the anxiety around business approvals in our neighborhood.

In addition, we recently had a very nasty battle among residents of the neighborhood over a proposed B&B on St. James Court. It will be a long time before neighbors who live in close proximity to each other mend their broken fences and begin acting like neighbors again. Primarily the reason for the battle was the CUP process and the way the city has neighbors facing off against each other in an effort to "get their way". I would like to see the Conditional Use Permit process completely removed from the decision making process about businesses in Old Louisville. Specifically, I would like the public airing of concerns about potential businesses to be more civilized or not be allowed at all. I don't believe the CUP process allows us to retain our humanity as we strive to impose our personal convictions on our neighbors and that is played out in the governing of business in our neighborhood. The CUP needs to go! Lets get a decision made about business uses allowed and those not allowed and lets get on with our lives in a more neighborly way which contributes to Old Louisville being a great place to live!

Thank you, Kim Mowder 1464 S Third Street Louisville, KY 40208

From: OldLouMary@aol.com

**Sent:** Tuesday, January 05, 2016 11:48 AM

**To:** Mabry, Brian K.

**Cc:** h.rosenberg@twc.com; email.leahs@gmail.com

**Subject:** Old Louisville TNZD review

In reference to institutional definition, please consider keeping dwelling, multifamily in the expanded definition. In reading the proposed changes in the Russell neighborhood with the vacant church, I see "hub for community services and basic neighborhood retail and offices" mentioned as potential uses for the institution. In Old Louisville the institutions are typically churches and don't have much parking on site. Of course the schools do have some parking and typically have more green spaces. I think the tnzd and the overall definitions are extremely limiting for current day use.

Regards, Mary

Semonin Realtors 502-637-4000 502-637-4300 fax 502-471-5402 fax to email MaryMartin.Semonin.com

From: Reverman, Joe

**Sent:** Tuesday, August 11, 2015 4:15 PM

**To:** Mabry, Brian K.

**Subject:** Re: "It's not the zoning, stupid....."

> On Jul 9, 2015, at 9:11 AM, Debra Harlan <debraandted@gmail.com> wrote:

>

- > I have some thoughts on this entire subject as I was pretty much the sole navigator for TNZD for a decade plus. Living on the street a good part of my life (226 East) from 1985-2007 is a pretty good barometer.
- > The recession in 2007 really tanked some major projects underway at
- > the time. My inlaws Ken and Sheila Pyle owned and operated the iconic but always under supported Rudyard Kipling, which recently Closed (again). The desire to return to the zoning of the 1980's confounds me.
- > It did nothing then and will serve no good today.
- > The huge elephant in the room is the consistent poverty of the zip code and the geographic isolation caused by I-65 and Ninth Street, respectively, as well as the island effect of zero connectivity to the north and west, complicated by street dichotomies that bookend Oak Street and prevent the vital inter neighborhood connections needed to raise numbers in the eyes of developers. 40203 has pretty much been the kiss of death in many ways.
- > I was redlined on the sale of my own house in 2007.
- > What the neighborhood perceives as a zoning that hampers development is really a red herring being postured by a very small group intent upon going back to the days of tire stores and gas stations as "business". Some folks seem to think Landmarks will prevent the actual development of say a Thornton Oil at Fourth and Oak! They really do not understand the zoning component and that was evident last night.
- > Extending neighborhood center to my old block would be a huge error.
- > In the 80's all of the south side of the 100 block East was a bunch of houses with tacky commercial additions added on in the fifties. We actually had a "push the facades down" ceremony with the Mayor and the head of Landmarks Ann Hassett (422 W Oak, we all lived this street...), and the Underhills restored the houses to a condo complex now known as Victoria Gardens..... So not being aware of their own history kinda dooms them to repetitive failure.
- > The signage question is also rather
- > Multidimensional. I do not disagree it was tedious to explain three regulatory filters code, landmarks, TNZD.
- > However I strongly disagree with the notion that freestanding signs are in any way beneficial and no sign outside of neighborhood center should have any jnternal illumination. I chased LED readerboards all the time in corner commercial. They do not belong in a historic district period. NuLu has one lit sign. Thinking that the Preston Highway approach works is just plain regressive.
- > The exception to no freestanding signs should be institutionally

- > Mapped uses like churches and schools. The biggest problem I had over time was churches who had a freestanding sign, rendered non conforming by TNZD. They had little or no wiggle room in replacing an old sign or installing new ones. At least one church simply did it illegally. With no Landmarks staff left, so to speak, nobody noticed.
- > The truck issue is decades old and is in no small part responsible for an unsavory atmosphere that repels business and should rightly be dealt with after endless plans ober many years saying so! And I can tell you Savannah doesn't thrive on semi truck traffic, gas stations and used car lots, or ginormous lit pole signs.
- > The neighborhood is home to some truly iconic uses and personalities. Nobody has capitalized on the Ed Lee story and 610 Magnolia and that entire block are essentially forgotten and understudied. Edward would tell you in no uncertain terms that the neighborhood and the city have been totally unsupportive and that's just plain stupid! And Magnolia is also plagued by constant semi truck traffic that rightly should be entering from Seventh via Ninth.....
- > Ollie's Trolley at Third and Kentucky and Dizzy Whizz (the only drive in restaurant left I don't consider Sonic anything but a poor imitation!) are both treasures of their type. Again the neighborhood fails to regard these as anything special.
- > Old Louisville's economy has always been at the mercy of its
- > geography. As Shelby Park and the Germantown area continue to organically reinvent themselves, old Louisville could be reconnected by simply Making Oak Street two way all the way both east AND west. Shelby Park wants this as well.
- > These are not truck routes and Ninth Street should be used for what it was built for or ripped out! Okay maybe not ripped out but it's a useless divisive factor that should never have been built. It's specter in the 1960's led to the creation of the preservation district as a means of protection!
- > Seeking futuristic uses and out of the box ideas will help. C-2 will not.
- > Enough for now. I am always available to staff to walk the area and give you my thirty seven years of back story. Your staff as well as a very under informed neighborhood that is severely divided over this issue could benefit.
- > When I walked from my job as director of the information center in...... 1986...... I exited with a very long narrative about the neighborhoods failure to perceive what it was and where it wanted to go. That hasn't changed and the neighborhood is being very poorly led. IMO.
- > I also think regardless of how this ends, there should be a caveat for revisiting the decision every five years. Landmarks suffers this same fate. I tried to rewrite those guidelines long ago and 1997 is a severely dated document. But my guess is there will be no Landmarks in ten years. I do constant rehab work in the neighborhood and the magnitude of deterioration is disheartening.
- > Some blocks look worse than they did when I moved there in 1979. The neighborhood is unfortunately uber focused on minutia while many buildings remain vacant and severely deteriorated.
- > Amen for now and thanks for listening.
- > Debra
- > Sent from my iPhone

From: jabpayne <jabpayne@bellsouth.net>
Sent: Thursday, August 20, 2015 1:40 PM

**To:** Mabry, Brian K.

Cc: Mary Martin; Howard Rosenberg; James, David A

**Subject:** Re: TNZD Meeting Update

Follow Up Flag: Flag for follow up

Flag Status: Flagged

Dear Mr. Mabry,

First off, thank you for the message below.

I have a comment concerning the discussion at the last TNZD meeting. I was really surprised to see how many residential properties were included in the tentative plan to enlarge the Oak Street zoning (sorry, my control of zoning vocabulary is non-existent). It makes sense to me to extend along Oak St., but no sense at all to include residential properties on 6th, and more egregious, along Garvin Place. Garvin Place has been transformed since adoption of the TNZD. As an organizing volunteer of the Old Louisville Hidden Treasures Garden Tour, I can attest to Garvin Place being something of a "garden place" because of its residential nature. To alter that designation at this point would be regression, not progress.

Just for the record, I'm very sympathetic with business owners who want to create a more friendly business climate in Old Louisville. I also realize the devil is indeed in the details, but to change the designation of these particular residential properties will, in my view, hurt much more than help.

I look forward to the next discussion.

Regards, Judith A. Payne 1360 S. 2nd St.

**From:** "Mabry, Brian K." < Brian.Mabry@louisvilleky.gov> **To:** "Mabry, Brian K." < Brian.Mabry@louisvilleky.gov>

Sent: Tuesday, August 18, 2015 10:44 AM

Subject: TNZD Meeting Update

#### Dear TNZD Stakeholders:

If you are receiving this email, it is because you attended a neighborhood meeting at the Old Louisville Information Center in July or August regarding the Traditional Neighborhood Zoning District (TNZD) and you provided your email on the sign-in sheet.

First of all, thank you for your continued participation in this important matter. We on Staff appreciate your guidance in this project. So far, we have given you baseline information at the July meeting. At the meeting last week, we provided preliminary recommendations.

Now, Councilmember David James would like for the public conversation to continue into another neighborhood meeting, where we will present, and take comments on, refined recommendations. We anticipate this meeting taking place in early October.

We will do another postal notification to all property owners within the bounds of the TNZD as well as to first- and second-tier property owners, but we wanted you folks who are extra involved in the project to know first. This notification will include the dates, times and locations of: the third neighborhood meeting, the Land Development and Transportation Committee meeting, and the Planning Commission public hearing.

Thanks again, and please let me know if you have any additional thoughts or questions about this project.

Brian Mabry, AICP Planning Coordinator

Develop Louisville
Division of Planning & Design Services
444 S. 5th St., Suite 300
Louisville, KY 40202
Phone: (502) 574-5256

http://louisvilleky.gov/government/planning-design



444 S. 5th St., Ste. 300, 40202

brian.mabry@louisvilleky.gov

(502) 574-5256

August 11, 2015

Address (Optional): 932 5 Lets 5+

### **TNZD Neighborhood Meeting Comments**

1. What changes, if any, would you recommend to the <b>types of uses</b> that are permitted in the TNZD?
Vetringian
2. What changes, if any, would you recommend to the sign regulations in the TNZD?
* I would not like monument signs
to have the Feature to display and
electrate reader board (ETCBS).
* Also, think of the Fact that Streets may soon
3. What changes, if any, would not recommend to the boundaries of the Neighborhood Center
in the INZD? (See other side)
PIL SUSTINE STEELS
toll owners; occupants of the proposed
Sentinents Less then areadold
a night
TE & When this gets to the IC; please set hearing a Memorial had
4. Do you have any additional comments? (Please attach additional sheets if necessary.)
Inventory Structures into a summery table
with detail for use & Cups, eter
For more information, or to submit your
comments electronically, please contact:  Brian Mabry, Planning Coordinator  Name (Optional):

Marketing Materials Graphic Design Photography

maiory, Diriani na	
From:	Scott Gilbertson <scott@scottgilbertson.com></scott@scottgilbertson.com>
Sent:	Monday, July 13, 2015 11:00 AM
To:	Mabry, Brian K.
Subject:	TNZD Community Meeting Comments, July 8th meeting
Hello Mr. Mabry ~ I at	tended the July 8th meeting at the Old Louisville Information Center in Central Park and I would like to submit my comments.
1. What changes, if an I endorse the OLNC's I	ly, would you recommend to the types of uses that are permitted in the TNZD? list of permitted uses.
_	y, would you recommend to the sign regulations in the TNZD?
I endorse bringing the	sign regulations up-to-date and allowing for modern signage. However, I do not want to see any more billboards in the TNZD.
3. What changes, if an	y, would you recommend to the boundaries of the Neighborhood Center in the TNZD?
Garvin on the south si	orse any change to the zoning of the south side of Oak between Garvin and 6th and also to include the three houses just to the east of de. I would like those properties to remain residences. Second, I would like to see how the changes to the properties that front Oak St. properties behind/adjacent to them (do those properties then become transitional?).
4. Do you have any ad	ditional comments?
In the meeting many p	people preference their comments with how long they've lived in Old Louisville and, in some instances, how they were involved in planning ears past. I hope that everyone's opinion is given the same weight, measured only by the thoughtfulness of the opinion and not by how
Thanks,	
scott	
Soott Cilbortson	
Scott Gilbertson	

#### **Book Design**

#### 502.491.1002

scott@scottgilbertson.com

http://cp.mcafee.com/d/avndzhJ5xBMsqejhO-evdTdIzDTzhOVuVJAs-

Ygen6bCShPXNEVsKCrhKgen6mnC4Tzp2cJxOKA8BwkvlKl3czP aBK8RcCPWJOEpAuvVkJN6FASU-CwPHX nVZyZTDTeLsKyMyDOdXL3D4n-

EyCJtdmWafaxVZicHs3jq9JcTvAXTLuZXTKrKratiRpP8Of8v6taMVsTiRpP1lblDcz8YxYpQH3BPqoWVEVdwA60i76y0iGGGT2kONEw6 -sE4jh09lll-

4W06q808rfb6y1WpcQga\_YVg8CS3hOrmao1

http://cp.mcafee.com/d/FZsSd39J5xBMsqejhO-evdTdIzDTzhOVuVJAs-

Ygen6bCShPXNEVsKCrhKgen6mnC4Tzp2cJxOKA8BwkvlKl3czP aBK8RcCPWJOEpAuvVkJN6FASU-CwPHX nVZyZTDTeLsKyMyDOdXL3D4n-

EyCJtdmWafaxVZicHs3jqpJcTvAXTLuZXTKrKrasva1nQ9gVv9gOBGPChAug-cWlwrFqIVwGBGPChAug-

cWlxOVJctsQsCMi3093zh09lllrxapoQg3v ek29Ew4GGG 2t03d404dDBzh0ZcCq85v-sE4jr1EVdEQbt9I-DRKM0

instagram.com/scottgilbertson617/

Good evening. My name is Shawn Fields Williams and I am the Executive Director of the Old Louisville Neighborhood Council. But today I am speaking as a resident of Belgravia Court in Old Louisville for the past ten years.

I would like to address the goals of expanding the C-2 uses into the Neighborhood Center and Transition TNZD zones.

By all accounts, the Old Louisville residential neighborhood is a tremendous asset to the City of Louisville. We have strong invested neighborhoods. Our great Victorian townhouses and mansions are the urban jewels of this city. We have the economic strength and vitality of the University of Louisville and Spalding University and now Simmons College bordering us on the north and south. We have the finest outdoor art show in America with the St. James Court Art Show on our doorsteps each October, the Kentucky Shakespeare Festival each summer, the Garvin Gate Blues Festival, and other community events, all which add vibrancy. And, we are privileged to have at our heart, Central Park, part of the Olmsted Conservancy, that is an urban oasis adding to our quality of life.

Many of my neighbors, as well as ourselves, have invested a great deal of resources, time and talent to restoring these homes and the landscapes around it. We value this place. But we understand the importance of economic vitality around the edges. The Oak Street Corridor needs a concerted effort to aid its improvement. Expansion of the C-2 uses that welcomes a mix of uses and creates a perception supportive of business is an important part of that effort. As other cities around the country in historic areas, such as Alexandria, VA, Savanah, Baltimore, and Brooklyn have found, when a creative economic force is allowed to take shape in an urban area, revitalization occurs. Young families and young professionals are drawn to such residential areas and the economics strengthen.

My message is change is needed to tap potential. Those changes must be mindful and respectful of the residential component, but nimble enough to allow the potential to unfold.

From: Kot

To: <u>Mabry, Brian K.</u>

Subject: TNZD Area of Old Louisville

**Date:** Monday, December 28, 2015 3:54:10 PM

#### Brian,

I own the property on 1230 South 3<sup>rd</sup> Street.

I do support this proposals as put forth in the post card that I received. Please move forward with this.

Thanks,

Kofi Frempong

1 & CProperty Management Inc.

1207 Durrett Lane

Louisville, KY 40213

Phone: 502-375-3701 Fax: 502-375-3703

Email: kofi@martinconc.com

o Expan John Oak
Mabry, Brian K. C2 for Conten - 100113 Touch base
From:  Mabry, Brian K.  Sent:  Monday, November 09, 2015 1:04 PM  'oldloumary'  Subject:  RE: Old Louisville's review of TNZD zoning
We can give you our projected timeline. There are some spots on the map that may not have the optimum designations as far as mapped uses. We could talk about those and you could give your thoughts. This is outside of the direction of the resolution but we can still talk about them.  You can come here to the 3 <sup>rd</sup> floor like last time.  Brian Mabry  Gard Gight  Really Dec.
From: oldloumary [mailto:oldloumary@aol.com] Sent: Monday, November 09, 2015 12:42 PM To: Mabry, Brian K. Subject: RE: Old Louisville's review of TNZD zoning  Works for us. At your offices? Any new items we should discuss?
Works for us At your offices? Any new items at 111:
Works for us. At your offices? Any new items we should discuss?  The There cave oute
Sent from my Verizon Wireless 4G LTE smartphone  Townsm  Towns
From: "Mabry, Brian K." < Brian. Mabry@louisvilleky.gov > Date: 11/09/2015 12:18 PM (GMT-05:00)
To: OldLouMary@aol.com, "Liu, Emily" < emily.liu@louisvilleky.gov> Cc: hrosenberg@twc.com, owne@prestonthomasproperties.com, email leahs@gmail.com, "Haberman, Joseph
L \Joseph.Haberman(a) ouisvilleky gov>
Subject: RE: Old Louisville's review of TNZD zoning  Match def of main  Thirty close  Thirty will main
How would this Friday at 2 work? The work?
Brian Mabry  Brian Mabry  Lynn 15t for Institution
Brian Mabry  Kore House  Kore Market
Kore XOOZ - Office
From: OldLouMary@aol.com [mailto:OldLouMary@aol.com]  Sent: Thursday, November 05, 2015 9:30 AM  To: Liu, Emily; Mabry, Brian K.  Cc: hrosenberg@twc.com: owne@prestonthomasproperties.com: omail leabs@gmail.com
Subject: Old Louisville's review of TNZD zoning
From: OldLouMary@aol.com [mailto:OldLouMary@aol.com]  Sent: Thursday, November 05, 2015 9:30 AM  To: Liu, Emily; Mabry, Brian K.  Cc: hrosenberg@twc.com; owne@prestonthomasproperties.com; email.leahs@gmail.com  Subject: Old Louisville's review of TNZD zoning  Are other things in Docker Main Do

Following our earlier community meeting and appointments, we would like to schedule a time to get with you to discuss the current plans and schedules for further actions on the recommendations of the Old Louisville Neighborhood Council and the request from Councilman James. If there are some items that we may assist in researching, we are certainly available most any time. Let us know your schedule opening. Best, Mary

Internal Meeting Semonin Realtors 502-637-4000 502-637-4300 fax 502-471-5402 fax to email MaryMartin.Semonin.com Sent Signs IST to Mary Dec. 9th Sen out - Lav. (-2 Boast Inst Use broader Rec- Passed by Comei Signs C-2 minus outdoor ent. for Neigh-Transp. UP for -

Andrew, Howard, Mary

From: Debra Harlan <debraandted@gmail.com>

Sent: Tuesday, January 12, 2016 3:59 PM

**To:** Mabry, Brian K. **Subject:** Tonight's meeting

Um, I heard about it second or third hand. Perhaps I missed something. I assume I can submit comments anyway? I am not clear on where things rest in terms of signage and the C-2 IMO wrongheaded approach, but. I think I did make it clear the pitfalls of wanton freestanding signage, which should remain UN permittable with certain exceptions, like churches and schools. Historic yards littered with illuminated CVS style signs is a huge mistake for a historic district. Like semi trucks.

Please advise.

Debra

Sent from my iPad

From: Herb Fink <herbfink@bellsouth.net>
Sent: Thursday, August 06, 2015 4:57 PM

To: Mabry, Brian K.
Cc: James, David A

**Subject:** Traditional Neighborhood Zoning District Map Changes

6 August 2015

Mr. Brian Mabry, Case Worker Louisville Metro Planning and Design Services 444 South Fifth Street – Third Floor Louisville, Kentucky 40202

Re: Traditional Neighborhood Zoning District Map Changes Regarding:

- (A) Signage
- (B) Permitted Uses
- (C) Neighborhood Center Boundary
- (D) Corner Commercial
- (E) Party Houses
- (F) Fraternities and Sororities

Hello, Mr. Mabry.

Approximately thirteen years ago I participated as a member of the special committee which undertook formulation of the TNZD within Old Louisville, which was specifically created to protect our neighborhood.

In regard to proposed changes being considered, I offer the following:

### A. Regulations Related to Signage

In that the TNZD is within the Old Louisville Preservation District (Landmarks), the Landmarks guidelines should prevail.

### B. Evaluate the Permitted Uses

The neighborhood center commercial core is not a large area, and we have always desired uses which will serve our neighborhood.

Automotive uses such as used car sales lots, gas stations, rental car facilities, parking lots, auto repair shops, and care wash facilities take up a lot of room and are certainly not what we need in a pedestrian-oriented neighborhood center.

All automotive-related uses should not be included in the neighborhood center.

### C. Neighborhood Center Boundary

Before we start extending the neighborhood center boundary, let's bring existing facilities within the neighborhood center up to code, redevelop the neighborhood center properly as a pedestrian-oriented neighborhood center, and make the neighborhood center an inviting area. Presently that isn't the case.

Also, no present residential areas should be included in the neighborhood center.

### D. Corner Commercial

Changes to corner commercial areas should not occur. Also, uses which provide liquor and beer sales should not be allowed.

### E. Party Houses

Bed and breakfast facilities should not become party houses, which destroy the neighborhood's fabric.

### F. Fraternity and Sorority Houses

Fraternities and sororities should not be permitted within our neighborhood. Over many years in the past, fraternities and sororities did exist within Old Louisville and were a problem. Fraternities and sororities are now located on the Belknap Campus, which is where UofL provided facilities for them.

If you should have any questions or concerns with regard to my comments, please contact me at your convenience.

Yours,

Herb Fink 1701 South Third Street Louisville, Kentucky 40208

Phone: 502-636-5595 (cell) Email: <u>HerbFink@bellsouth.net</u>

HF/dw

cc: Councilman David James

From: Michael Parets <Alex@paretsinvest.com>

Sent: Tuesday, January 12, 2016 5:58 PM

**To:** Mabry, Brian K.

**Cc:** hrosenberg@twc.com

**Subject:** Zoning meeting

Hi Brian,

Unfortunately my trip back from New York is taking a bit longer than expected, so I will not be able to make tonight's zoning meeting. However, as a property/business owner and member of the community, I would like to express my support for both the proposed map changes along oak street and the permitted uses changes to C2.

Thanks, Alex

Sent from my iPhone