Neighborhood Meeting – January 27, 2016 Land Development & Transportation Committee - March 24, 2016 Louisville Metro Planning Commission – April 21, 2016

DOCKET NO. 16ZONE1003 ZONE CHANGE FROM R-4 TO C-2 ON THE REAR PORTION OF THE SITE AND A DETAILED DISTRICT DEVELOPMENT PLAN TO ALLOW A NEW CAR WASH ON PROPERTY ALREADY MOSTLY ZONED FOR SAME ON PROPERTY LOCATED AT 9500 DIXIE HIGHWAY



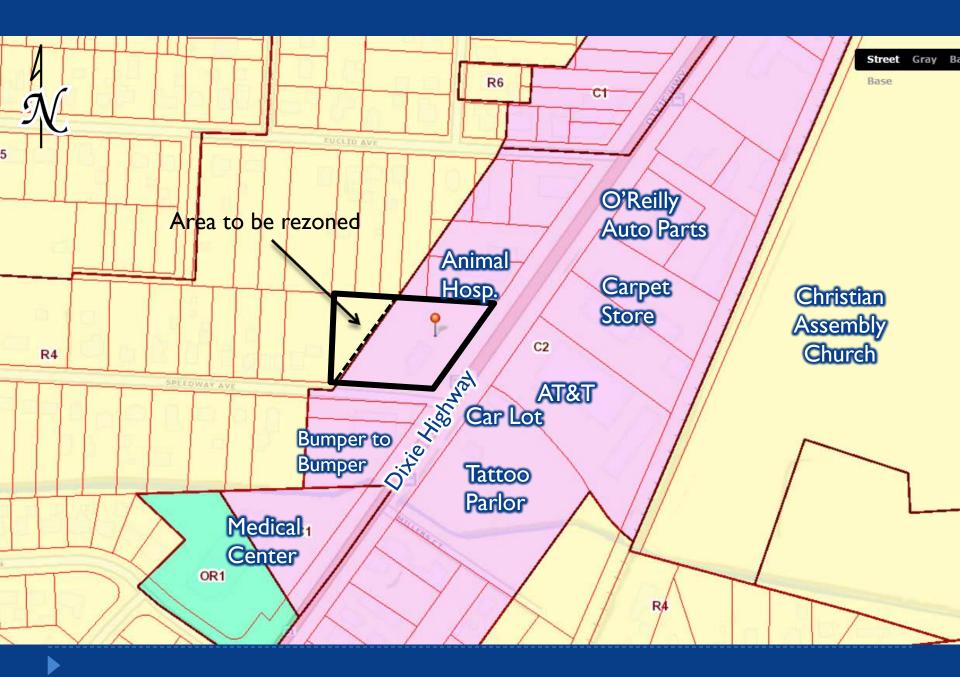
ATTORNEYS: BARDENWERPER TALBOTT & ROBERTS, PLLC

LAND PLANNERS, LANDSCAPE ARCHITECTS & ENGINEERS: LAND DESIGN & DEVELOPMENT, INC.

INDEX

- 1. LOJIC Zoning Map
- 2. Aerial photographs of the site and surrounding area
- 3. Ground level photographs of the site and surrounding area
- 4. Neighborhood Meeting notice list map, letter to neighbor inviting them the meeting and summary of meeting
- 5. Development Plan
- 6. Building elevations
- 7. Statement of Compliance filed with the original zone change application with all applicable Guidelines and Policies of the Cornerstone 2020 Comprehensive Plan
- 8. Proposed findings of fact pertaining to compliance with the Comprehensive Plan

TAB 1 LOJIC ZONING MAP



TAB 2 AERIAL PHOTOGRAPH OF THE SITE AND SURROUNDING AREA



TAB 3 GROUND LEVEL PHOTOGRAPHS OF THE SITE AND SURROUNDING AREA



View of Dixie Highway looking north. Site is to the left.



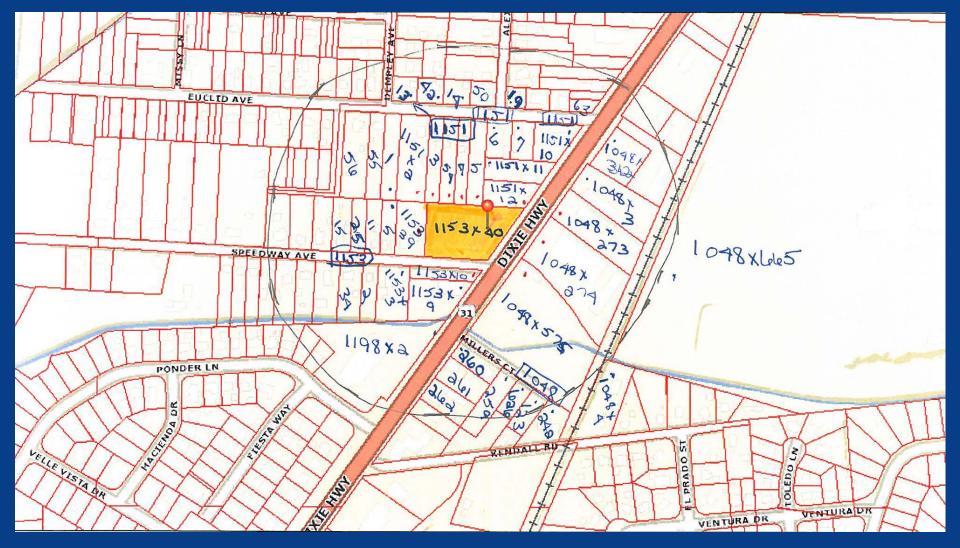
View of the existing Dogs & Suds Car Wash from Dixie Highway.



View of Dixie Highway looking south. Site is to the right.

TAB 4 NEIGHBORHOOD MEETING NOTICE LIST MAP, LETTER TO NEIGHBOR INVITING THEM THE MEETING AND SUMMARY OF MEETING

Neighborhood meeting notice list map, wherein 52 neighbors were invited



BLUE IGUANA CAR WASH 1640 E. Sunshine Street Springfield, MO 65804 Phone: (317) 912-3504

January 13, 2016

Dear Neighbor,

RE: Proposed change in zoning from R-4 to C-2 on the rear portion of the existing Dogs n Suds Car Wash, with the front portion to remain C-2, and detailed district development plan to allow a Blue Iguana Car Wash on approximately 1.5 +/- acres located 9500 Dixie Highway

We are writing to invite you to a meeting we have scheduled to present neighbors with our rezoning and detailed district development plan to allow a Blue Iguana Car Wash at the existing Dogs n Suds Car Wash located as above.

Accordingly, we have filed a plan for pre-application review on Monday, January 11th with the Division of Planning and Design Services (DPDS) that we would like to show and explain to neighbors so that we might hear what thoughts, issues and perhaps even concerns you may have. The DPDS case number is 16ZONE1003 and the case manager is Chris Brown (574-8219).

In that regard, a meeting will be held on Wednesday, January 27th at 6:30 p.m. at The Louisville Southwest Regional Library in the *Activity Room* located at 9725 Dixie Highway.

If you cannot attend the meeting but have questions or concerns, please call me, my attorney Bill Bardenwerper at 426-6688, or my land planning and engineering firm representatives Kevin Young or Ann Richard at 426-9374.

We look forward to seeing you.

Sincerely,

like Matthewa

Mike Matthews

cc: Hon. Cindi Fowler, Councilwoman, District 14
Chris Brown, case manager with Division of Planning & Design Services
Bill Bardenwerper & Nick Pregliasco, attorneys with Bardenwerper, Talbott & Roberts PLLC
Kevin Young & Ann Richard, land planners with Land Design & Development, Inc.

E:\CLIENT FOLDER\Blue Iguana Car Wash\9500 Dixie Highway\Neigh Mtg\Neigh Letter 01 08 16.doc AMC Rev. 1/13/2016 2:51 PM

Neighborhood Meetings Summary

Neighborhood meeting was called to order by Nick Pregliasco, attorney for the applicant, Blue Iguana, at the Southwest Louisville Free Public Library on Wednesday, January 27th at 6:30 pm. Also attending were Ann Richard, land planner with Land Design & Development, Inc., and the applicant representative, Mike Matthews and Greg with Blue Iguana Car Wash.

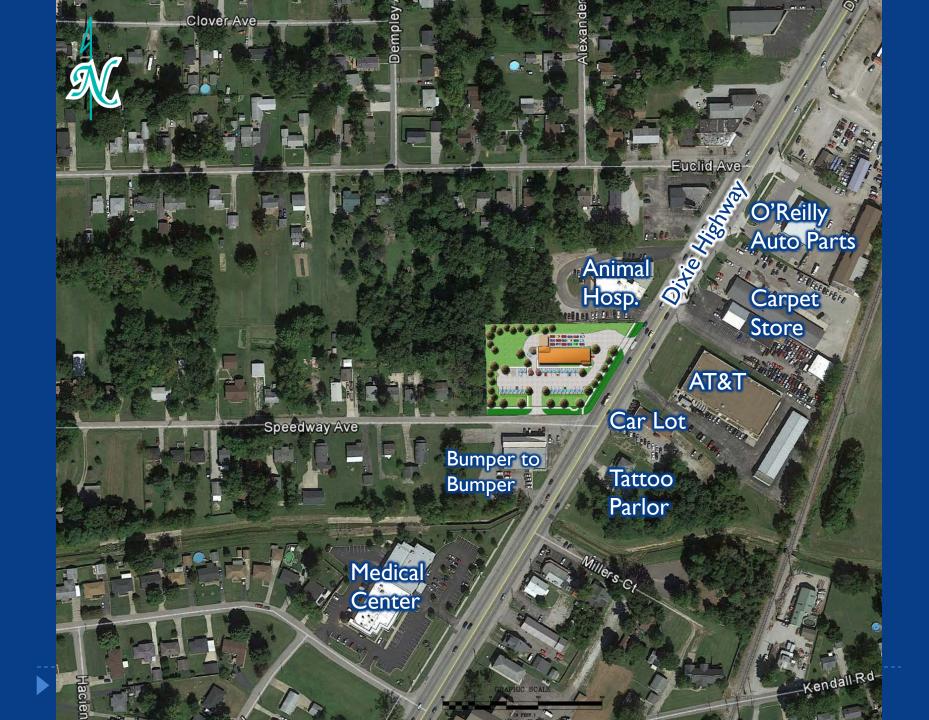
Mr. Pregliasco showed a PowerPoint presentation which included aerial photographs of the area, close up and farther out, the site plan (also superimposed on aerial views), LOJIC zoning map, renderings of the proposed car wash building, and a video of the anticipated car wash and its operation. In attendance were multiple representatives of the residential property to the rear of the site and their real estate broker. Mr. Pregliasco answered questions as to the rezoning process, the development plan and the area of the rezoning and the differences in the proposed car wash and the current older car wash. Ann Richards answered questions as to screening and buffering, the layout and the reason for the development plan design. The neighbors had questions as to the Blue Iguana car wash and Mike and Greg answered these questions explaining the fact that the car wash will not be 24 hours and will only be operational when the on-site attendants/employees are there to operate the business. One of the main complaints of the current operation is its 24 hour nature and the late night use. Other times, when attendants/employees are not on the site, it will be blocked off from use. Questions as to the noise from the blower located at the front along Dixie Highway were answered as well as location and use of the vacuums on the property. No opposition to the project or the design were expressed by the neighbors.

Respectfully submitted,

Nicholas R. Pregliasco Bardenwerper, Talbott & Roberts, PLLC Building Industry Association of Greater Louisville Building 1000 N. Hurstbourne Parkway, 2nd Floor Louisville, KY 40223 (502) 426-6688

e:\client folder\blue iguana car wash\9500 dixie highway\neigh mtg\neighborhood meeting summary.doc

TAB 5 COLOR DEVELOPMENT PLAN








TAB 6 BUILDING ELEVATION





















TAB 7 STATEMENT OF COMPLIANCE FILED WITH THE ORIGINAL ZONE CHANGE APPLICATION WITH ALL APPLICABLE GUIDELINES AND POLICIES OF THE CORNERSTONE 2020 COMPREHENSIVE PLAN

BARDENWERPER, TALBOTT & ROBERTS, PLLC

— ATTORNEYS AT LAW —

Building Industry Association of Greater Louisville Bldg • 1000 N. Hurstbourne Parkway • Second Floor • Louisville, Kentucky 40223 (502) 426-6688 • <u>www.Bardlaw.net</u>

<u>STATEMENT OF COMPLIANCE WITH ALL APPLICABLE GUIDELINES AND</u> <u>POLICIES OF THE CORNERSTONE 2020 COMPREHENSIVE PLAN</u>

Applicant:	Blue Iguana Car Wash
Owner:	GESJ, Inc.
Location:	9500 Dixie Highway
Proposed Use:	Car Wash
Engineers, Land Planners and Landscape Architects:	Land Design & Development Inc.
Request:	Change in Zoning from R-4 to C-2

SUMMARY STATEMENT

The applicant proposes to redevelop the subject property for a new state of the art automatic car wash. The subject property is currently a dated Dogs and Suds self-service car wash. The site fronts Dixie Highway on the east and Speedway Avenue on the South. The majority of the property is already zoned C-2, with just the rear portion remaining R-4, being the subject of the current zoning application. The north side is also currently C-2 and used as an animal hospital. The property to the south is a Bumper to Bumper car sales business. Only a very slight portion of the building and drive aisle is to be located in the R-4 portion of the subject site, such that a significant buffer to the residential properties to the west and northwest will remain. Additional landscaping will also be provided to provide further screening and buffering. While the current car wash is open 24 hours a day, the proposed car wash will have attendants on duty at all times during operation and will chain off the property when the business in not in operation. At the neighborhood meeting and LD&T, there was no opposition and in fact neighbors seemed to support the new building and the scaled back hours of operation.

GUIDELINE 1 – COMMUNITY FORM/SUBURBAN MARKETPLACE

The proposed car wash complies with the intent of Guideline 1 because the property is located in the Suburban Marketplace Corridor, will be reutilizing an already developed site with almost the same use currently, will have access directly to Dixie Highway and Speedway Avenue to the south, will address its potential impacts on the residential area to the west and northwest, will otherwise present a reinvestment in this established Suburban Marketplace Corridor.

GUIDELINE 2: CENTERS

The proposed car wash complies with the intent of Guideline 2 and specifically with Policies 2, 3, 4, 5, 12, 13, 14, and 15 thereof. The proposed development will be a new automatic car wash building in largely the same location as the current existing car wash. This compact style development is exactly what is called for by Guideline 2. The proposed development also will adequately screen the area where single-family homes adjoin the western and northwestern portion of the subject property. The blowers to dry cars is located at the front of the property which is the furthest point from the residential properties and closest to the busy Dixie Highway. The proposed application will provide an access easement to the property to the North to provide shared access in the event that property is redeveloped is served by all necessary utilities. The new operation will have hours of operation limitation and reduce the current disruption from a 24 hour self-service car wash.

GUIDELINE 3: COMPATIBILITY

The proposed car wash complies with the intent of Guideline 3 and specifically with Policies 1, 2, 4, 5, 6, 7, 8, 9, 12, 21, 22, 23 and 24 thereof. Dixie Highway is a well-established Suburban Marketplace Corridor with many car washes, including the currently existing car wash on the site, and other large and varied commercial uses. New commercial developments along Dixie Highway as a consequence of the new Development Code and Comprehensive Plan guidance are transforming the area, and the proposed car wash building will be an attractive addition to the area. In addition, the proposed car wash is designed to minimize any noise disruptions, along with good screening and buffering.

GUIDELINE 4 AND 5, OPEN SPACE AND NATURAL AREAS IN SCENIC AND HISTORIC RESOURCES

The proposed car wash complies with the intent of Guideline 4 in that it will preserve the rear of the current subject site including significant green space area which will be maintained by the applicant. Guideline 5 does not apply to the subject property because there is neither an historic nor natural resource.

GUIDELINE 6 – ECONOMIC GROWTH AND SUSTAINABILITY

The proposed car wash complies with the intent of Guideline 6 and specifically with Policies 3, 5, and 6 thereof. The proposed car wash involves a reuse of an existing 24-hour self-service car wash along Dixie Highway that is in disrepair. The subject property is located within the Suburban Marketplace Corridor and is adjoining to the north and south by other commercial uses. Only a small portion of the developed area is being rezoned. The remainder is already properly zoned C-2. This redevelopment of an existing site within the Suburban Marketplace Corridor is exactly what Guideline 6 calls for.

GUIDELINE 7 – CIRCULATION

The proposed car wash complies with Guideline 7 and specifically with Policies 1, 2, 6, 9, 10 and 13 thereof. The proposed car wash will not require the extension of any streets or utilities and will utilize the currently existing curb cuts on Dixie Highway and Speedway Avenue. In addition, an access easement to the property to the North will be provided for use in the event

that property is ever redeveloped. The proposed development will dedicate right-of-way as required by Louisville Metro Public Works and will otherwise comply with the Land Development Code concerning internal access and circulation.

GUIDELINE 8 – TRANSPORTATION FACILITY DESIGN

Because no new roads are part of this application, Guideline 8 is not applicable.

GUIDELINE 9 – BICYCLE, PEDESTRIAN AND TRANSIT

The proposed car wash complies with the intent of Guideline 9 and specifically with Policies 1 and 2 thereof. Although few people visit automobile car washes on foot or by bicycle, the proposed development will provide sidewalks, as required by the Land Development Code to accommodate pedestrians and cyclists who may visit the site or pass by the site along Dixie Highway.

GUIDELINE 10 – FLOODING AND STORMWATER

The proposed car wash complies with the intent of this Guideline and specifically with Policies 7, 10 and 11 thereof, because the overall impervious surface on the site will decrease from its current condition. Further, the development plan will manage stormwater in such a way as to prevent adverse impacts on surrounding properties from stormwater runoff. The applicant has taken drainage into account in designing the drainage system on the subject property and must obtain approval from the Metropolitan Sewer District prior to construction.

GUIDELINE 11 – WATER QUALITY

Because the proposed car wash is not adjacent to any streams and will be putting its drainage into the public system, this Guideline does not apply.

GUIDELINE 12 – AIR QUALITY

The proposed car wash complies with the intent of Guideline 12 and specifically with Policies 1, 5, 6 and 8 thereof, because it is located at an existing car wash location and will be predominantly the same use. The proposed car wash use is not a destination use, but one customers stop in on their way to or from other locations which is why being located on a busy road is important. The proposed development will also utilize the current existing curb cuts thus not increasing idling traffic from a new configuration.

GUIDELINE 13 – LANDSCAPE CHARACTER

The proposed car wash complies with Guideline 13 and specifically with Policies 1, 2, 4, 5 and 6 thereof because the applicant will meet or exceed the requirements of the Land Development Code, utilizing native plant species as recommended by the Code and as will be detailed as the application makes it way through the planning process.

GUIDELINE 14 – INFRASTRUCTURE

The proposed car wash complies with the intent of Guideline 14 and specifically with Policies 2, 3, and 4 thereof in that the car wash equipment will be state of the art using less water than prior equipment models. The property is already a car wash such that it is already producing similar utility service demands, and will connect to existing sewer, electric, phone, cable, gas and other utilities connections.

For all the reasons listed above, the application complies with the listed and all other relevant and applicable guidelines of the Cornerstone 2020 Comprehensive Plan and should be approved.

Respectfully submitted,

BARDENWERPER, TALBOTT & ROBERTS, PLLC 1000 N. Hurstbourne Parkway, Second Floor Louisville, KY 40223

e:\client folder\blue iguana car wash\9500 dixie highway\applicaiton\comp statement.doc

TAB 8 PROPOSED FINDINGS OF FACT PERTAINING TO COMPLIANCE WITH THE COMPREHENSIVE PLAN

BARDENWERPER, TALBOTT & ROBERTS, PLLC

ATTORNEYS AT LAW — Building Industry Association of Greater Louisville Bldg • 1000 N. Hurstbourne Parkway • Second Floor • Louisville, Kentucky 40223 (502) 426-6688 • www.Bardlaw.net

PROPOSED FINDINGS OF FACT REGARDING COMPLIACE WITH ALL APPLICABLE GUIDELINES AND POLICIES OF THE CORNERSTONE2020 COMPREHENSIVE PLAN

Applicant:	Blue Iguana Car Wash
Owner:	GESJ, Inc.
Location:	9500 Dixie Highway
Proposed Use:	Car Wash
Engineers, Land Planners and Landscape Architects:	Land Design & Development Inc.
Request:	Change in Zoning from R-4 to C-2

The Louisville Metro Planning Commission, having heard testimony before its Land Development & Transportation Committee, in the Public Hearing held on April 21, 2016 and having reviewed evidence presented by the applicant and the staff's analysis of the application, make the following findings:

SUMMARY STATEMENT

WHEREAS, the applicant proposes to redevelop the subject property for a new state of the art automatic car wash; the subject property is currently a dated Dogs and Suds self-service car wash; the site fronts Dixie Highway on the east and Speedway Avenue on the South; the majority of the property is already zoned C-2, with just the rear portion remaining R-4, being the subject of the current zoning application; the north side is also currently C-2 and used as an animal hospital and the property to the south is a Bumper to Bumper car sales business; and only a very slight portion of the building and drive aisle is to be located in the R-4 portion of the subject site, such that a significant buffer to the residential properties to the west and northwest will remain; additional landscaping will also be provided to provide further screening and buffering; while the current car wash is open 24 hours a day, the proposed car wash will have attendants on duty at all times during operation and will chain off the property when the business in not in operation; at the neighborhood meeting and LD&T, there was no opposition and in fact neighbors seemed to support the new building and the scaled back hours of operation; and

GUIDELINE 1 – COMMUNITY FORM/SUBURBAN MARKETPLACE

WHEREAS, the proposed car wash complies with the intent of Guideline 1 because the property is located in the Suburban Marketplace Corridor, will be reutilizing an already developed site with almost the same use currently, will have access directly to Dixie Highway and Speedway

Avenue to the south, will address its potential impacts on the residential area to the west and northwest, will otherwise present a reinvestment in this established Suburban Marketplace Corridor; and

GUIDELINE 2: CENTERS

WHEREAS, the proposed car wash complies with the intent of Guideline 2 and specifically with Policies 2, 3, 4, 5, 12, 13, 14, and 15 because the proposed development will be a new automatic car wash building in largely the same location as the current existing car wash; this compact style development is exactly what is called for by Guideline 2; the proposed development also will adequately screen the area where single-family homes adjoin the western and northwestern portion of the subject property; the blowers to dry cars is located at the front of the property which is the furthest point from the residential properties and closest to the busy Dixie Highway; the proposed application will provide an access easement to the property to the North to provide shared access in the event that property is redeveloped is served by all necessary utilities; the new operation will have hours of operation limitation and reduce the current disruption from a 24 hour self-service car wash; and

GUIDELINE 3: COMPATIBILITY

WHEREAS, the proposed car wash complies with the intent of Guideline 3 and specifically with Policies 1, 2, 4, 5, 6, 7, 8, 9, 12, 21, 22, 23 and 24 thereof because Dixie Highway is a wellestablished Suburban Marketplace Corridor with many car washes, including the currently existing car wash on the site, and other large and varied commercial uses; new commercial developments along Dixie Highway as a consequence of the new Development Code and Comprehensive Plan guidance are transforming the area, and the proposed car wash building will be an attractive addition to the area; in addition, the proposed car wash is designed to minimize any noise disruptions, along with good screening and buffering; and

<u>GUIDELINE 4 AND 5, OPEN SPACE AND NATURAL AREAS IN</u> <u>SCENIC AND HISTORIC RESOURCES</u>

WHEREAS, the proposed car wash complies with the intent of Guideline 4 in that it will preserve the rear of the current subject site including significant green space area which will be maintained by the applicant; and Guideline 5 does not apply to the subject property because there is neither an historic nor natural resource; and

<u>GUIDELINE 6 – ECONOMIC GROWTH AND SUSTAINABILITY</u>

WHEREAS, the proposed car wash complies with the intent of Guideline 6 and specifically with Policies 3, 5, and 6 thereof because the proposed car wash involves a reuse of an existing 24-hour self-service car wash along Dixie Highway that is in disrepair; the subject property is located within the Suburban Marketplace Corridor and is adjoining to the north and south by other commercial uses; only a small portion of the developed area is being rezoned and the remainder is already properly zoned C-2; this redevelopment of an existing site within the Suburban Marketplace Corridor is exactly what Guideline 6 calls for; and

GUIDELINE 7 – CIRCULATION

WHEREAS, the proposed car wash complies with Guideline 7 and specifically with Policies 1, 2, 6, 9, 10 and 13 thereof; the proposed car wash will not require the extension of any streets or utilities and will utilize the currently existing curb cuts on Dixie Highway and Speedway Avenue; an access easement to the property to the North will be provided for use in the event that property is ever redeveloped; the proposed development will dedicate right-of-way as required by Louisville Metro Public Works and will otherwise comply with the Land Development Code concerning internal access and circulation; and

GUIDELINE 8 – TRANSPORTATION FACILITY DESIGN

WHEREAS, no new roads will part of this application, Guideline 8 is not applicable; and

GUIDELINE 9 – BICYCLE, PEDESTRIAN AND TRANSIT

WHEREAS, the proposed car wash complies with the intent of Guideline 9 and specifically with Policies 1 and 2 thereof because although few people visit automobile car washes on foot or by bicycle, the proposed development will provide sidewalks, as required by the Land Development Code to accommodate pedestrians and cyclists who may visit the site or pass by the site along Dixie Highway; and

GUIDELINE 10 – FLOODING AND STORMWATER

WHEREAS, the proposed car wash complies with the intent of this Guideline and specifically with Policies 7, 10 and 11 thereof, because the overall impervious surface on the site will decrease from its current condition; the development plan will manage stormwater in such a way as to prevent adverse impacts on surrounding properties from stormwater runoff; the applicant has taken drainage into account in designing the drainage system on the subject property and must obtain approval from the Metropolitan Sewer District prior to construction; and

GUIDELINE 11 – WATER QUALITY

WHEREAS, the proposed car wash is not adjacent to any streams and will be putting its drainage into the public system, this Guideline does not apply; and

GUIDELINE 12 – AIR QUALITY

WHEREAS, the proposed car wash complies with the intent of Guideline 12 and specifically with Policies 1, 5, 6 and 8 thereof, because it is located at an existing car wash location and will be predominantly the same use; the proposed car wash use is not a destination use, but one customers stop in on their way to or from other locations which is why being located on a busy road is important; the proposed development will also utilize the current existing curb cuts thus not increasing idling traffic from a new configuration; and

GUIDELINE 13 – LANDSCAPE CHARACTER

WHEREAS, the proposed car wash complies with Guideline 13 and specifically with Policies 1, 2, 4, 5 and 6 thereof because the applicant will meet or exceed the requirements of the Land

Development Code, utilizing native plant species as recommended by the Code and as will be detailed as the application makes it way through the planning process; and

GUIDELINE 14 – INFRASTRUCTURE

WHEREAS, the proposed car wash complies with Guideline 13 and specifically with Policies 1, 2, 4, 5 and 6 thereof because the applicant will meet or exceed the requirements of the Land Development Code, utilizing native plant species as recommended by the Code and as will be detailed as the application makes it way through the planning process; and

* * * * * *

WHEREAS, for all the reasons explained at LD&T and the Planning Commission public hearing and also in the public hearing exhibit books on the approved detailed district development plan, this application also complies with all other applicable Guidelines and Policies of the Cornerstone 2020 Comprehensive Plan;

NOW, THEREFORE, the Louisville Metro Planning Commission hereby recommends to the Louisville Metro Council that it rezone the subject property from R-4 to C-2 and approves the Detailed District Development Plan.