Case #s 15AREA1001 / 15AMEND1001 TNZD Map and Text Amendment





Planning/Zoning, Land Design & Development

Brian Mabry, AICP, Planning Coordinator May 17, 2016

Request

- Area-wide <u>TNZD map change</u> for multiple properties within the Old Louisville / Limerick Traditional Neighborhood Zoning District (TNZD)
- Text amendment for Chapter 1, General Provisions; Chapter 2, Zoning Districts; Appendix 2B, TNZD Land Use And Design Standards; and for Chapter 8, Sign Regulations, of the Land Development Code

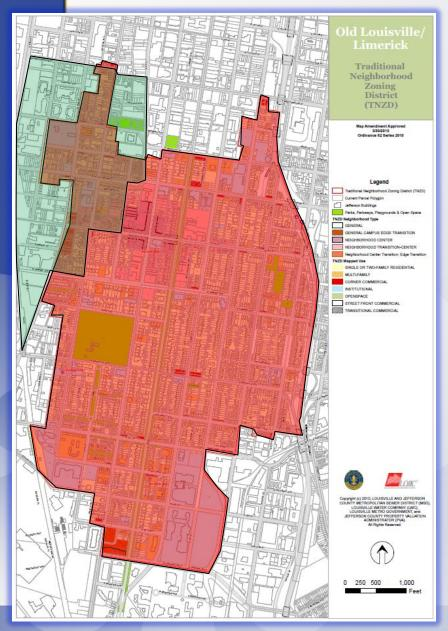


Case Summary

- Resolution 040-2015 April 2015
 - Map Extend neighborhood center?
 - Uses Allow additional commercial uses?
 - Signs Clear up confusion and allow additional?
- Neighborhood Meetings
 - July 8, August 11, January 12
 - 50-75 attendees at each meeting
 - Inform stakeholders on the current status of TNZD regs;
 - Provide preliminary recommendations; and
 - Provide a forum for stakeholders to educate Staff

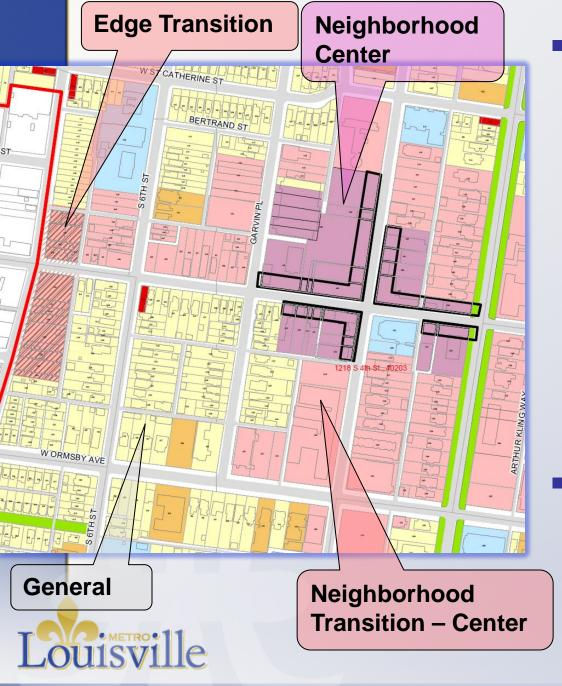


Old Louisville / Limerick TNZD

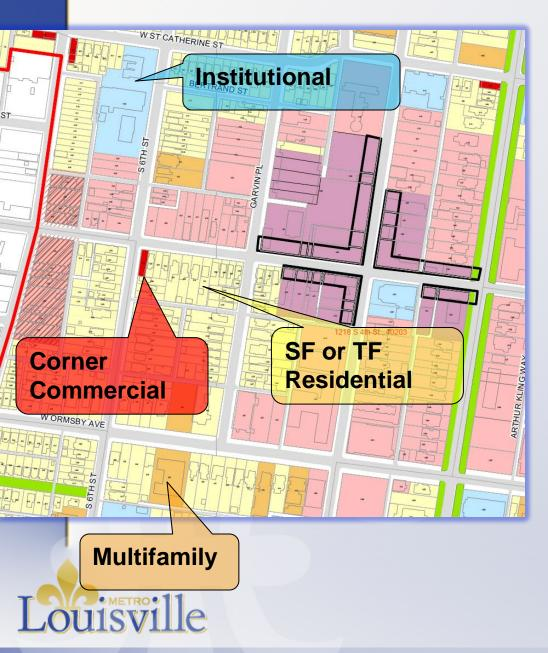


- Purpose
 - Designed to recognize & protect character of Old Louisville & Limerick
 - Connected street & alley pattern
 - Buildings close to or at the sidewalk
 - Well-defined center or transition area that contains a mixture of uses
- TNZD exterior boundary will not change as part of this process

15 AMEND 1001 & 15AREA1001



- Neighborhood Types
 - "Sub-Districts" allowing various uses
 - Neighborhood Center
 - Neighborhood Transition-Center
 - General
 - Neighborhood Center Transition: Edge Transition
- Mapped Uses

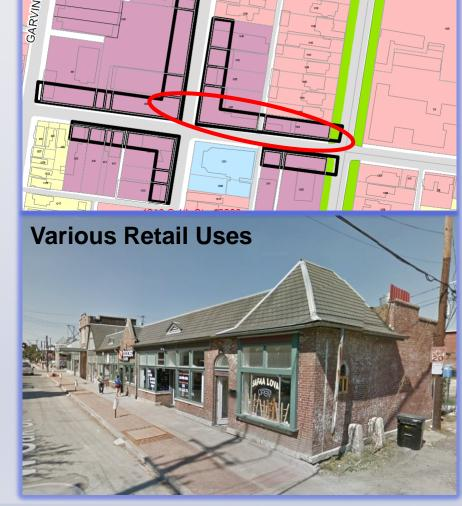


- Neighborhood Types
- Mapped Uses
 - Applies to General Neighborhood Type
 - Permitted where mapped (P/M)
 - Allowed by state statutes
 - Up to November 1926Planning Director decision
 - Post-November 1926 -Planning Commission decision
 - Uses may be regulated on a structure-bystructure basis

15AMEND1001 & 15AREA1001

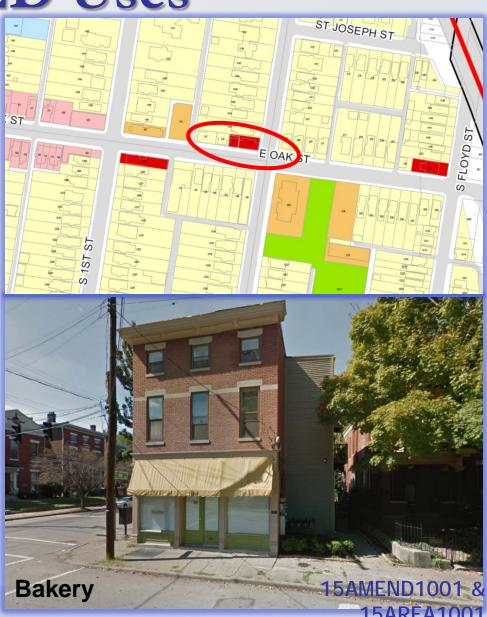
- Permitted (P)
- Permitted Where Mapped (P/M)
- Conditional Use Permit (P/C)
- Permitted With Standards (P/S)
- Prohibited

ouisville



- Permitted (P)
- Permitted Where
 Mapped (P/M)
- Conditional Use Permit (P/C)
- Permitted With Standards (P/S)
- Prohibited





- Permitted (P)
- Permitted Where Mapped (P/M)
- Conditional Use Permit (P/C)
- Permitted With Standards (P/S)
- Prohibited







- Permitted (P)
- Permitted Where Mapped (P/M)
- Conditional Use Permit (P/C)
- Permitted With Standards (P/S)
- Prohibited





- Permitted (P)
- Permitted Where Mapped (P/M)
- Conditional Use Permit (P/C)
- Permitted With Standards (P/S)
- Prohibited

ouisville



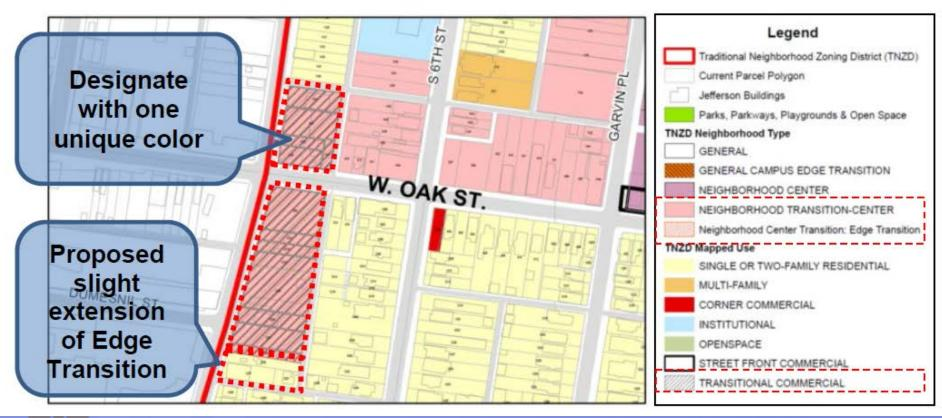
Planning Commission Recommendation for Map Change

- Confusing three layers of designations on the TNZD zoning map for <u>Neighborhood Center Transition: Edge Transition</u>: light pink, black hash marks and red hash marks
- Provide a single unique color on the map and legend
- See Attachment 7 for a letter requesting the slight southward extension

4. <u>List of Properties Proposed to be Rezoned From General to Neighborhood Center Transition</u> Edge Transition		
PARCELID	PROPERTY ADDRESS	IMAGE
031D00420000	1235 S. 7 th St.	
031D00410000	1237 S. 7 th St.	



Planning Commission Recommendation for Map Change





- 1. Make the Old Louisville / Limerick TNZD its own section, rather than an attachment to the LDC (Throughout)
- 2. Neighborhood Center Uses: Carry over C-2 with intense auto-related exclusions; with additional permitted uses (Table 2.7.4 and 2.7.12)
- 3. Neighborhood Transition-Center Uses: Carry over C-2 with auto- and boat-related exclusions; with additional permitted uses (Tables 2.7.4 and 2.7.9)
- 4. Allow live/work units as Permitted Subject to Standards in all neighborhood types (Tables 2.7.4, 2.7.6, 2.7.10, 2.7.13, 2.7.17 and 2.7.20)
- 5. Allow B&Bs as Permitted Subject to Standards in Neighborhood Transition Center (Tables 2.7.4 and 2.7.10)
- 6. Allow Taverns and Package Stores With CUP in Neighborhood Transition Center (Tables 2.7.4 and 2.7.11)
- 7. Allow Community and Market Gardens Subject to Standards (Tables 2.7.4, 2.7.6, 2.7.10, 2.7.13, 2.7.17 and 2.7.20)
- 8. Expand Corner Lot Commercial permitted uses and clarify that interior commercial structures are eligible as well (Table 2.7.7)
- 9. Neighborhood Center-Transition: Edge Transition, carry over C-2 with no exclusions (Table 2.7.16)
- 10. Increase maximum area for B&B and office attached signs (2.7.5.E.5)
- 11. Allow an attached sign on one side façade for B&Bs, office, and Corner Commercial (2.7.5.E.6)
- 12. Allow monument signs and expand where permitted (2.7.5.E.7)
- 13. Require opaque background with channel letters for freestanding signs (2.7.5.E.9)
- 14. Incorporate Director's Interpretation allowing internally illuminated window signs (2.7.5.E.10)
- 15. Allow signature entrance signs on larger properties (2.7.5.E.11)
- 16. Remove conflict so that freestanding and marquee signs are clearly allowed (8.3.3)

Ises

Signs

Neighborhood Center

- C-2 carry over with following exclusions:
 - Automobile parking areas, public and private
 - Automobile rental agencies
 - Automobile rental agencies with no more than 25 rental cars
 - Automobile sales agencies
 - Used car sales areas
- Attachment 9 of PC Staff Report
- Allow as Permitted with Special Standards:
 - Live / work units; Community gardens; Market gardens





Neighborhood Transition - Center

- C-2 carry over with following exclusions:
 - Automobile rental & sales agencies
 - Automobile repair garages
 - Automobile service station
 - Boat Sales and related storage
 - Car washes
 - Outdoor entertainment (CUP)
 - Used car sales areas
- See Attachment 10 of PC Staff Report
- Allow as Permitted with Special Standards:
 - Live / work units; Bed and breakfasts; Community gardens; Market gardens
- Allow as Conditional Use:
 - Package store; Tavern, bar, saloon



Expand Corner Commercial Permitted Uses

- Staff recommends expanding the set of uses permitted on Corner Commercial properties on the TNZD map
- See Attachment 12 for a listing of these uses
- Based on OLNC recommended list of uses

- Outdoor alcohol consumption Part of OLNC recommendations - Not considered by Staff
- "...where food and drink may be served..."

Allow Monument Signs and Expand Where Permitted

- Currently freestanding signs only allowed for offices and B&Bs and limited to 6 square feet
- Recommendation is to allow nonresidential and mixed use buildings that are not Corner Commercial a 20 sq ft monument sign
- In place of any other permitted sign
- Maximum overall height of 4'
- Property must have minimum front yard of 15' from ROW line to front of building
- Sign has 15' minimum side setback from either side lot line
- Based on standards of Traditional Neigh Form District &
 Bardstown Rd/Baster Ave Standards





Likely not enough front setback for monument sign



Enough front setback and lot width for monument sign



PC Recommendation

- Public Hearing was held on March 21, 2016
 - 12 spoke in favor of the proposal
 - 20 spoke in opposition to the proposals
- The Commission made sufficient findings that the map and text proposal complies with the Comprehensive Plan-Cornerstone 2020 and Amendments to the Old Louisville / Limerick Neighborhood Plans
- The Commission recommended approval of the TNZD Map Amendment for 2 properties at S. 7th and W. Oak Street to go from Neighborhood General to Neighborhood Center Transition: Edge Transition

PC Recommendation

 The Commission recommended approval of the text amendments as presented by Staff, except that Live/Work Units are not permitted in the Neighborhood General neighborhood type

