BUDDHA BLESS TEMPLE at PARK RIDGE VILLAGE

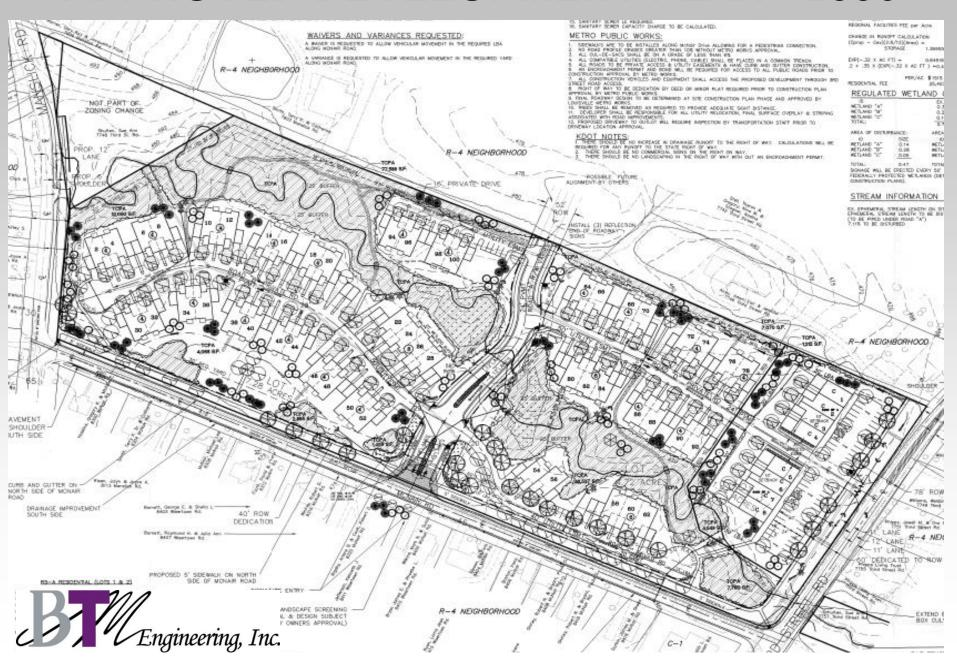
Owner: Buddha Bless Temple, Inc.

Rev. Thich Hang Dat, President


- Revised Detailed Development Plan 16DEVPLAN1035
- Landscape Waiver



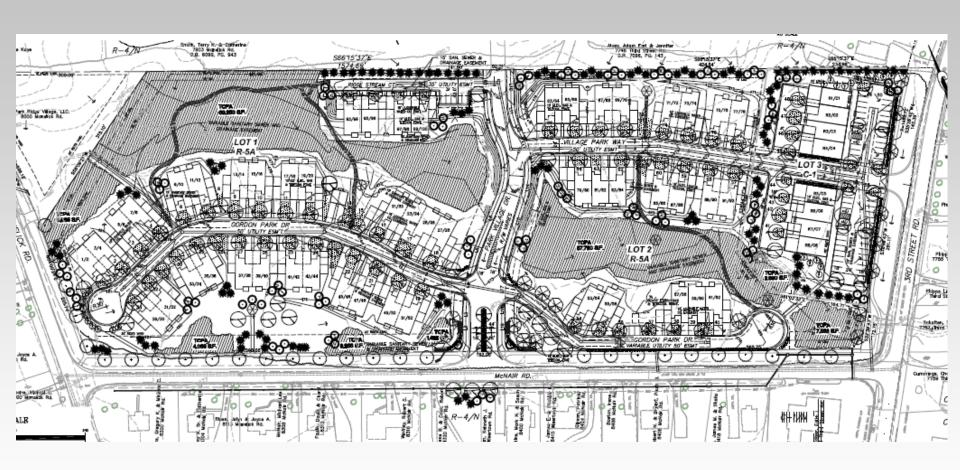
APPROVED DEVELOPMENT PLAN - 2006



AERIAL VIEW OF PHASE ONE – PARTIALLY CONSTRUCTED INFRASTRUCTURE



APPROVE LANDSCAPE PLAN-2006





APPROVED DEVELOPMENT PLAN - 2006





REVISED DEVELOPMENT PLAN



LAND USE CHANGES

• RELIGIOUS CAMPUS (LOTS 1-3)

- 6 1-story buildings on 4.48 acres
- Replaced 28 res. & 4 commercial condos
- Added .80 acres of open green space

COMMERCIAL BUILDING (LOT 4)

- Reduced 4,750 SF & 1.05 acres
- Reduced 4 multi-family condo units
- 1-story building: 8,050 SF on .89 acres





PROPOSED REVISIONS

2006 PLAN



2016 PLAN

LAND USE UNCHANGED


- MULTI-FAMILY CONDOMINIUMS
 - 60 units on 7.3 acres (Lot 6)
 - 16 units on 1.28 acres (Lot 5)
 - Parking & TCPA totals unchanged
- RIGHT-OF-WAY DEDICATION
- ROAD IMPROVEMENTS
- LANDSCAPE & BUFFERS



Approved Four-Plex Condominiums



Approved Six-Plex Condominiums



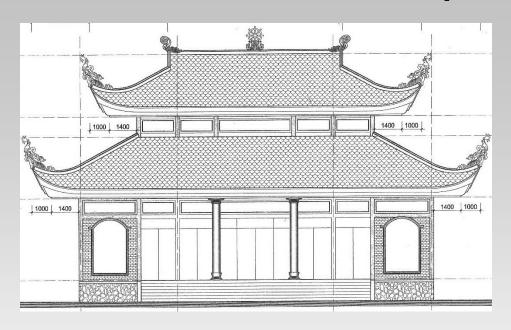
Approved Eight-Plex Condominiums

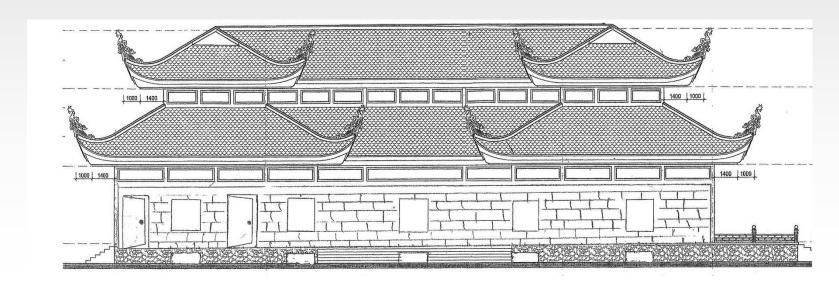


REVISED DEVELOPMENT PLAN



TEMPLE - BUILDING # 1 (LOT 2)





EDUCATIONAL BUILDINGS (2, 5 & 6)





PRIVATE PRAYER BUILDINGS (3 & 4)

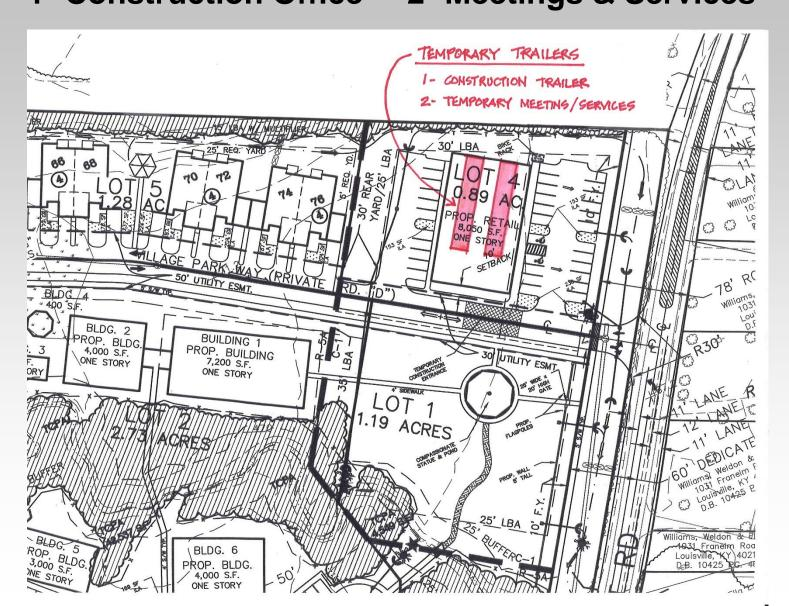





COMMERCIAL BUILDING LOT 4



TEMPORARY TRAILERS— During Construction 1- Construction Office 2- Meetings & Services



AERIAL VIEW OF PHASE ONE – PARTIALLY CONSTRUCTED INFRASTRUCTURE



View Along McNair Road Looking West



View Along McNair Road Looking East

SITE



View from NcNair Road Looking North Along Manslick Road



View Along Manslick Road Looking North





Pictures of Subject Property-Significant Tree Preservation Will Contribute To a 28% Tree Canopy Coverage On Site When Completed

