

Highview Town Center/PDD Areawide

Rezoning

Case Manager: Ken Baker, AICP, Planning Manager

Docket No: 16AREA1004

Public Hearing: November 17, 2016



BACKGROUND

Highview Neighborhood Plan initiated at the request of Councilman James Peden, District 23, in Summer 2014. Plan adopted November 2015 by Louisville Metro Council.

In December 2015, Metro Council approved a resolution to initiate Highview Town Center/Planned Development District area-wide rezoning.

In April 2016, contract approved for consultants, Gresham Smith & Partners, to lead PDD development process, working with Louisville Metro Advanced Planning, Office of Metro Council District 23/James Peden, and Highview Neighborhood Advisory Group.

2015 Neighborhood Plan

Approved on 10/1/15

Recommendations For:

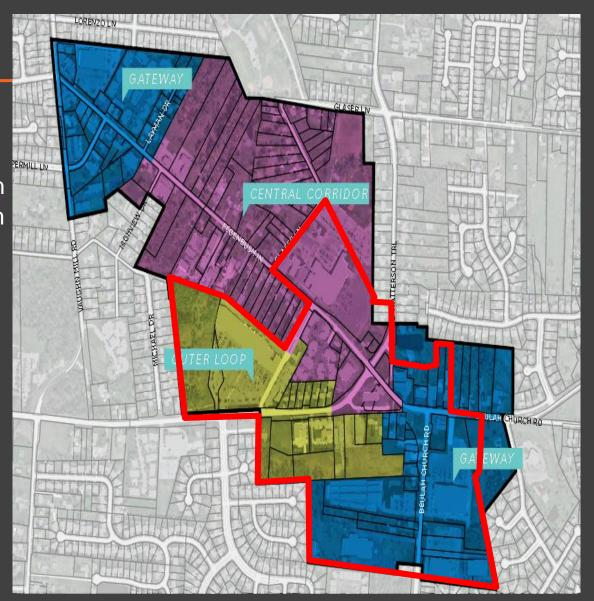
- Land Use (13)
- Community Form (7)
- Mobility (9)



Land Use

LU1

Revise Town
Center Form
District
Boundaries



Community Form

CF2

Adopt a Planned
Development
District (PDD)
that incorporates
Town Center
Architectural
Design
Standards and
uses



Key Components of Highview PDD

- Focusing the Fegenbush corridor on pedestrian scaled development including reducing setbacks, limiting the overall impact of vehicles and improving overall pedestrian and multi-modal connectivity
- Identifying key locations for auto-oriented development
- Clearly identifying transition zones to limit physical impacts of new development on existing single family and other residential uses
- Creating a series of design guidelines that promote better urban form and architectural diversity through form and materials use

- Gateway
- CentralCorridor
- Outer Loop



Outer Loop

- "marketplace corridor"
- Auto-oriented



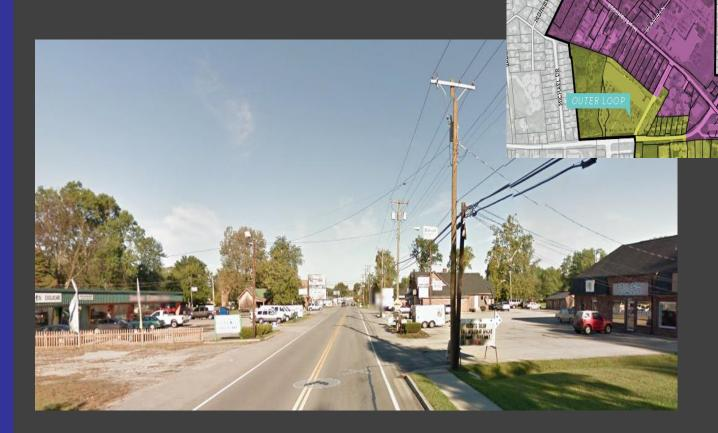
Gateway

transition



Central Corridor

- "downtown"
- Pedestrian focus





Town Center Standards (Where We Started)

Traditional Neighborhood Form District Standards

• Residential Use Yard Requirements/Setbacks

C-2 Zoning District Standards

- Use Table (with some omissions)
 - LU1 most auto-oriented; LU3 least
- Lot Area/Width (no min)
- Density and Floor/Area Ratio (FAR)

Existing Code

- Parking
- Signage
- Landscape
- Transition Zones



Land Use Table

Outer Loop Sub-Area

- C-2 Uses
 - Eliminated agricultural uses
 - Added "Live/Work Units"

Gateway Sub-Area

- All Outer Loop Area uses except applies C-1 intensities to auto related uses:
 - Auto rental agencies limited to no more than 25 rental passenger vehicles stored on site; no more than 2 service bays for cleaning or maintenance, and no repair or dispensing fuel
 - Auto service stations limited to 2 service bays

Land Use Table

Central Corridor Sub-Area

- All Gateway uses except excludes:
- Auto sales agencies/service stations
- Boat Sales and related storage
- Building materials, storage and sales building
- Drive-in restaurants (consumption is inside a vehicle)
- Used car sales areas
- Drive through facilities


Floor Area Ratio (FAR)

Lot Standards

Maximum
Floor AreaRatio: 1.0 (C-1FAR)

F.A.R. – "The square feet contained in a building divided by the square feet of the building lot." –

Louisville Metro

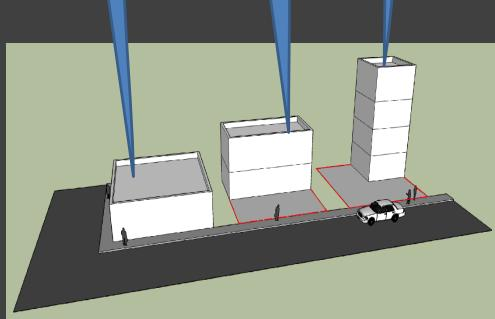


F.A.R. = 1

2 story, 20,000 SF
building covering
50% of lot.

F.A.R. = 1

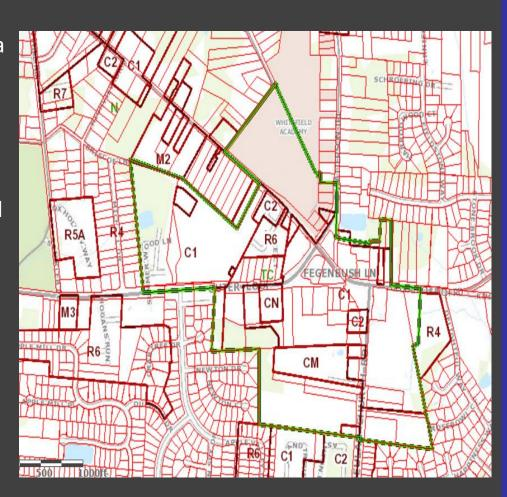
4 story, 20,000 SF
building covering
25% of lot.



Density

Lot Standards

- Outer Loop Sub-Area Maximum Density: 12.01 dwellings per acre (note: R5A equivalent)
- Gateway and Central Corridor Sub-Areas Maximum Density: 17.42 dwellings per acre (note: R6 equivalent)



Town Center Architectural Design Standards (Added)

Nonresidential/Mixed Use Setback

Yard Requirements/Setbacks (unique to Central Corridor)

Building Form


Building Height

Architectural Detail & Design

- Building Pattern
- Building Façade
- Building Materials

Street Character

- Gateways
- Streetscape
- Pedestrian/Bike/Transit



Dimensional Standards

Outer Loop Sub-Area Conform to the Suburban Form District dimensional standards except:

Maximum building height for any use shall be 35' or 2-stories




Dimensional Standards

except:

Gateway Sub-Area Conform to the Suburban Form District dimensional standards

- Maximum building height for any use shall be 35' or 2stories
- Minimum Front and Street Side Yard setback/build-to line of 15' from the edge of right-of-way



Dimensional Standards

Central Corridor Sub-Area

Conform to the Town Center Form District dimensional standards except:

- Maximum building height for any use shall be 35' or 2stories
- Maximum Front and Street Side Yard setback/build-to line of 65' from the edge of right-of-way



Central Corridor Setback

 No more than one bay of parking in front



Building Pattern

- Service areas behind buildings and screened from public streets
- Parking placement

Building Materials

- Compatible with surrounding development
- of high quality, durable
- convey a sense of permanence

Building Facades

 Building facades articulated every 20 to 40 feet

Street Character


Street Character, Gateways

- Sense of Arrival
- Connected sidewalk networks
- High visibility landscaping
- Sculptural, artistic treatments

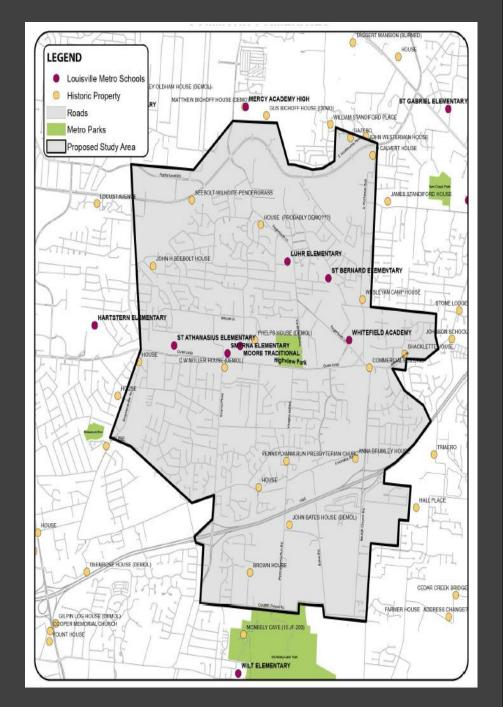


Street Character

- Landscape
- Signage
- StreetscapeAmenities
 - benches
 - lighting
 - Trash receptacle
 - S
 - Etc.



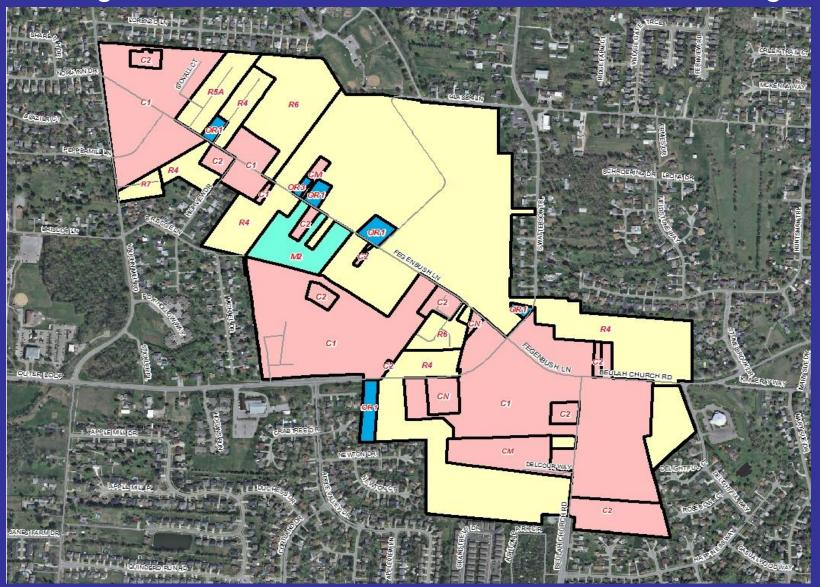
Study Area



Recommended Form District Changes



Zoning Classifications Recommended for PDD Zoning



Parcels proposed for Change in Zoning/Form District



STAFF FINDINGS

Th recommendations of this Highview Form District/Areawide Rezoning are supported by the following plan elements/policies of Cornerstone 2020 Comprehensive Plan:

Guideline 1 Community Form

Guideline 2 Centers

Guideline 3 Compatibility

Guideline 4 Open Space

Guideline 6 Economic Development and Sustainability

Guideline 7 Circulation

Guideline 9 Bicycle, Pedestrian and Transit

Guideline 12 Air Quality

Guideline 15 Community Facilities

NOTIFICATION

Date	Purpose of Notice	Recipients
	11/10/16	Affected property owners and 1 st and 2 nd tier adjoining Property owners Subscribers of Council District 23 Notification program
10/27/16	G	Affected property owners and 1 st and 2 nd tier adjoining Property owners Subscribers of Council District 23 Notification program
11/9/16	Hearing before PC	Legal Advertisement in the Courier-Journal

STAFF CONCLUSIONS

Staff finds that the areawide rezoning complies with all applicable Guidelines and Policies of Cornerstone 2020, and the proposed zoning and form classifications are appropriate based on recommendations from the Highview Neighborhood Plan.

REQUIRED PLANNING COMMISSION ACTIONS

Based upon the information in the staff report, the testimony and evidence provided at the Public Hearing:

Recommend to Metro Council Approval/Denial of Change in Zoning and Form Districts as described in the staff report and maps presented at the Planning Commission Public Hearing