

Case Manager: Ken Baker, AICP

Public Hearing: December 1, 20016

Metro Council Committee: December 13,2016



DEVELOP
LOUISVILLE

Advanced Planning

BACKGROUND

Plan initiated at the request of Councilman Tom Owen, District 8

Plan managed through Louisville Metro Office of Advanced Planning

10-Member Deer Park Neighborhood Advisory Group, recommended by CM Owen, appointed by Mayor

EHI Consultants selected to assist with development of plan

Deer Park Study Area






Neighborhood Character

- Vibrant, historic, walkable and mixed-use
- Early development around street-car
- Residential housing-Typology- early 1900s to 1960s
- Mix of housing types and densities
- Bardstown Road commercial corridor
- Institutional Uses (schools and churches)
- Scattered neighborhood commercial









Neighborhood Vision Statement

- Deer Park Neighborhood maintains and enhances its neighborhood character and stability. The Bardstown Road corridor continues to be the cultural and economic heart, while balancing a harmonious transitions into the commercial corridor and the residential areas.
- Positive relationships are fostered among the Deer Park Neighborhood, institutional uses including Bellarmine University and businesses which promote collaboration on issues of mutual interests and shared values.
- Deer Park Neighborhood offers a variety of mobility options that are safe, efficient, and well-connected, both within the neighborhood and surrounding areas. Deer Park Neighborhood continues to be a desirable place to live with a strong sense of place and high quality of life for its residents.


Public Engagement Meetings

- Advisory Committee-October 2015
- Cyclouvia- October 2015
- Farmer's Market-November 2015
- Advisory Committee January, 2016
- Neighborhood Meeting-February, 2016
- Advisory Committee- April, 2016
- Neighborhood Meeting-May, 2016
- Advisory Committee-August, 2016



Land Use: Issues

- Rental property/maintenance/students
- Code violations, overcrowding
- Loss of trees
- Lack of greenspace
- Maintain integrity of neighborhood
- Alley maintenance/Litter
- Noise
- Parking
- Bellarmine growth



Mobility: Issues

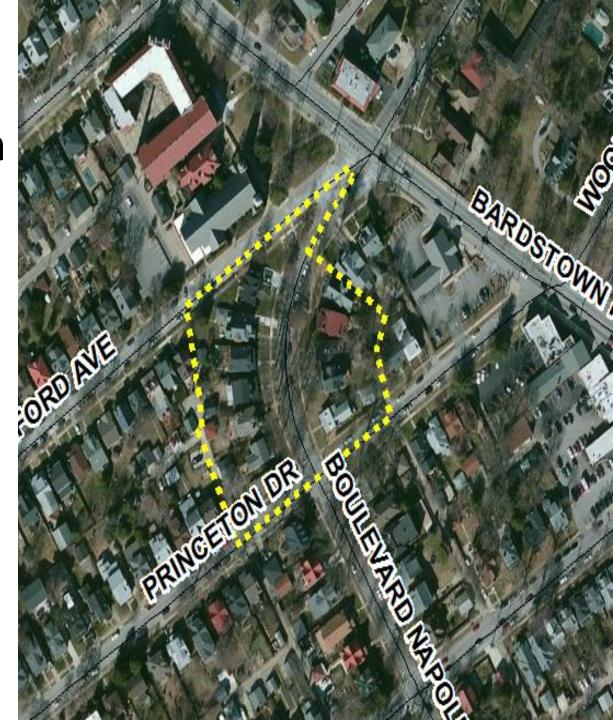
- Sidewalk Conditions
- Missing Sidewalks
- Dangerous pedestrian crossings
- Speeding
- Lack of public transportation inside neighborhood
- Traffic congestion
- Parking
- More bike lanes





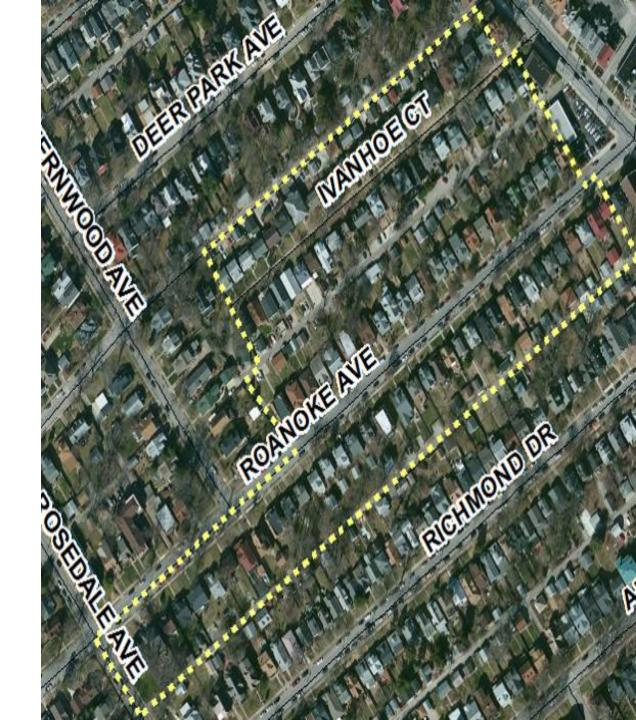
Land Use Recommendation

LU1: Area wide rezoning from R-6 Multi-Family to R5-Single-Family for properties located on the east and west side of Napoleon Boulevard, bounded by Rutherford Avenue to the northwest, Princeton Drive to the southeast and commercial properties to the east.

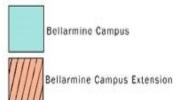


Land Use Recommendation

 LU2: Area wide rezoning from R5A Res Multi-Family to R5-Single-Family (excluding existing duplexes or multi-family units) for properties located on the south side of Roanoke to Rosedale Avenue and the properties fronting the north side of Roanoke Avenue to the alley entrance.



Campus Form Extension

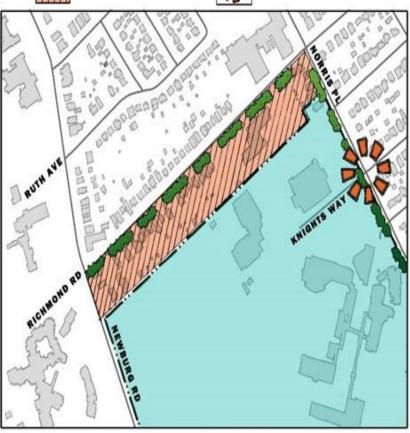




Streetscape Enhancements



Bellarmine Entrance Improvements



Land Use Recommendation

- LU 3: Expand the Campus Form District at Bellarmine University to encompass properties on the south side of Richmond Road. This expansion should be limited to the south side of Richmond Drive, the east side of Norris Place and Newburg Road to the west
- Campus edge on northwest campus of Bellarmine University.
- Transition from main campus facilities to the surrounding community in a manner that is compatible and sensitive to residential properties.
- Existing houses to be used as campus transitional uses such as housing or offices.
- Bellarmine University intends to incorporate streetscape improvements along Richmond Drive and to remove onstreet parking to enhance the pedestrian environment.





Land Use Recommendation

- LU 4: Protect the character of Richmond Drive and ensure that future development is compatible with the built form of the surround neighborhood including character and scale.
 - If future campus expansion includes demolition of the existing structures along Richmond Road, then new infill should incorporate design approaches that minimizes visual impacts such as parking, building scale and mass, and orientation, lighting and accessory structures.
 - New construction should consider structures that are built to human scale and compatible with of neighborhood residential character, and designed as walkable, pedestrian friendly environment and minimizes conflicts between vehicles and pedestrians.




Land Use Recommendations

- LU 10: Enhance open-dialogue between Deer Park Neighborhood and Bellarmine University by formalizing a process to work together on issues.
- LU 11: Develop a good neighbor policy between the University and the Neighborhood outlining practices and communication steps to encourage responsible student renting and ensuring accountability of local landlords/property owners.
- LU 12: Develop a neighborhood association resource guide to provide residents with information related to property maintenance and code violations, noise and nuisance controls, parking and other neighborhood issues.

Mobility Recommendation

M1: Improve mobility and internal circulation within the Deer Park Neighborhood by focusing on neighborhood connections and safety provisions for pedestrians, bicyclists, and motorists.





Mobility Recommendation

 M2: Complete sidewalk network along high pedestrian traffic routes to improve walkability and safety.



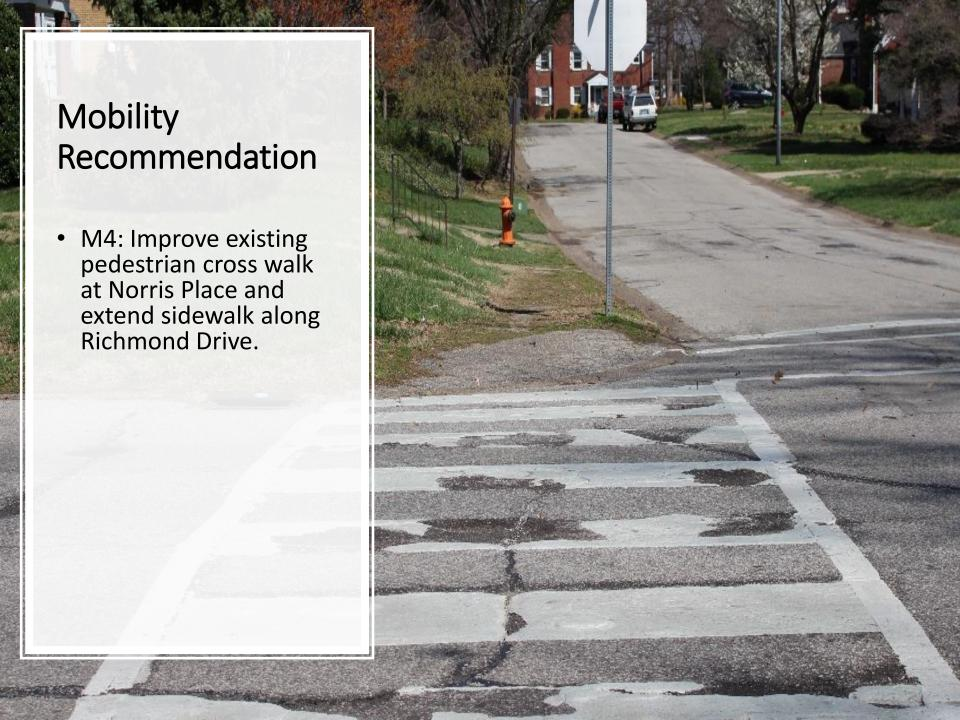






Mobility Recommendation

 M3: Improve pedestrian safety and congestion at the intersection of Deerwood Avenue and Norris Place





STAFF FINDINGS

Guideline 1 Community Form

Guideline 3 Compatibility

Guideline 4 Open Space

Guideline 5 Natural Areas and Scenic and Historic Resources

Guideline 6 Economic Development and Sustainability

Guideline 7 Circulation

Guideline 9 Bicycle, Pedestrian and Transit

Guideline 12 Air Quality

NOTIFICATION

Date	Purpose of Notice	Recipients
Nov. 22, 2016	•	Subscribers of Council District 8 Notification of Development Proposals
Nov. 18, 2016	Hearing before PC	Legal Advertisement in the Courier-Journal

PLANNING COMMISSION ACTIONS

16NEIGHPLAN1007: Planning commission unanimously recommended approval of Deer Park Neighborhood Plan

16NEIGHPLAN1008: Planning commission unanimously recommended Executive Summary of Deer Park Neighborhood Plan be adopted as an amendment to Cornerstone 2020 Comprehensive Plan