# Case 16Cell 1009 3800R Fern Valley Road





Land, Development & Transportation Committee
Steve Hendrix, Planning Supervisor

January 26, 2017

### Request

#### **Cell Tower**

150 foot tower, 10 foot lightning arrestor

TOTAL HEIGHT: 160 feet

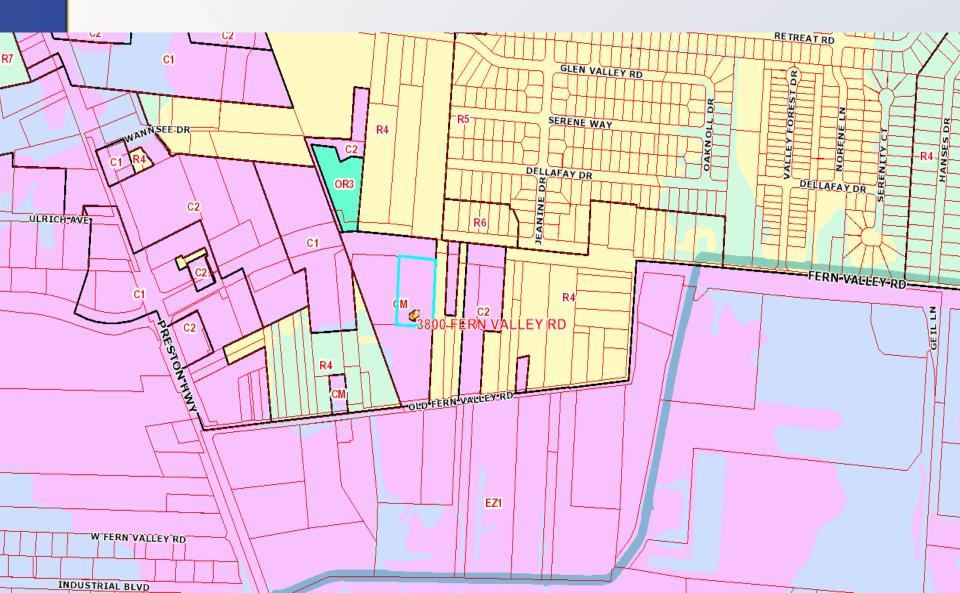
Compound Area: 2,500 square feet

#### **Revised Detailed District Development Plan**

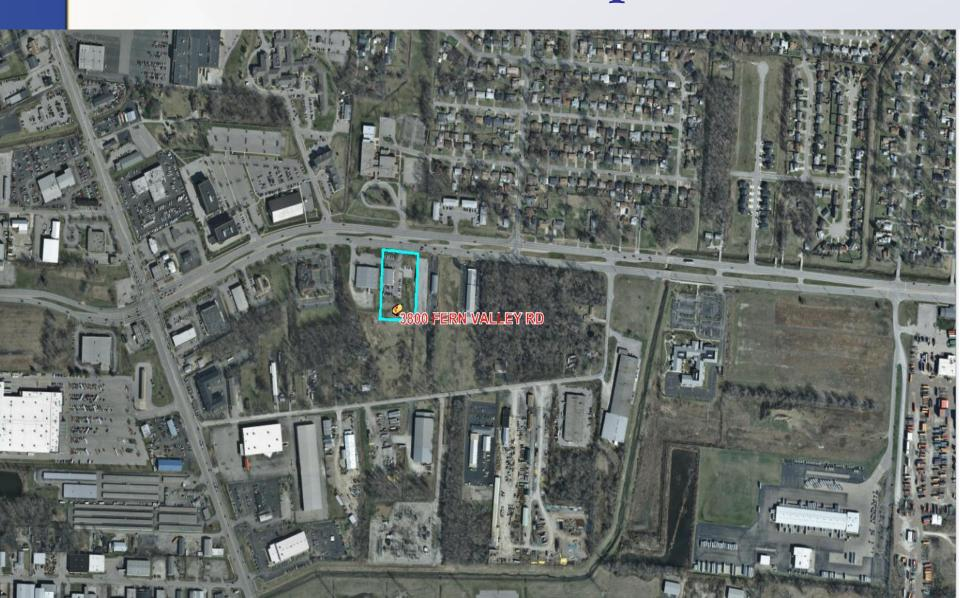
Landscape Buffers (reduction in buffer widths)
5 feet on south, east and west sides, zero on north side.



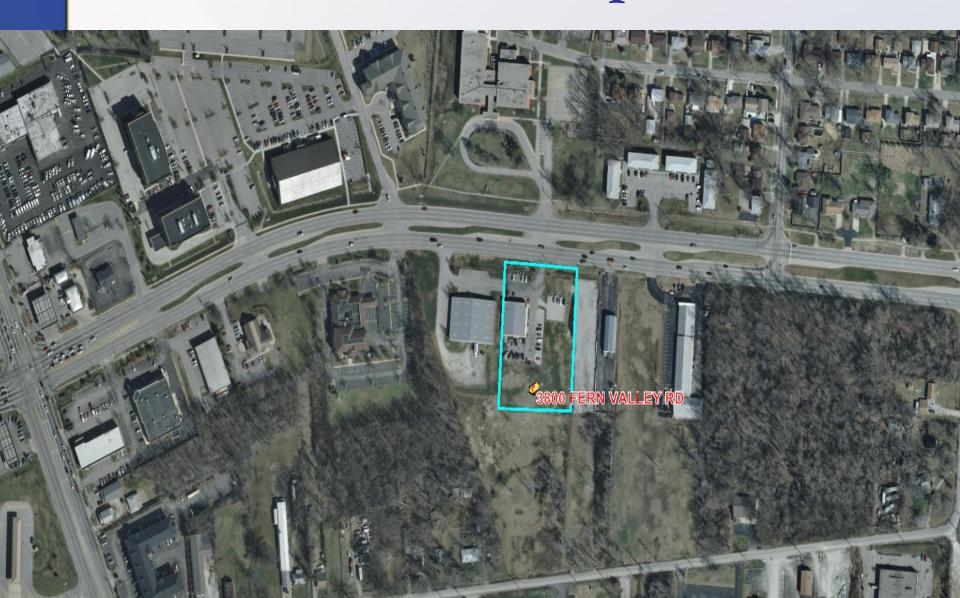
## Zoning Map



# Aerial Map



## Aerial Map



## Aerial Map



### Front of site



# Looking north toward Fern Valley Road from monopole site



# Looking South toward Old Fern Valley Road



### Looking east from site



# Looking west toward Preston Highway



#### **Staff Conclusion**

- Located in a C-M Zoning District
- 300 feet from Fern Valley Road
- 400 feet from Old Fern Valley Road
- Approximately 700 feet from Slaughter Elementary School building
- Partially screened by the existing vegetation and structures
- Have a total of 4 carriers
- No lighting
- Compound screened with 8 foot high wooden fence and landscaping
- Other zoned commercial properties in the area
- 150 foot tower with 10 foot lightning arrestor—160 feet total

### Required Actions

#### **Approve or Deny:**

- 1. 160 foot cell tower with 2,500 square foot compound area.
- 2. Revised Detailed District Development Plan.
- 3. Reduction in the width of the landscape buffers to 5 feet on the south, east and west sides; zero on the north side with 17 arborvitae or its equivalent along the south, east and west sides.