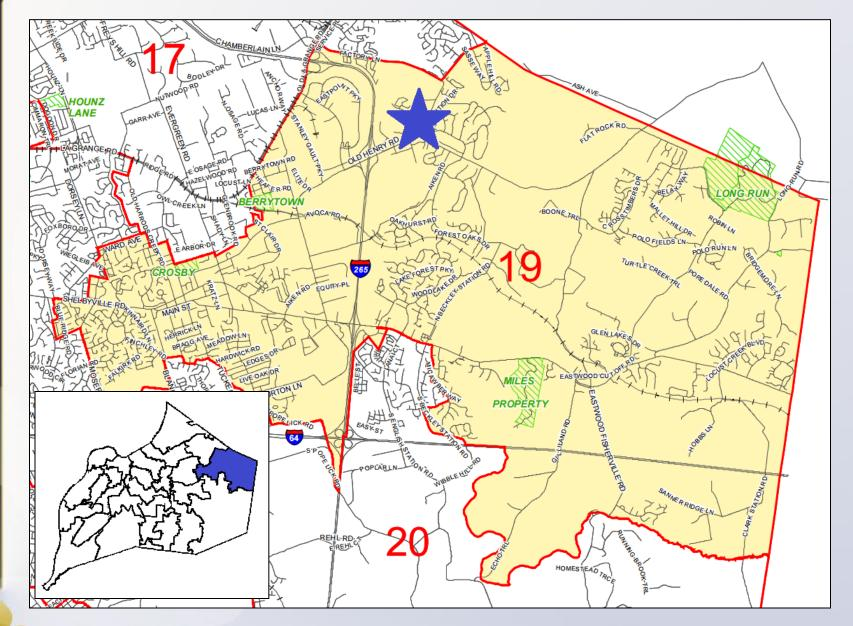
16ZONE1042 Schulte Bush Farm

Louisville



Planning/Zoning, Land Design & Development February 28, 2017



Louisville

14801 & 15001 Bush Farm Road District 19 - Julie Denton

Request(s)

- Change in zoning from R-4 to C-N
- Variance from Table 5.3.2 to exceed the 80-foot maximum setback along Bush Farm Road, Old Henry Road and Hamilton Springs Drive
- Waiver from 10.2.4.B to allow a greater than 50 percent overlap of utility easements

1670NF1047

District Development Plan



Case Summary / Background

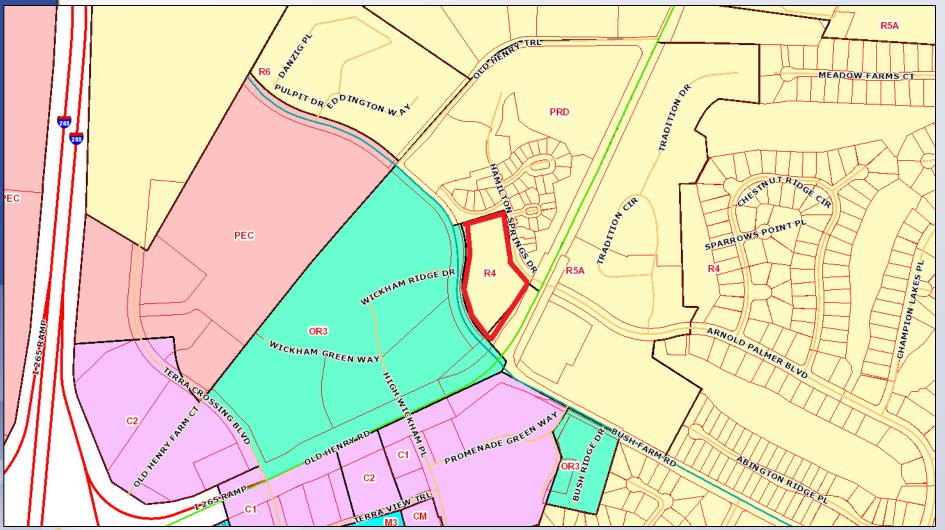
- Vacant parcel
- Proposing an 11,000 sf daycare on Tract B (2.4 acres)
- Proposing a 20,600 sf building on Tract A (3.0 acres)

1670NF1042

- Shared entrance from Bush Farm Road
- Old Henry Subarea Plan



Zoning/Form Districts



Adjacent Properties:North:PRD/NEast:PRD/NSouth:R-5A/NWest:OR-3/C

Louisville

Aerial Photo/Land Use

Subject Property:

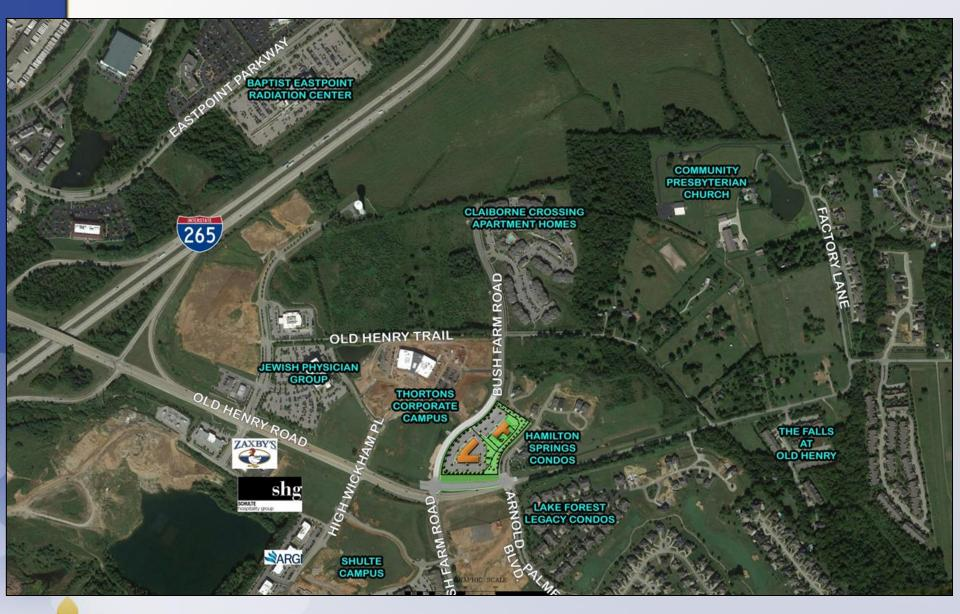
- Existing: Vacant
- Proposed: Daycare/Retail

Adjacent Properties:

- North: Single Family
- South: Institutional
- East: Single Family
- West: Office

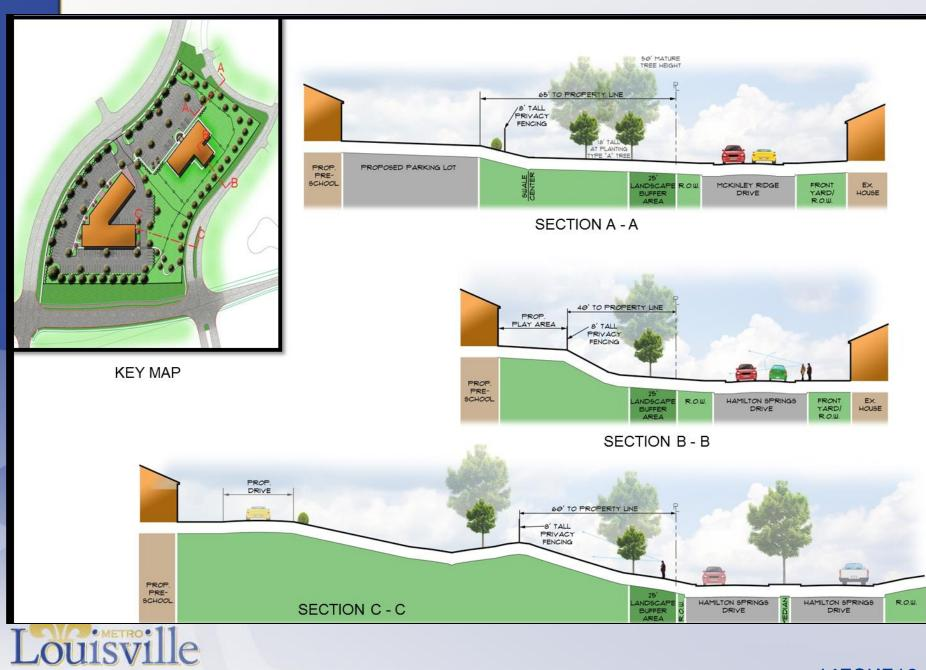
Louisville











Tract A Building Elevation





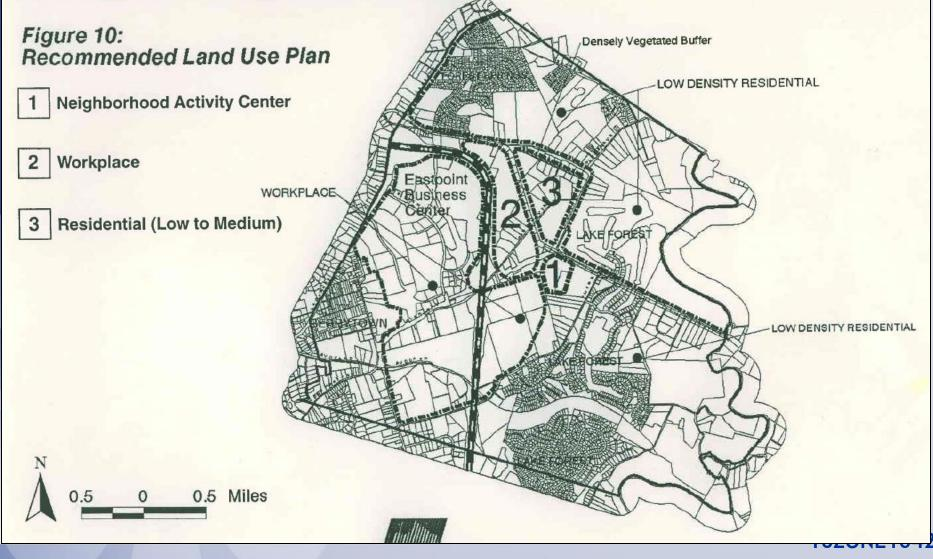
Tract B Building Photo





Old Henry Subarea Plan

OLD HENRY SUBAREA PLAN



PC Recommendation

- The Planning Commission conducted a public hearing on 1/19/2017
- Four people spoke in opposition
- The Commission made sufficient findings that the proposal complies with the Comprehensive Plan-Cornerstone 2020
- The Commission recommended approval of the zoning map amendment from R-4 to C-N by a vote of 6-1 (7 members voted)

