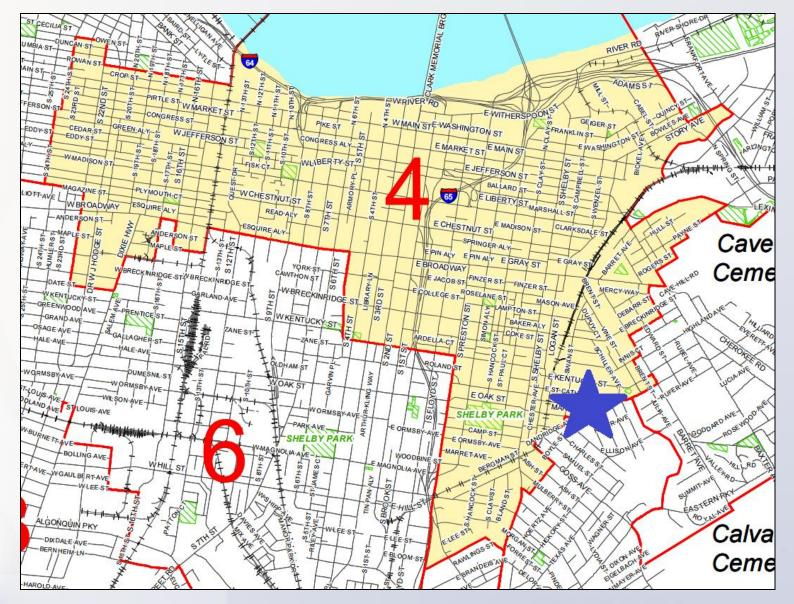
# 16ZONE1084 1073 Mary Street Condos



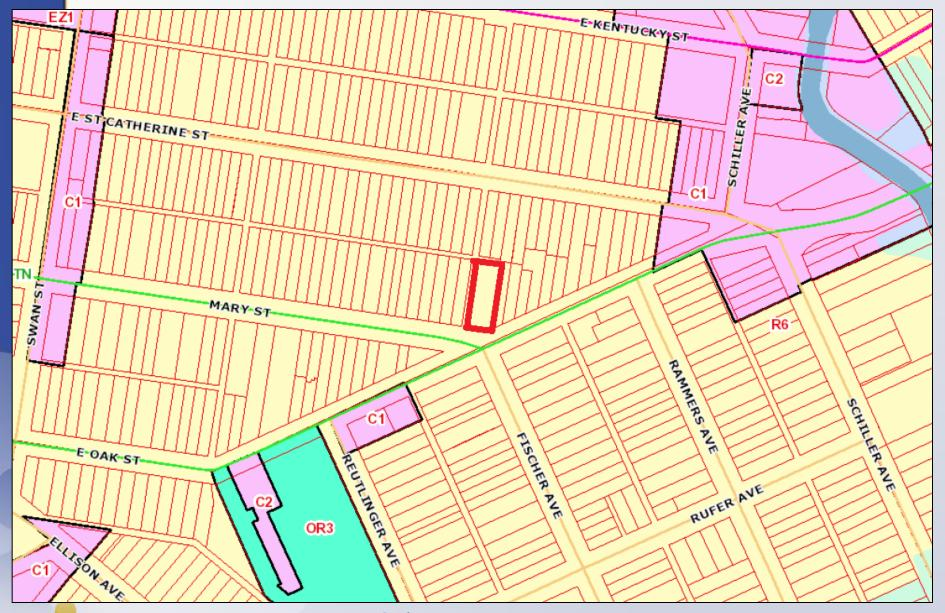


Planning/Zoning, Land Design & Development August 15, 2017





1073 Mary Street
District 4 - Barbara Sexton Smith





#### **Subject Property:**

Existing: R-6/TN

Proposed: R-7/TN

16ZONE1084





#### **Subject Property:**

**Existing: Single Family** 

Proposed: Multi-Family Residential

#### Requests

- Change in zoning from R-6 to R-7 on 0.17 acres (7,405 sf)
- Variance from Land Development Code (LDC), section 5.4.1.D to eliminate the private yard area
- Detailed District Development Plan



#### Case Summary

- 5-unit, 2-story, 7,410 square foot multi-family development with individual garage parking and private green space
- Within the urban core of Louisville Metro at the intersection of minor arterial roadways and an alley
- Within walking distance to Bardstown Road
- TARC service available directly abutting site
- Surrounding area is predominantly singlefamily and developed in a traditional pattern



#### Site Photos – Subject Site









# Site Photos - Surrounding

Northwest on Mary Street

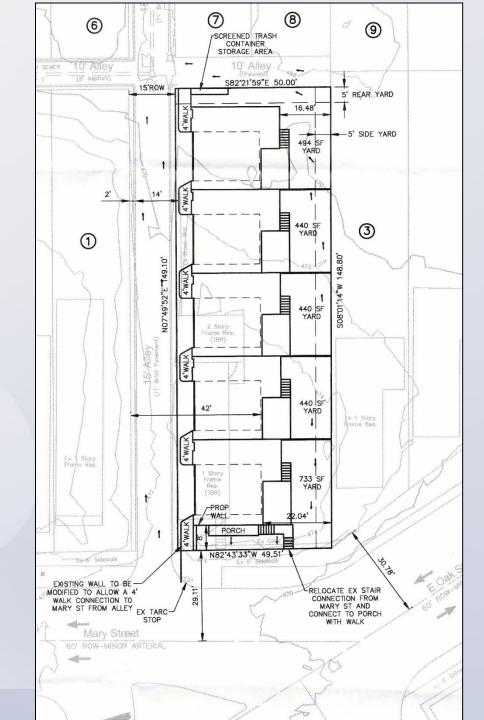




Southeast on Mary Street





## Development Plan





## Renderings







## Renderings





EAST ELEVATON SCALE: 3/32" = 1'-0" Residential side

#### **PC** Recommendation

- The Planning Commission conducted a public hearing on 7/20/2017
- No one spoke in opposition.
- The Commission made sufficient findings that the proposal complies with the Comprehensive Plan-Cornerstone 2020
- The Commission recommended approval of the zoning map amendment from R-6 to R-7 by a vote of 5-1 (6 members voted)

