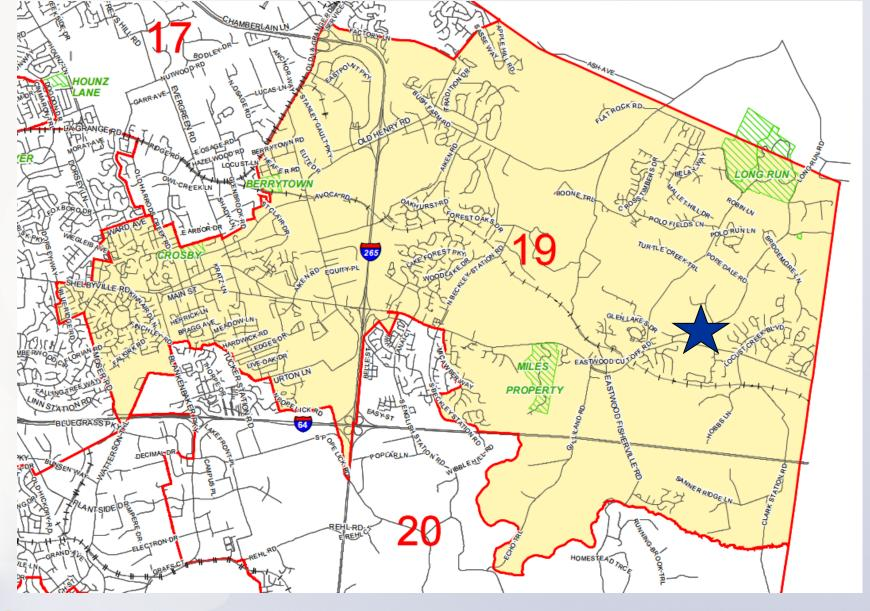
17ZONE1032 Bryant Farms Subdivision



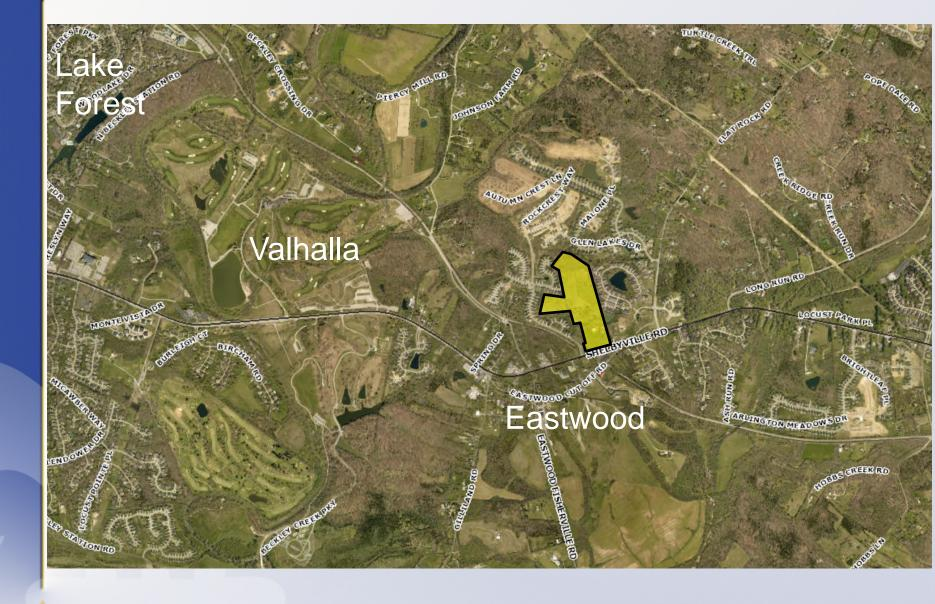


Planning/Zoning, Land Design & Development
January 30, 2018



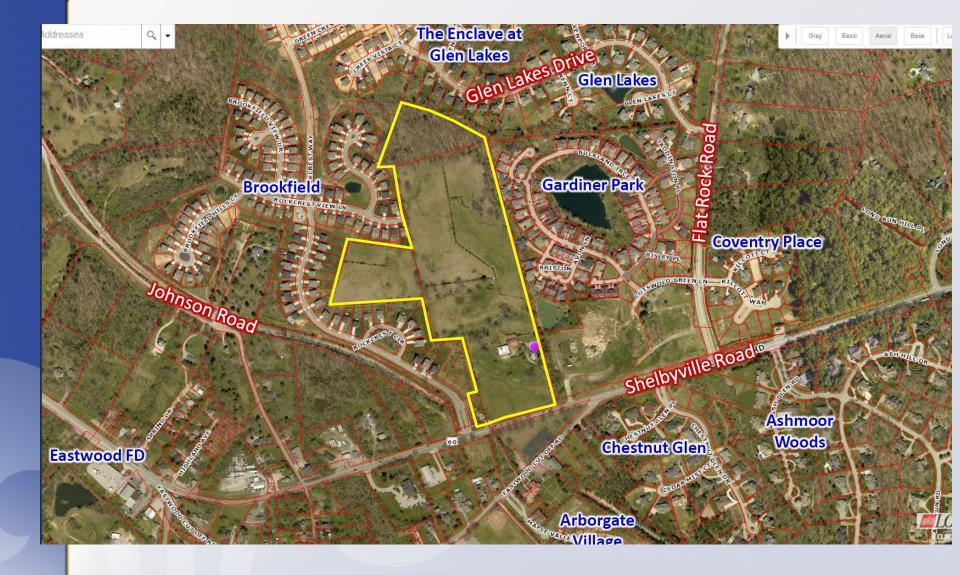
Louisville

Bryant Farm Subdivision District 19 – Julie Denton



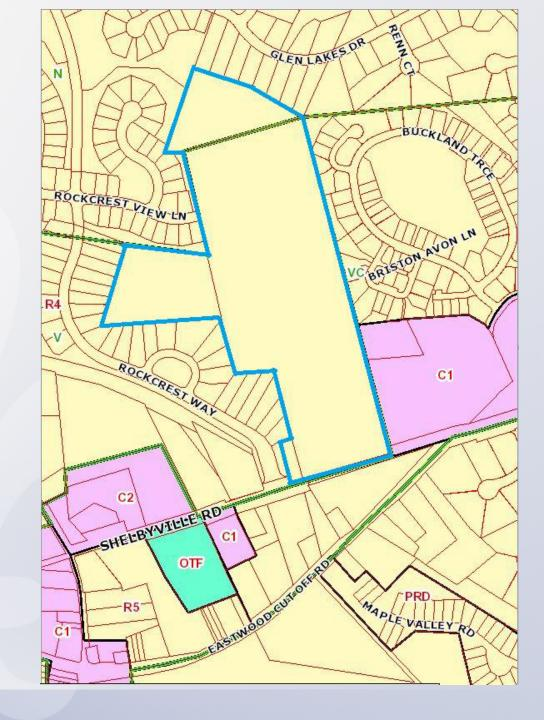


Gross Land Area: 30.78 acres

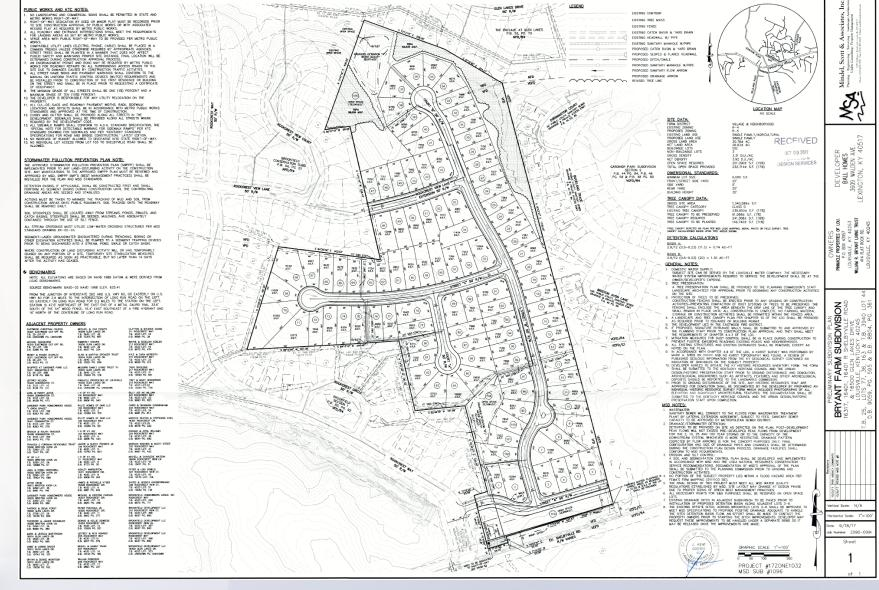




Gross Land Area: 30.78 acres



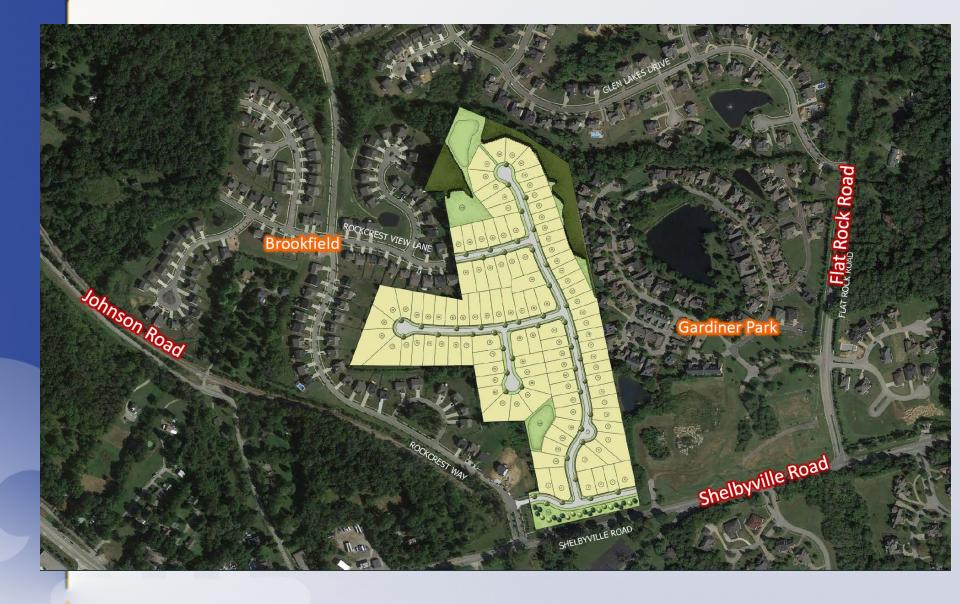






Buildable Lots: 102 **Non Buildable Lots:** 3

Density: 3.92 du/acre **Open Space:** 5.34 acres





Buildable Lots: 102 Louisville Buildable Lots: 102
Non Buildable Lots: 3

Density: 3.92 du/acre Open Space: 5.34 acres

Public Meetings

- Neighborhood Meeting on 7/10/17
 - Held by applicant
- LD&T meeting on 10/26/17
- Planning Commission public hearing on 11/16/2017



Planning Commission

- Planning Commission public hearing on 11/16/2017
 - No one spoke in opposition.
 - The Commission recommended approval of the change in zoning with a vote of 7-0. 3 members were not present.

