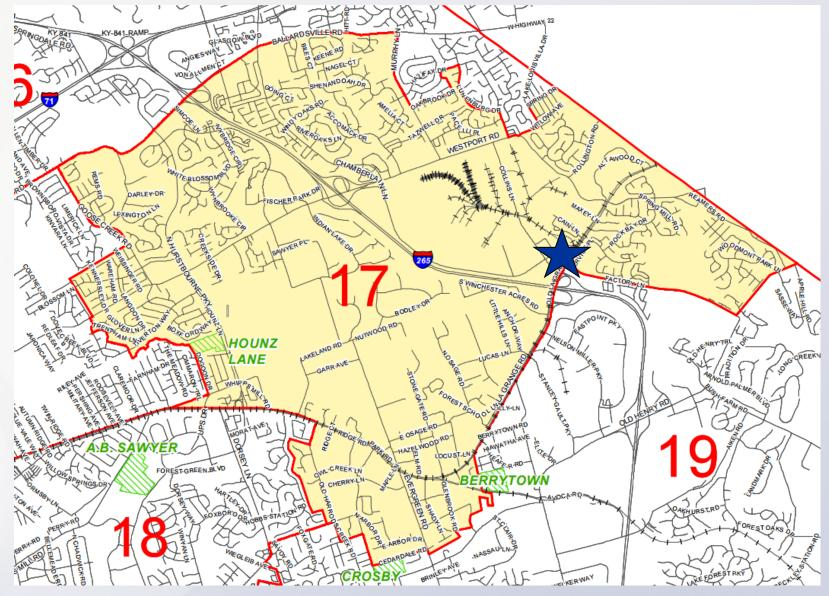
# 17ZONE1044 Nicklies – Old La Grange Rd



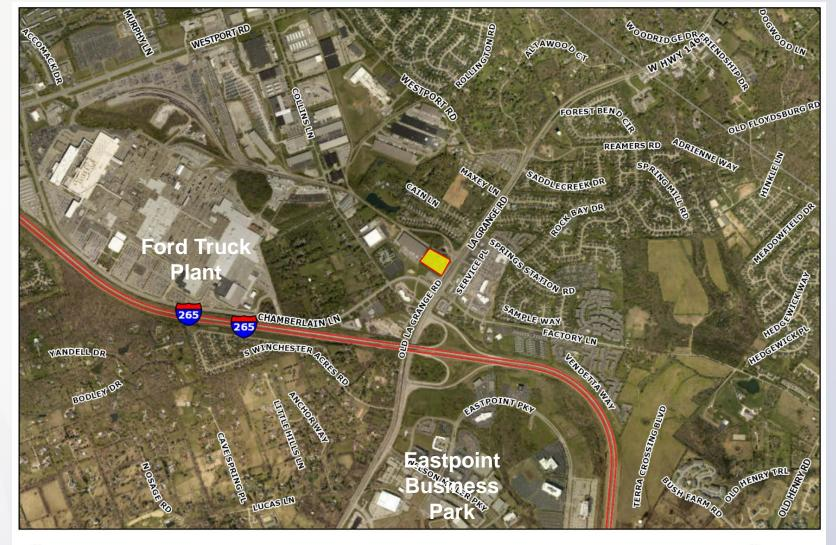



Planning/Zoning, Land Design & Development February 13, 2018





12413 Old La Grange Road District 17 – Glen Stuckel

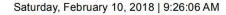




**FOJIC** 


**LOJIC © 2018** 

This map is not a legal document and should onl be used for general reference and identification










Saturday, February 10, 2018 | 9:24:37 AM

ange Road

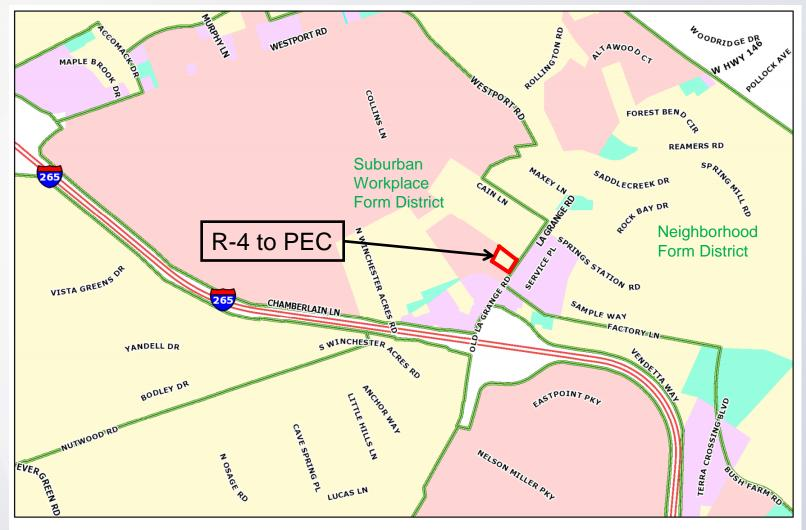
LOJIC © 20


This map is not a legal document and should only be used for general reference and identification.











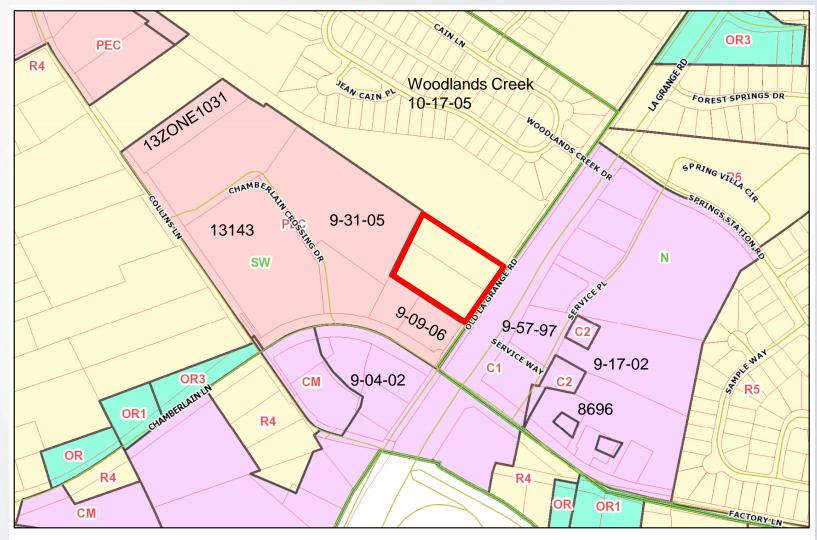
LOJIC


LOJIC © 2018

This map is not a legal document and should only be used for general reference and identification.





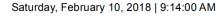




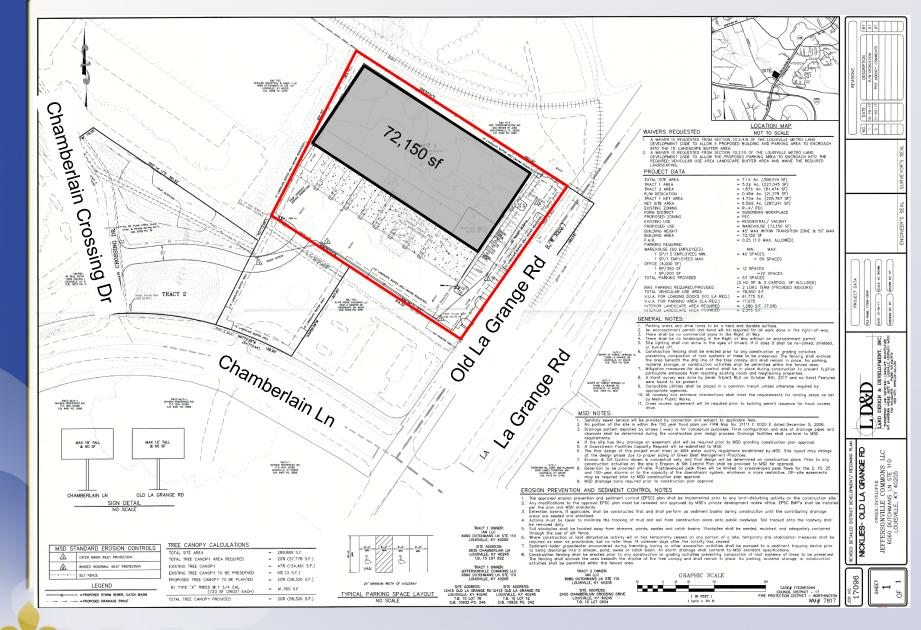
LOJIC

LOJIC © 20

This map is not a legal document and should only be used for general reference and identification.









# **Applicant rendering for Old La Grange Rd**





### Public Meetings

- Neighborhood Meeting on 10/10/17
  - Held by applicant
- LD&T meeting on 12/14/17
- Planning Commission public hearing on 01/18/2018



## **Planning Commission**

- Planning Commission public hearing on 01/18/2018
  - No one spoke in opposition.
  - The Commission recommended approval of the change in zoning with a vote of 7-0. 3 members were not present.

