Louisville Metro Planning Commission Public Hearing – May 24, 2018 Louisville Metro Land Development & Transportation Committee – April 12, 2018

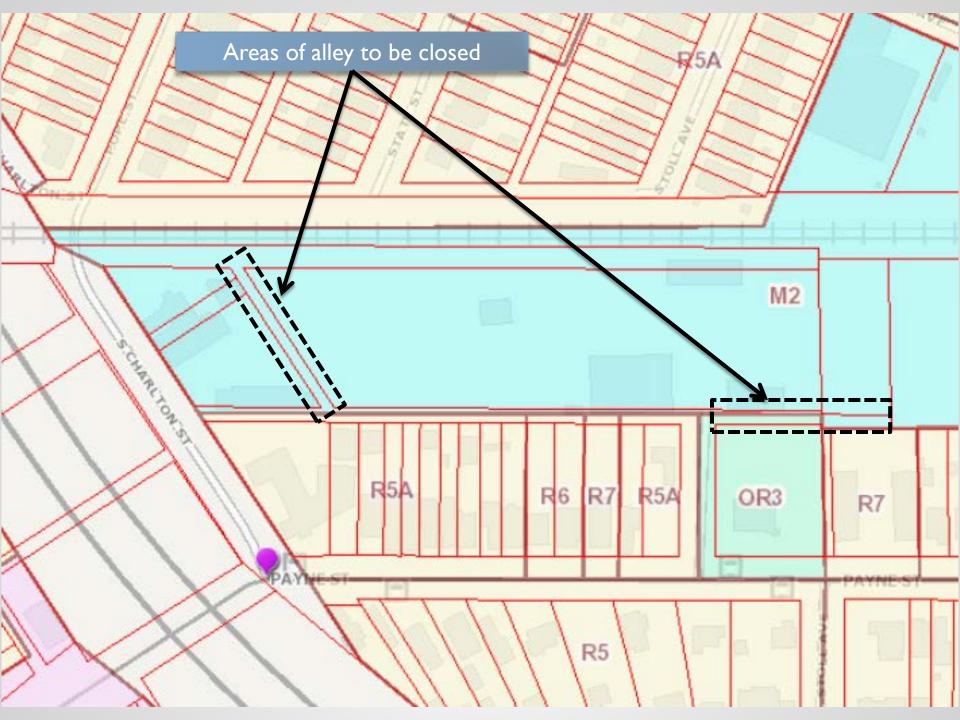
DOCKET NO. 17STREETS1011 PROPOSED CLOSURE OF ALLEY LOCATED BETWEEN PAYNE STREET & S. CHARLTON STREET

c/o Louisville Paving Co.

Attorneys: Bardenwerper Talbott & Roberts, PLLC Land Planners, Landscape Architects & Engineers: Mindel Scott & Associates, Inc.

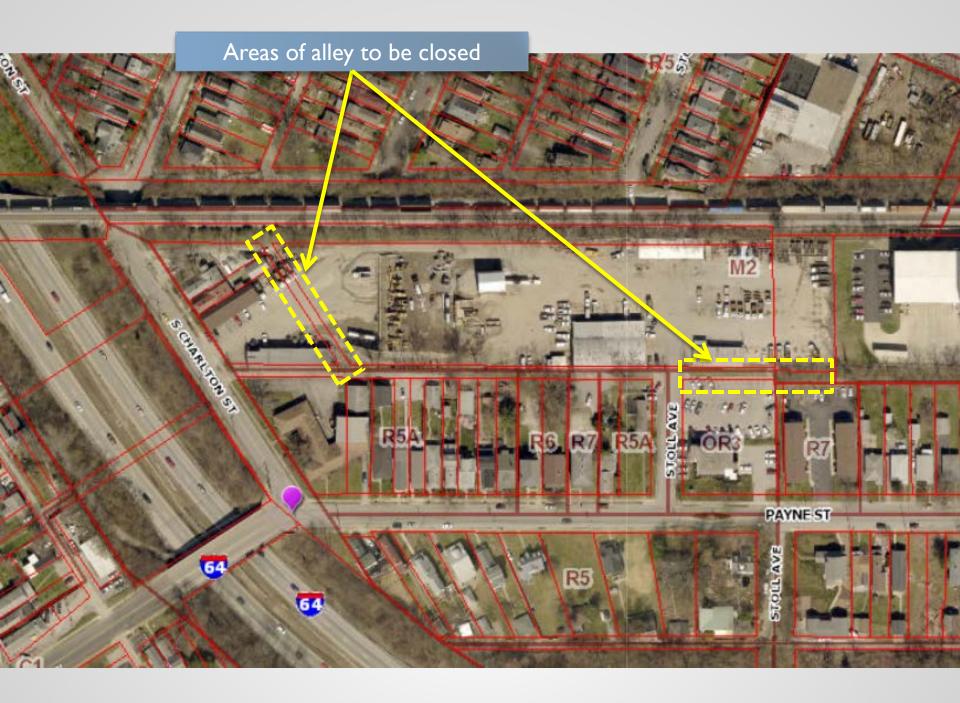


Existing zoning on site






Aerial of existing conditions on site






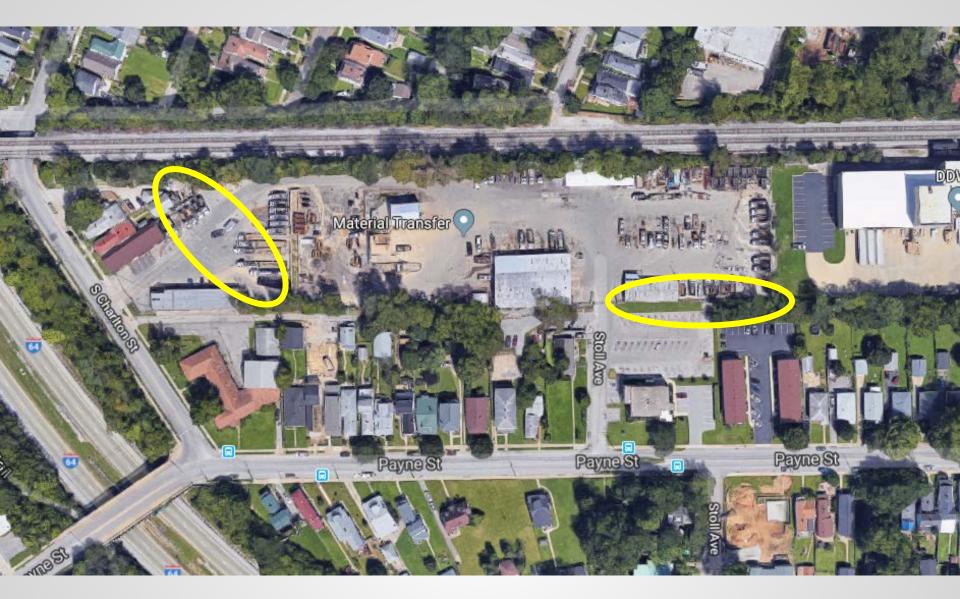
Close up aerial of proposed alley closure



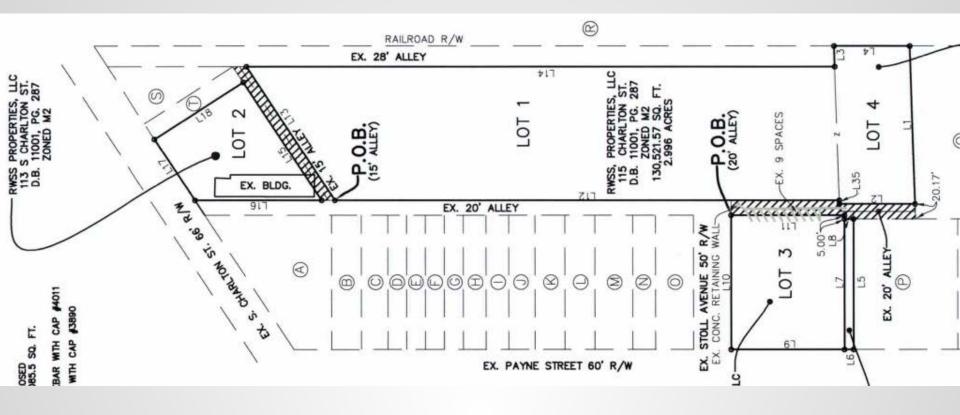
Close up aerial of proposed alley closure




Google aerial of existing conditions on site



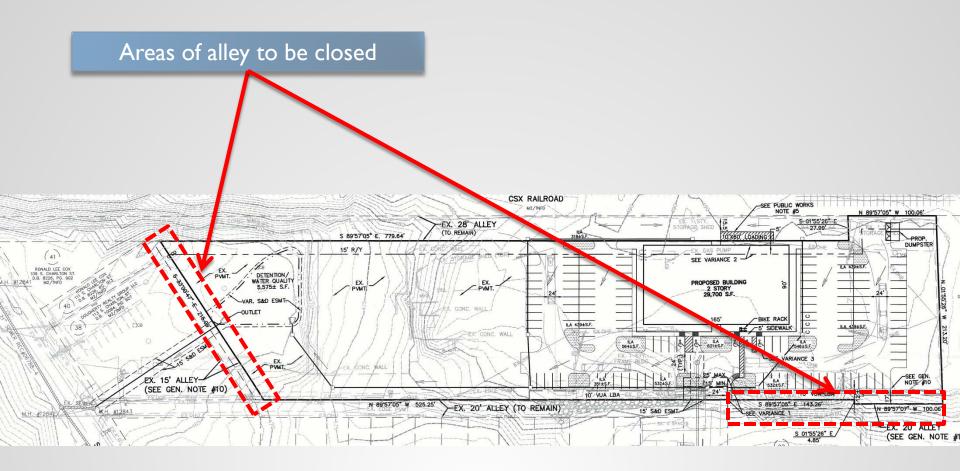
Areas of alley closure circled in yellow



Proposed alley closure plat



Approved development plan under Docket No. 17DEVPLANIII0 for the Advanced Business Solutions Corporate Headquarters



Proposed alley closures in relation to the Approved development plan, under Docket No. I7DEVPLANIII0, for the Advanced Business Solutions Corporate Headquarters