

# **Landmarks Certificate of Appropriateness &** Overlay District Permit Louisville Metro Planning & Design Services

FIFERSON COUNTY	Case No.: 19COA 110	Intake Staff:	RC
	Date: 4-9-19		
Instructions: For detailed definitions application.	of Certificate of Appropriateness	and Overlay District Permit,	please see page 4 of this
Project Informatio	<u>n</u> :		
Certificate of Approp			Triangle □ Individual Landmark  Business □ West Main Street
<u>Overlay Permit</u> : □	Bardstown/Baxter Ave Overlay (	BRO) ☐ Downtown Dev	elopment Review Overlay (DDRO)
	Nulu Review Overlay District (N		Bre.
Project Address / Par			orch Reil
			HECEIVED
Total Acres:		_	APR 09 2019
	only): New Construc		PLANNING & DESIGN SERVICES Stories:
			riolghi (i t) otonooi
lick or tap here to enter	use additional sheets if needed text.	).	
hove bought	the house in	September 20	018. I have deceded
o point Th	e exterior become on with of	noth tren,	I hove odded the original
were pip	es ould un	ofe-Ju	ill provide
pictures	before occ	d ofter.	

Page 1 of 4 19 COA 1101

## **Contact Information:**

Owner:   Check if primary contact	Applicant:
Name: ANDRES PUPPATO	Name:
Company: Be	Company:
Address: 1621 Shody long	Address:
City: LowisVille State: Pyzip: 40205	City: State: Zip:
Primary Phone: 502 4034394	Primary Phone:
Alternate Phone:	Alternate Phone:
Email: apperto paroil voi	<sup>1</sup> Email:
Email: Opport of amoil on Owner Signature (required):	
Attorney: ☐ Check if primary contact	Plan prepared by: ☐ Check if primary contact
Name:	Name:
Company:	Company:
Address:	Address: HECEIVED
City: State: Zip:	
Primary Phone:	Primary Phone: PLANNING &
Alternate Phone:	Alternate Phone: DESIGN SERVICES
Email:	Email:
<u>Certification Statement</u> : A certification statement must be subject property is (are) a limited liability company, corporation, p owner(s) of record sign(s) the application.	e submitted with any application in which the owner(s) of the artnership, association, trustee, etc., or if someone other than the
I,, in my ca	apacity as, hereby representative/authorized agent/other
certify that	
is the subject of this application and that I am authorize	eed to sign this application on behalf of the owner(s).
Signature:	Date:

I understand that knowingly providing false information on this application may result in any action taken hereon being declared null and void. I further understand that pursuant to KRS 523.010, et seq. knowingly making a material false statement, or otherwise providing false information with the intent to mislead a public servant in the performance of his/her duty is punishable as a Class B misdemeanor.

> Page 2 of 4 19 COA 1101

## Please submit the completed application along with the following items:

Red	quired for every application:
	Land Development Report <sup>1</sup>
	Current photographs showing building front, specific project area, and surrounding buildings
	Elevations, pictures, samples, brochures, or other technical data describing materials, such as windows, doors, roofing, fencing, etc. to be used in the renovation or replacement
Site	e and Project plan: (required for building additions, new structures and fencing)
	Site plan drawn to scale with dimensions, as applies to the project, indicating property lines, structures, landscaping, fencing, and parking
	Floor plans drawn to scale with dimensions and each room labeled
	<u>Elevation drawings</u> (a drawing showing exterior walls) <i>drawn to scale</i> with dimensions. For fencing, only photos/drawings of the proposed fence are required.
Col	mmittee Review Only mmittee reviews may be required due to the complexity of the case. The necessity of these items will be ermined by staff upon review. Projects requiring committee level review include construction of new Idings, demolition, and projects that vary widely from design guidelines.
	Two sets of 11"x17" format site plans drawn to scale with dimensions
	Two sets of 11"x17" elevation drawings to scale with dimensions
	Two sets of 11"x17" landscaping drawings to scale with dimensions
	One set of mailing label sheets for: 1 <sup>st</sup> tier Adjoining Property Owners (APOs) <sup>3</sup> , owners, applicants, contacts, and Case Manager. Applicant is responsible for mailing.
	One copy of the mailing label sheets  HECEIVED
	APR 09 2019
Re	PLANNING & Sources: DESIGN SERVICES
1.	For a Land Development Report, go to the following website and enter address in the search bar. After the map zooms to the location, click on the icon that looks like the letter "d" in a green circle. Print report. <a href="https://www.lojic.org/lojic-online">https://www.lojic.org/lojic-online</a>
2.	Deeds and plats can be found at the Jefferson County Clerk's Office (527 West Jefferson Street , 2 <sup>nd</sup> fl, 502-574-6220. Many deeds, plats and other records are available online at: <a href="https://search.jeffersondeeds.com/">https://search.jeffersondeeds.com/</a>
3.	Adjoining property ownership information can be found at the Property Valuation Administrator (PVA) office at 531 Court Place, Suite 504 or via their website: <a href="https://jeffersonpva.ky.gov/property-search/">https://jeffersonpva.ky.gov/property-search/</a>
4.	View agency comments at: <a href="http://portal.louisvilleky.gov/codesandregs/mainsearch">http://portal.louisvilleky.gov/codesandregs/mainsearch</a> . Enter your case number in the 'Permit/Case/Docket Number' search bar and then select your case under the 'Application Number' tab.

Page 3 of 4 /9 COA 110 /

#### **Submittal Instructions:**

Applications are due on Fridays at 5:00 p.m. Once complete, please bring the application and supporting documentation to: Planning and Design Services, located at 444 South 5<sup>th</sup> Street, Suite 300. For more information, call (502) 574-6230 or visit <a href="https://louisvilleky.gov/government/planning-design/">https://louisvilleky.gov/government/planning-design/</a>

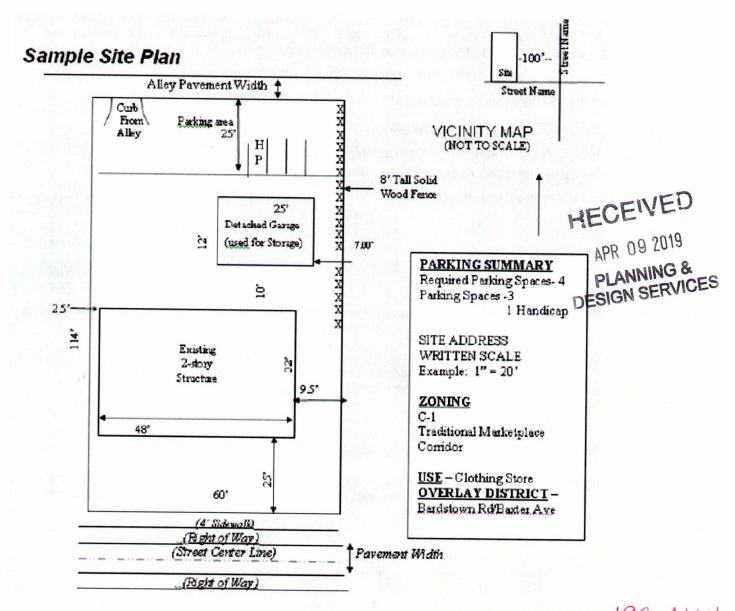
### **Definitions:**

Certificate of Appropriateness: A project involving physical changes to the exterior of a building, structure, or property designated as a local landmark or located within a local preservation district shall require prior approval in the form of a Certificate of Appropriateness. An approval requires substantial conformance to design guidelines established for each landmark and district. The design guidelines, along with other information regarding local preservation districts, may be found at the website of the Landmarks and Preservation Districts Commission:

https://louisvilleky.gov/government/planning-design/historic-preservation-landmarks-and-overlay-districts


Overlay District Permit: A project involving physical changes to the exterior of a building, structure, or property within an overlay district shall require prior approval in the form of an Overlay Permit. An approval requires substantial conformance to design guidelines established for each overlay district. The design guidelines, along with other information regarding overlay districts, may be found at the following website:


<a href="https://louisvilleky.gov/government/planning-design/historic-preservation-landmarks-and-overlay-districts">https://louisvilleky.gov/government/planning-design/historic-preservation-landmarks-and-overlay-districts</a>





SIGN SEBNICES
WHO SO SO SO SO SECEINED





IGN SEKNICES
TANNING 8

OB 5018

CEINED

