ORDINANCE NO. 054, SERIES 2019

AN ORDINANCE CLOSING SENTIMENTAL LANE AND BEING IN LOUISVILLE METRO (CASE NO. 18STREETS1018).

SPONSORED BY: COUNCILWOMAN MADONNA FLOOD

WHEREAS, the Louisville Metro Planning Commission, as set forth in its minutes

and records of Case No. 18STREETS1018, has recommended to the Legislative

Council of the Louisville/Jefferson County Metro Government (the "Council") that closing

Sentimental Lane, being in Louisville Metro, be approved since the closure complies

with the goals, objectives and plan elements of the Comprehensive Plan and the Land

Development Code; and

WHEREAS, the Council concurs in and adopts the findings of the Planning

Commission in Case No. 18STREETS1018 and approves and accepts the

recommendation of the Planning Commission as set out in said minutes and records.

NOW THEREFORE BE IT ORDAINED BY THE LEGISLATIVE COUNCIL OF THE LOUISVILLE/JEFFERSON COUNTY METRO GOVERNMENT AS FOLLOWS:

SECTION I: That Sentimental Lane, being in Louisville Metro, as more

particularly described in the minutes and records of the Planning Commission in Case

No. 18STREETS1018 and as shown on the attached street closure plat be closed,

subject to all existing easements of record and all existing utility easements or rights

enjoyed by said utility companies as the result of being located in, on or over said right-

of-way.

**SECTION II:** This Ordinance shall take effect upon its passage and approval.

H. Stephen Ott

Metro Council Clerk

David James

President of the Council

Greg Fischer Mayor

5/6/iq
Approval Date

### APPROVED AS TO FORM AND LEGALITY:

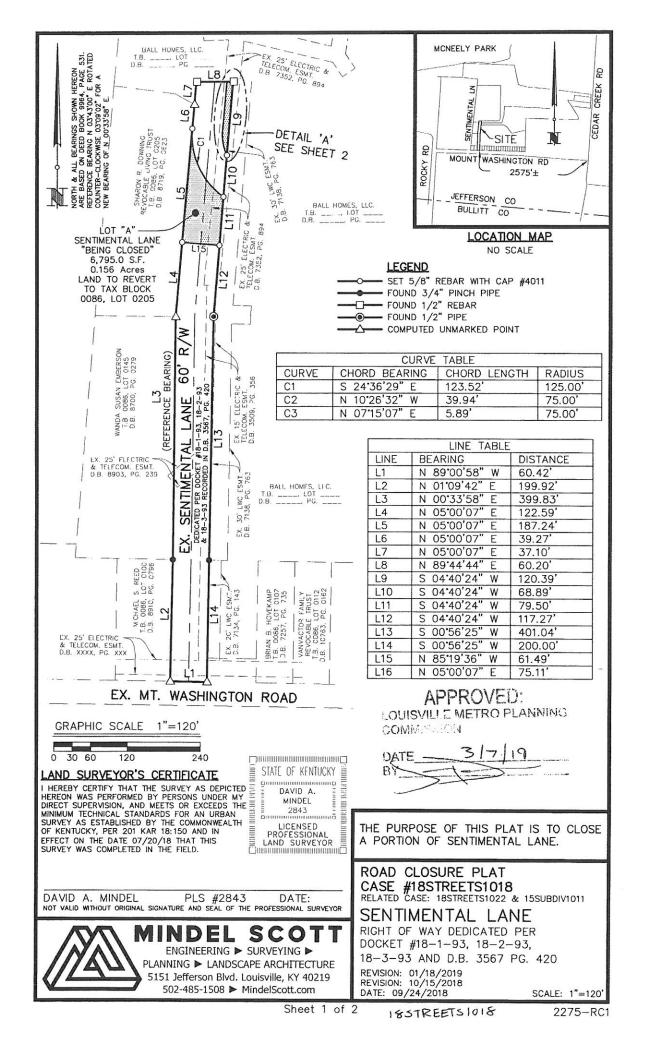
Michael J. O'Connell Jefferson County Attorney

By: Landymitty

O-108-19 - Street Closure at Sentimental Lane (4-1-19).docx (pbw)

LOUISVILLE METRO COUNCIL READ AND PASSED

April 25, 2019



### **LEGEND**

SET 5/8" REBAR WITH CAP #4011

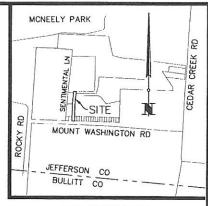
FOUND 3/4" PINCH PIPE

FOUND 1/2" REBAR

- FOUND 1/2" PIPE COMPUTED UNMARKED POINT

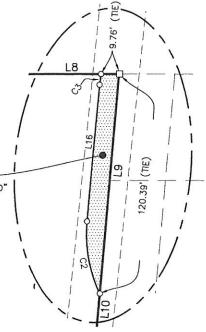
	LINE TABLE	
LINE	BEARING	DISTANCE
L1	N 89'00'58" W	60.42'
L2	N 01'09'42" E	199.92
L3	N 00'33'58" E	399.83'
L4	N 05'00'07" E	122.59
L5	N 05'00'07" E	187.24
L6	N 05'00'07" E	39.27'
L7	N 05'00'07" E	37.10'
L8	N 89'44'44" E	60.20'
L9	S 04'40'24" W	120.39'
L10	S 04'40'24" W	68.89'
L11	S 04'40'24" W	79.50'
L12	S 04'40'24" W	117.27
L13	S 00'56'25" W	401.04
L14	S 00'56'25" W	200.00'
L15	N 85'19'36" W	61.49'
L16	N 05'00'07" E	75.11'





#### LOCATION MAP

NO SCALE



LOT "B" SENTIMENTAL LANE "BEING CLOSED" 1,101.7 S.F. / 0.025 ACRES
LAND TO REVERT TO TAX BLOCK 0086, LOT 0200 AND LOT 201

CURVE TABLE				
CURVE	CHORD BEARING	CHORD LENGTH	RADIUS	
C1	S 24°36'29" E	123.52'	125.00'	
C2	N 10'26'32" W	39.94'	75.00'	
C3	N 07'15'07" E	5.89'	75.00'	

DETAIL "A" NO SCALE

# GRAPHIC SCALE 1"=40' 10 20

### LAND SURVEYOR'S CERTIFICATE

HEREON WAS PERFORMED BY PERSONS UNDER MY DIRECT SUPERVISION, AND MEETS OR EXCEEDS THE MINIMUM TECHNICAL STANDARDS FOR AN URBAN SURVEY AS ESTABLISHED BY THE COMMONWEALTH OF KENTUCKY, PER 201 KAR 18:150 AND IN EFFECT ON THE DATE O7/20/18 THAT THIS SURVEY WAS COMPLETED IN THE FIELD.



APPROVED:

LOUISVILLE METRO PLANNING COMMISSION



THE PURPOSE OF THIS PLAT IS TO CLOSE A PORTION OF SENTIMENTAL LANE.

ROAD CLOSURE PLAT

CASE #18STREETS1018
RELATED CASE: 18STREETS1022 & 15SUBDIV1011

## SENTIMENTAL LANE

RIGHT OF WAY DEDICATED PER DOCKET #18-1-93, 18-2-93, 18-3-93 AND D.B. 3567 PG. 420

REVISION: 10/15/2018 DATE: 09/24/2018

SCALE: 1"=40'

DAVID A. MINDEL PLS #2843 DATE:
NOT VALID WITHOUT ORIGINAL SIGNATURE AND SEAL OF THE PROFESSIONAL SURVEYOR



# MINDEL SCO

ENGINEERING ▶ SURVEYING ▶ PLANNING ► LANDSCAPE ARCHITECTURE 5151 Jefferson Blvd. Louisville, KY 40219 502-485-1508 ► MindelScott.com