Louisville Metro Planning Commission Public Hearing – June 6, 2019 Louisville Metro Land Development & Transportation Committee - May 17, 2019 and April 25, 2019 Neighborhood Meeting - February 28, 2019

Docket No. 19ZONE1011

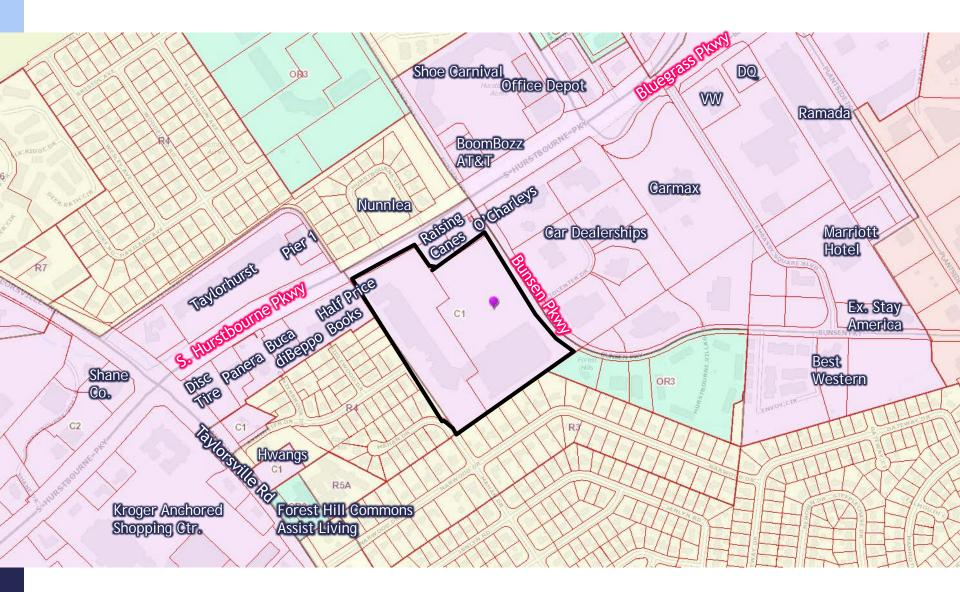
Proposed zone change from C-1 to C-2 to allow an indoor fun park/entertainment venue and other similar uses on approximately 21.7 acres within the Town Fair Shopping Center (the former Wal-Mart building and retail center) located at 1915 & 1917 S. Hurstbourne Parkway



## **INDEX**

- 1. LOJIC Zoning Map
- 2. Aerial photographs of the site and surrounding area
- 3. Ground level photographs of the site and surrounding area
- 4. Neighborhood Meeting notice list map, letter to neighbors inviting them to the meeting and summary of meeting
- 5. Development Plan
- 6. Other C-2 Shopping Centers
- 7. Proposed additional binding elements
- 8. Statement of Compliance filed with the original zone change application with all applicable elements, goals, objectives, and policies of the 2040 Plan
- 9. Proposed findings of fact pertaining to compliance with the 2040 Plan

# LOJIC Zoning Map




# Aerial photograph of the site and surrounding area



# Ground level photographs of the site and surrounding area





## Photo of existing Town Fair Shopping Center from Bunsen Parkway.





Photo of existing Town Fair Shopping Center from S. Hurstbourne Lane. Walmart Supercenter is currently vacant.





Photo of existing, now vacant, Walmart Supercenter.



Photo of existing, now vacant, Walmart Supercenter.

## **TOWN FAIR CENTER**

SPACE	TENANT	SQ. FT
915	AVAILABLE	128,020 SF
925	Sally Beauty Supply	1,600 SF
927	Regency Finance	1,750 SF
931	VIP Nails and Spa	1,400 SF
1933	Kumon Learning Center	1,651 SF
934	Louisville Market Realtors	750 SF
935	Staples	23,578 SF
941	AVAILABLE	3,152 SF
941A	AVAILABLE	2,000 SF
947	Eyemart Family Vision Care Inc.	3,200 SF
949	Jenny Craig	2,500 SF
951	Through the Decades Sports Cards	6,000 SF
955	Michaels	19,500 SF
959	Tuesday Morning	11,250 SF
963	Petco	12,000 SF
969	Boost Mobile	1,540 SF
971	Saffire Vapor	1,600 SF
975	Jason's Deli	5,000 SF
977	GiGi's Cupcakes	1,400 SF
979	uBreakiFix	1,600 SF
983	AVAILABLE	2,800 SF
987	Shreeji Fast Food	2,000 SF
TOTAL	SQ. FT. GEND	234,291
Avai		thers

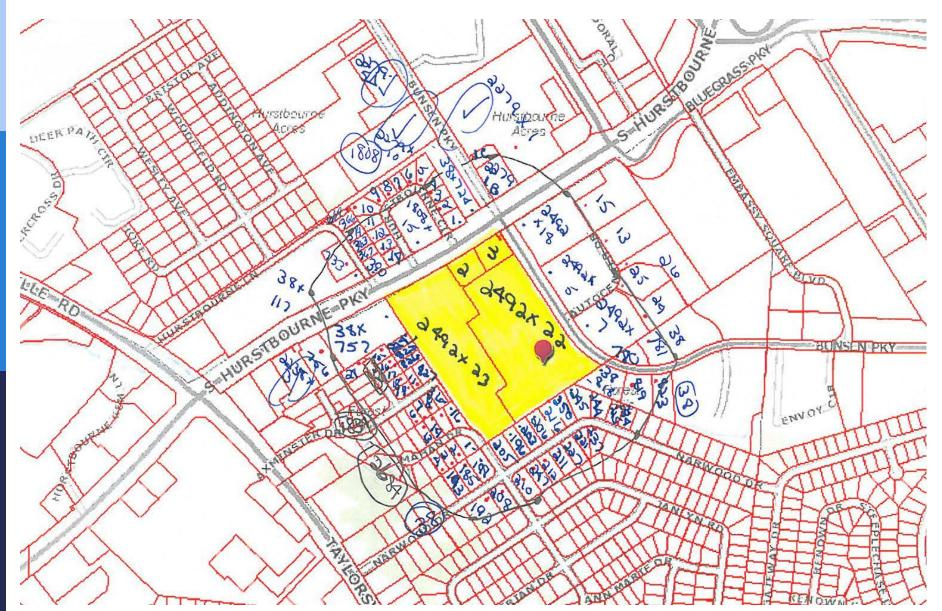


DISCLAIMER - This site plan is for general information purposes only and is not intended to constitute representations and warranties by Landlord as to the ownership of the real property depicted herein or the identity or nature of any occupants thereof.





Neighborhood Meeting notice list map, letter to neighbors inviting them to the meeting and summary of meeting Adjoining property owner notice list map wherein 91 neighbors plus those on the DPDS "interested party list" were invited to the neighborhood meeting and subsequent LD&T and Planning Commission public hearing.



ATTORNEYS AT LAW

1000 N. HURSTBOURNE PARKWAY • BUILDING INDUSTRY ASSOCIATION OF GREATER LOUISVILLE BLDG. • SECOND FLOOR • LOUISVILLE, KENTUCKY 40223 (502) 426-6688 • (502) 425-0561 (FAX) • WWW.BARDLAW.NET

Nicholas R. Pregliasco Direct dial: 426-0388, ext. 139 Email: NRP@BARDLAW.NET

February 12, 2019

Dear Neighbor,

#### Proposed change in zoning from C-1 to C-2 to allow an indoor fun RE: park/entertainment venue and other similar uses on approximately 21.7 acres at the Town Fair Shopping Center (the former Wal-Mart Supercenter) located at 1915 & 1917 S. Hurstbourne Parkway

We are writing to invite you to a meeting we have scheduled to present neighbors with our zone change plan to allow an indoor fun park/entertainment venue to be located as above.

Accordingly, we have filed a plan for pre-application review on Monday, February 11<sup>th</sup> with the Division of Planning and Design Services (DPDS) that has been assigned case number 19ZONE1011 and a case manager, Dante St.Germain. We would like to show and explain to neighbors this plan so that we might hear what thoughts, issues and perhaps even concerns you may have.

In that regard, a meeting will be held on Thursday, February 28<sup>th</sup> at 7:00 p.m. at Louisville Grace Community Church of the Nazarene located at 4308 Taylorsville Road.

If you cannot attend the meeting but have questions or concerns, please call me at 426-6688 or the land planning and engineering firm representative Mike Hill at 426-9374.

We look forward to seeing you.

Sincerely,

Nicholas Pregliasco

cc: Hon. Kenny Griffin, Mayor, City of Forest Hills Hon. Marilyn Parker, Councilman, District 18 Dante St. Germain, case manager with Division of Planning & Design Services Kevin Young & Mike Hill, land planners with Land, Design & Development, Inc. Tony Haslinger, Senior VP, applicant with Phillips Edison & Company

#### Neighborhood Meeting Summary

A neighborhood meeting was held on Thursday, February 28th at 7:00 p.m. at Louisville Grace Community Church of the Nazarene located at 4308 Taylorsville Road. Those in attendance included the applicant's representatives, Nick Pregliasco, attorney with Bardenwerper, Talbott & Roberts, and Mike Hill, land planner and engineer with Land Design & Development, Inc. There were 5 neighbors present at the meeting, along with the camera man from Wave 3 news that filmed part of the neighborhood meeting for the story that evening.

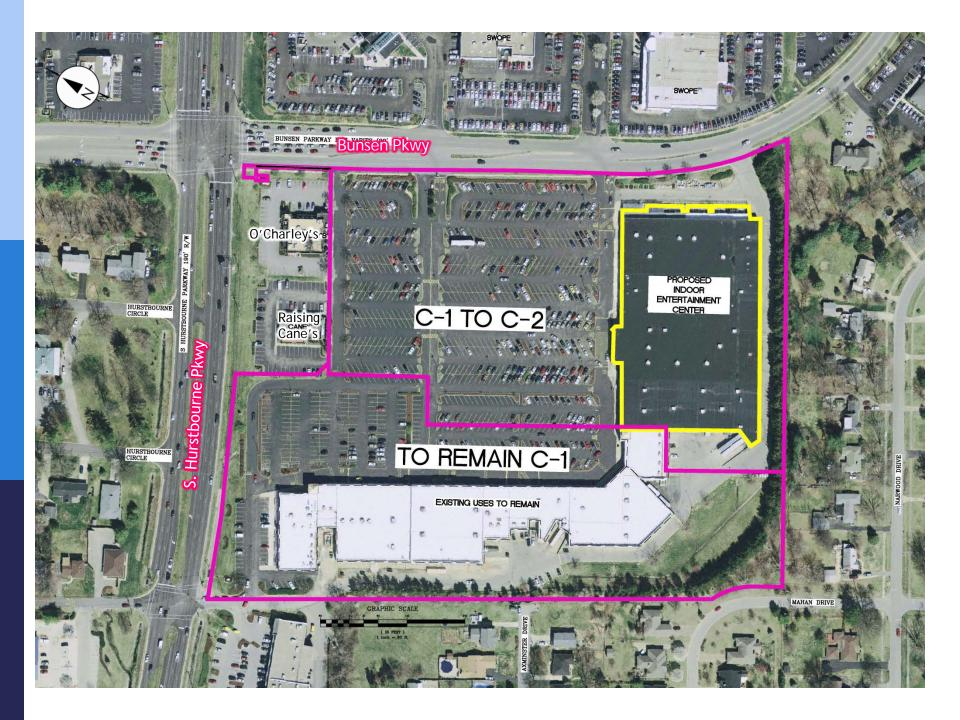
Nick Pregliasco showed a powerpoint presentation with aerial photographs, ground level photographs, the prior development plans, and the current plan. Nick explained the history of the property and the history of the surrounding properties in the area and their approvals. Nick explained the Walmart store closings nationwide of which three were here in Louisville Metro. Like the other centers, the landlords have been reeling to find a new tenant for the large big box space. There are no large retail users looking to expand or for new locations currently. As a result, this center, like the Blankenbaker site and the Poplar Level site, are in lease negotiations with different uses for all or a portion of the vacant space. In this case, a potential entertainment venue tenant is in lease negotiations, but would need C-2 zoning for the particular use. Nick explained that locally the practice had been to have entire centers like this zoned as C-2 providing 8 examples with pictures. Then, at some point the practice became to rezone centers to C-1 with only the portions of the center where C-2 uses were likely zoned as such. Nick explained the C-1 uses and the C-2 permitted uses and explained that the landlord does not want the center to deteriorate and is putting money into the center and would agree to bind out uses that would damage the center.

Thereafter, Nick and Mike Hill answered questions from those in attendance. Most of the questions centered around the potential impacts as far as noise that a change in use could cause. Many questions as to the specific uses this would allow were discussed with Nick and Mike taking notes of the uses in concern. The neighbors at the rear of the Walmart building mentioned that the original dense screening has become, even before the Walmart closing, a place for homeless to live. Concerns were voiced as to the potential for a dance club venue and biker bar. A neighbor asked why the zoning included the retail strip center of the building in addition to the Walmart building. Nick explained that there are currently 3 spaces in the retail strip vacant and quite a few of the tenants there have leases expiring very soon and the landlord is doing all it can to keep the vacancy from dropping thus damaging the overall center and the same potential future use binding elements would apply. There was discussion of the potential uses the landlord should approach for the center.

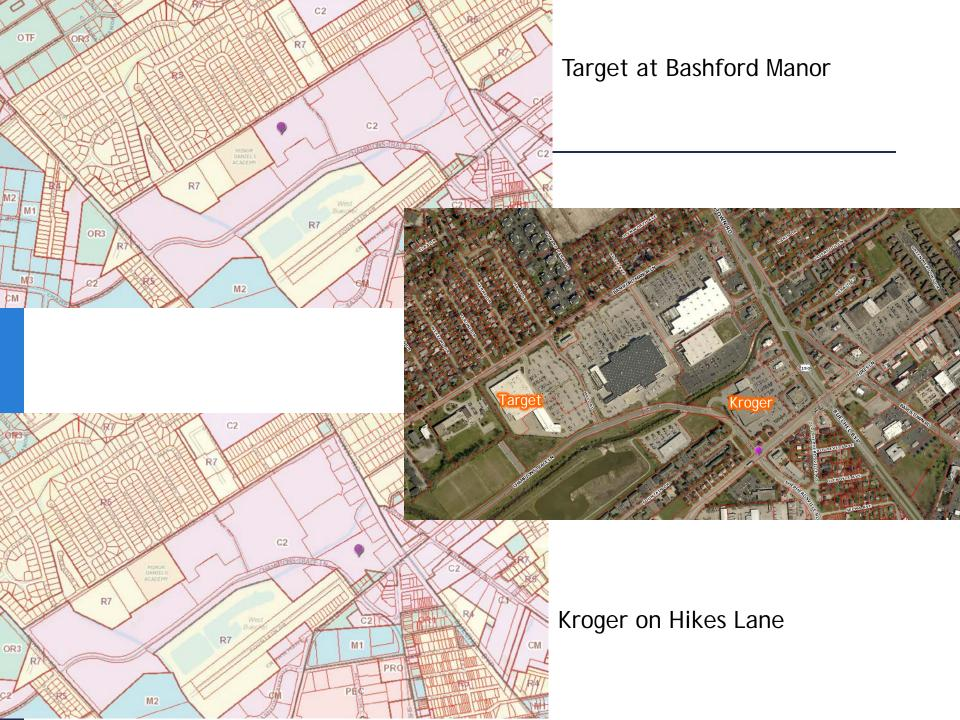
Because many questions related to the uses permitted, Nick agreed to email all in attendance the powerpoint presentation and the permitted uses in C-1 and C-2, which he did the following day.

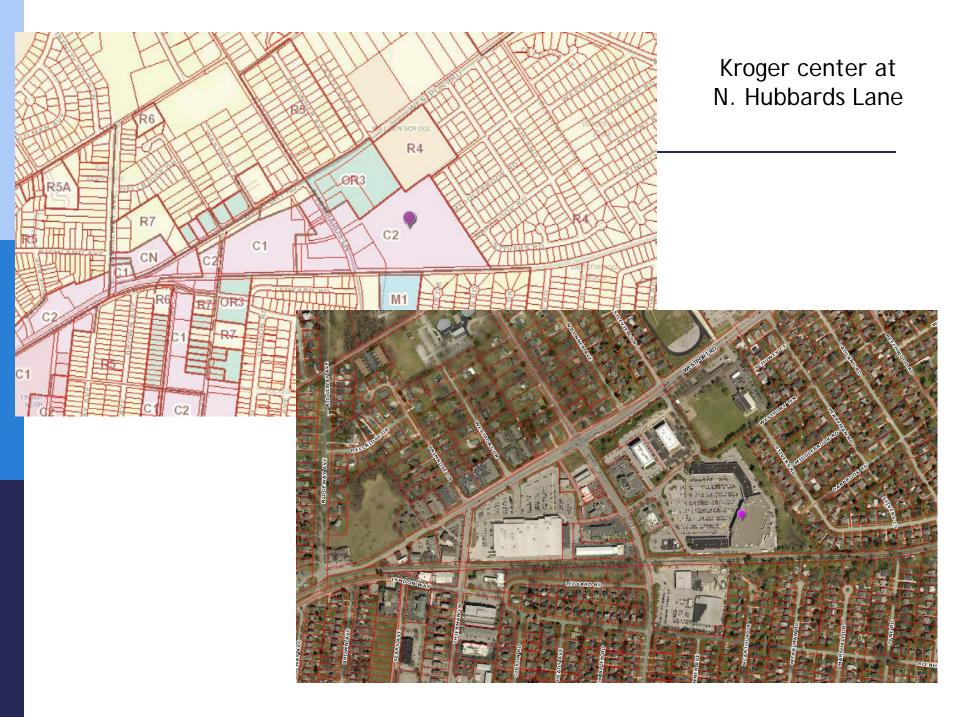
Nick

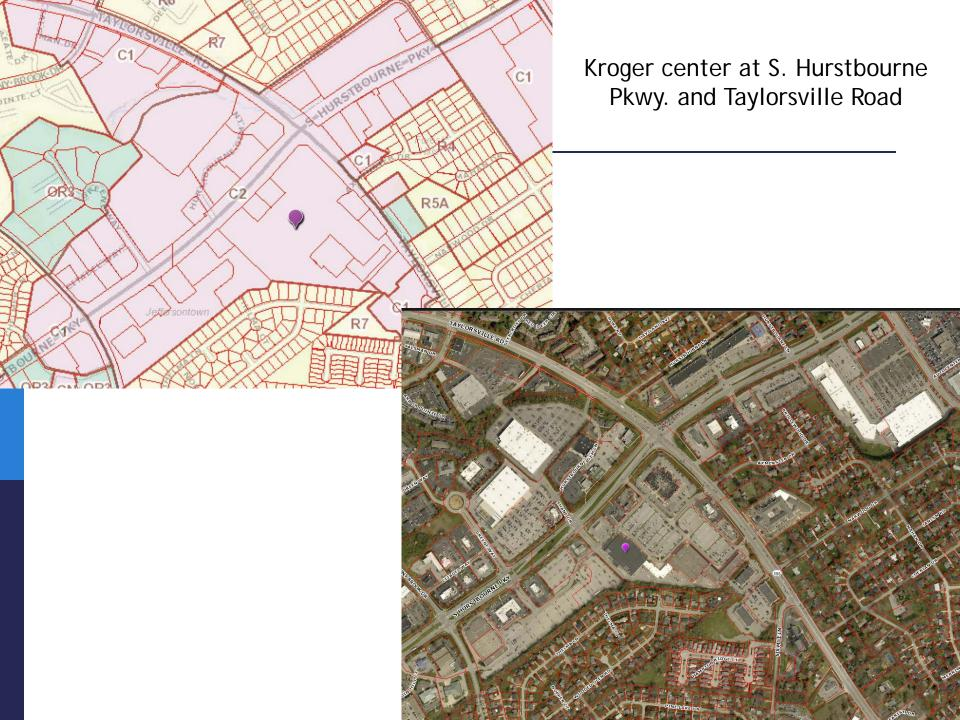
# **Development Plan**



# Other C-2 Shopping Centers











# Proposed Additional Binding Elements

# Proposed Additional Use Binding Element

- 1. The site shall not be used for the following prohibited uses:
  - a) Public passenger transportation terminal;
  - b) Boat sales with outside storage; and
  - c) Bingo hall and parlor.

Statement of Compliance filed with the original zone change application with all applicable plan elements, goals, objectives, and policies of the 2040 Plan

## BARDENWERPER, TALBOTT & ROBERTS, PLLC

- ATTORNEYS AT LAW -

1000 N. Hurstbourne Parkway • Building Industry Association of Greater Louisville Bldg. • Second Floor • Louisville, Kentucky 40223 (502) 426-6688 • (502) 425-0561 (fax) • www.Bardlaw.net

## <u>STATEMENT OF COMPLIANCE WITH ALL APPLICABLE GOALS, OBJECTIVES</u> <u>AND POLICIES OF THE PLAN 2040 COMPREHENSIVE PLAN</u>

Applicant:	Phillips Edison & Co. c/o Tony Haslinger
Owner:	Hurstbourne Townfair Station, LLC
Location:	1915 & 1927 S. Hurstbourne Parkway
Proposed Use:	Indoor Fun Park/Entertainment Venue
Engineers, Land Planners and Landscape Architects:	Land Design & Development, Inc.
Request:	Zone change from C-1 to C-2

## **COMMUNITY FORM**

Goal 1 – Guide the form and design of development to respond to distinctive physical, historic and cultural qualities.

The proposed zone change and detailed district development plan (DDDP) complies with applicable Objectives a, b, c, & f and applicable Policies 1, 2.1, 3.1.8, 4, 5, 6, 7, 8, 9, 10, 11, 12, 13, 14, 17, 18, 19, 20, 23, 27 & 28 as follows:

The proposed change in zoning to C-2 complies with Goal 1 in several ways. First, this development will take an existing vacant C-1 building and modify same only to the extent of allowing C-2 uses which is consistent with the Suburban Marketplace Form and will continue to allow property to provide medium and high intensity retail services to serve the surrounding suburban residential areas. The "anchor" tenant of this development was a Walmart Center that closed as part of a massive nationwide store closing announcement wherein two other Louisville Metro Walmart stores closed. The property also contains other retail, strip center uses drawn to the property due to the now vacant anchor tenant building. The rezoning will repurpose the building to allow it to adapt to a rapidly changing retail, commercial landscape wherein large ("big box") stores are converted to new uses for new tenants. This proposal's new use is an "entertainment complex" to anchor the development for the future. The new use will continue to drive retail traffic to support the remaining retail stores in the center and position the overall property to adapt readily now and in the future to new market demands. While the applicant would love to find a new large big box retail like the other similar grocery or Walmart anchored centers in Louisville, none are looking to open new stores. One of the reasons is the retail market's shift from traditional brick-and-mortar stores to the online retail environment. At the same time, the rezoning will allow the center to survive and continue to serve the suburban area in a robust and healthy commercial manner fulfilling the Suburban Marketplace goals. The

property will continue to have connected and shared parking along with sidewalks promoting pedestrian and bicycle use consistent with the Suburban Marketplace goal.

The development and proposed zone change will remain compatible with the scale and site design of nearby existing developments because virtually no physical changes are being proposed to the already developed center and many of the neighboring developments were built after the subject center. In Louisville Metro, the standard practice had been to rezone an entire big box anchored center like this one to C-2 rather than C-1 with many existing in the Louisville Metro area. Then, at some point, this practice changed with only certain portions of these centers zoned C-2 (often the outlots). In this situation, the applicant is in the process of investing significant money into this center in order to keep it from declining like some others have with the loss of a tenant like Walmart, and as a result will propose use binding elements to prohibit some of the objectionable uses which may concern those in the area.

The property will continue to allow a mixture of densities through the expansion of the allowable uses with the negotiated buffers from the original rezoning already in place with landscaping fully developed. As a result, the appropriate buffers are already in place such that this rezoning will not cause the expansion of the Suburban Marketplace into residential areas. The proposed rezoning will continue to locate the higher density and intensity uses near the major arterial and primary collector of Hurstbourne Pkwy. and Bunsen Pkwy., and it will place the employment uses near existing infrastructure and public transportation which already exists. The potential adverse impacts, such as noise, lighting and traffic will continue to be mitigated through the use of buffers, setbacks and compliance with the Land Development Code with virtually no change from what existing as a Walmart center. Finally, the use of the entertainment venue will promote mixed use development and utilization of the large site located in the Suburban Marketplace responding to the distinctive physical, historic, and cultural qualities of the area.

Goal 2 – Encourage sustainable growth and density around mixed-use centers and corridors. The proposed zone change and DDDP complies with applicable Objectives b & d and Policies 1, 2, 5, 6, 7, 9, 10, 12 13, 14, 15, 16, & 17 as follows:

The proposed change in zoning from C-1 to C-2 to allow additional uses will encourage sustainable growth and avoid the above referenced potential decline and will continue to provide density around a mixed-use center and along commercial corridors by placing density compatible with the Suburban Marketplace and existing infrastructure. The design and density are appropriate with adjacent uses that will serve the needs of the surrounding community as they will not change from what exists at the site other than the potential use. The development will be compact in an activity center resulting in efficient land use and it will take advantage of and compliment cost-effective infrastructure investment. The mixture of compatible uses will reduce traffic and limit trips for customers and users of the site. The development will reuse and rehabilitate a "big box" Walmart Store to prevent that building and the entire site from deteriorating and becoming a vacant, underused or unused activity center. This is because the applicant is not only trying to fill the vacant Walmart building, but also to lease the vacant space in the remaining retail buildings and keep the existing tenants from leaving. The plan will provide neighborhood serving retail and entertainment uses, all of which will share entrance and parking facilities so that there will be no change in traffic and no change to the number of curb

cuts currently serving the site, all of which will also continue to be accessible by pedestrian and bicycle traffic.

Goal 3 – Enhance neighborhood by protecting and integrating open space, watershed and other natural resources.

The proposed zone change and DDDP complies with applicable Objectives a, c & d and Policies 9, 10 & 12 as follows:

The proposed development plan will enhance the surrounding neighborhoods by not diminishing any open space or natural resources. The zoning change will not impact any flood prone areas, nor will it impact any wet or permeable soils or steep slopes. The proposal avoids any change in topography and does not increase any environmental changes or damage. The landscape buffers and setbacks will continue to provide the community transitions between the site and the surrounding residential properties. Moreover, the existing detention basins will continue to limit any issues with flooding or standing water with no new impervious surface proposed, while respecting the natural features of the property and protecting the health, safety and welfare of the adjacent properties and future uses of the development.

*Goal* 4 – *Promote and preserve the historic and archaeological resources that contribute to our authenticity.* 

The proposed zone change and DDDP complies with applicable Objective b and Policies 1 & 2 as follows:

The rezoning and development plan will preserve the existing buildings and use of the retail activity center through interior renovations and cosmetic exterior improvements resulting from the adaptive reuse of the large "big box" Walmart building.

## MOBILITY

*Goal 1 – Implement an accessible system of alternative transportation modes.* 

The proposed zone change and DDDP complies with applicable Objectives a, b, c & e and Policies 1, 3, 4, 7 & 14 as follows:

The development plan evidences the current existing physical condition of the property which contains an accessible system of alternative transportation modes of travel through sidewalks and connections between the uses for bicycles and pedestrian traffic. The site is served by public transportation through multiple TARC bus lines adjacent to the property. The entire development with entertainment and retail uses are located on a major arterial of Hurstbourne Pkwy. and a primary collector of Bunsen Pkwy., encouraging efficient access and minimizing distances of travel. It also continues to place higher density and intensity near existing commercial corridors and along the major arterial and primary collector with TARC service available.

## Goal 2 – Plan, build and maintain a safe, accessible and efficient transportation system.

The proposed zone change and DDDP complies with applicable Objectives a, b, c & d and Policies 1, 2, 4, 5, 6, 7, & 8 as follows:

The development plan complies with the objectives and policies of Goal 2 by promoting safe, accessible and efficient transportation uses by accommodating pedestrian, bicycle and vehicular access through the connected lots and accessible rights-of-way between the lots which are already part of the development. The site distances for the curb cuts will not change and are adequate for the area. The internal circulation of pedestrian and vehicular traffic is appropriate with the connected walkways and shared access, parking, etc. The entrances are compatible with surrounding development and aesthetically pleasing to adjacent areas with the applicant proposing to install a new monument sign to replace the current Walmart sign.

## Goal 3 – Encourage land use and transportation patterns that connect Louisville Metro and support future growth.

The proposed zone change and DDDP complies with applicable Objectives a, b, c, & d and Policies 1, 2, 3, 4, 5, 7, 10, 12, 14, 17, 18, 20 & 24 as follows:

The development plan complies with the objectives and policies of Goal 3 by providing walking and bicycling opportunities with the sidewalks and interconnected walkways and by providing a mix of complimentary neighborhood serving businesses, services and reducing miles travelled by car by providing the activity center the tools to survive into the future. The plan will not burden the transportation network but will allow the site to continue to be consistent with the purpose of the Suburban Marketplace. The plan is consistent with long range transportation plans of the community. The parking requirements of the site consider the density of the use and the character and pattern of the Form District in that it will continue to serve the community in the same way that it currently serves, with the only change being replacing some retail uses with new retail uses such as entertainment. The existing curb cuts, including the recently added right in/right out on Hurstbourne Parkway will fulfill the policy of joint access for development sites. The plan also satisfies the policy of supporting biking and pedestrian travel by providing for those modes of access.

## **COMMUNITY FACILITIES**

*Goal 2 – Plan for community facilities to improve quality of life and meet anticipated growth.* The proposed zone change and DDDP complies with applicable Objective b and Policies 1, 2, & 3 as follows:

This development plan is not a community facilities plan, but it does locate development in areas currently served by existing infrastructure, it has adequate water supply and access to sewers so as to not burden existing or future community facilities.

## ECONOMIC DEVELOPMENT

Goal 1 – Provide an economic climate that improves growth, innovation, investment and opportunity for all.

The proposed zone change and DDDP complies with applicable Objectives a, c, d, f & h and Policies 3, 7, & 9 as follows:

This development plan complies with Goal 1 of Economic Development as it provides economic climate that improves growth, innovation, and investment opportunity for all by reusing and redeveloping a retail property for different, but similar, uses serving the surrounding community.

It locates these new potential uses in an area with existing infrastructure in an efficient manner increasing economic opportunities in the area. It will also provide opportunities to small businesses by replacing the "anchor" tenant with another large user thereby increasing economic opportunity to business owners and employment.

Goal 2 – Cultivate a vibrant, unique city that attracts, retains, and develops a highly-skilled workforce.

The proposed zone change and DDDP complies with applicable Objectives a, b, c, d & f and Policies 1, 3, 4, 5, & 7 as follows:

This development plan complies with Goal 2 of Economic Development as it enhances the quality of life in the area by reusing and readapting the current use which is very difficult to replace in the current retail market environment, while at the same time protecting and improving the economic value of the surrounding areas by assisting the economic viability of the activity center. It also satisfies the goal and policy of infill development to take advantage of the existing infrastructure.

## LIVABILITY

Goal 1 – Protect and enhance the natural environment and integrate it with the built environment as development occurs.

The proposed zone change and DDDP complies with applicable Objectives d & e and Policies 7, 12, 17 23, 25, 26, 27, 28, 31, 32, 35, & 39 as follows:

The development plan complies with the objectives and policies of Goal 1 of Livability element in that it provides pedestrian and bicycle connectivity while not creating new traffic for the area. It also will continue to deal with any impacts to drainage associated with the site through the use of detention basins accounting for the impervious surface. Landscaping will be added where necessary and required under the Land Development Code to reduce the impacts of the site to nearby residential uses.

## Goal 2 – Ensure equitable health and safety outcomes for all.

The proposed zone change and DDDP complies with applicable Objectives a, b, c & d and Policy 8 as follows:

The development plan complies with the objectives and policies of Goal 2 of Livability element by dramatically allowing the activity center to transition from the changing retail marketplace benefitting the nearby residences and businesses by preventing what will otherwise become shuttered stores and a potentially blighted site.

*Goal 3 – Ensure equitable access to land use planning and Policy-making resources.* The proposed zone change and DDDP complies with applicable Objective c and Policies 1, 2, & 4 as follows:

The development plan complies with the objectives and policies of Goal 3 of Livability element providing equitable access to the land use planning and policy resources by providing the surrounding residents and property owners notice of the development changes, notice of all public meetings, by providing the neighborhood meeting, and providing an opportunity for area involvement in the plan design and sought-after zoning changes.

*Goal 4 – Integrate sustainability and resilience in community planning processes.* The proposed zone change and DDDP complies with applicable Objectives a, b, c, e & f and Policies 1, 2, & 8 as follows:

The development plan complies with the objectives and policies of Goal 4 of Livability element by providing and enhancing choices for mobility and encouraging clean air by reducing miles driven by providing needed services to an area needing such services. It also provides needed entertainment and retail services in and along high capacity transit corridors of Hurstbourne Pkwy. and Bunsen Pkwy., supporting public transportation with the medium and high intensity uses.

## HOUSING

The proposed zone change and DDDP complies with applicable Objectives and applicable Policies of Goal 1, 2, & 3 as it creates and locates necessary services and employment opportunities in an existing activity center near residential areas, thereby strengthening and supporting the housing in the area. This use will facilitate connected and mixed-use areas and ensure long term affordability and living options for all in the community.

\* \* \*

For all of these and other reasons set forth on the Detailed District Development Plan/preliminary subdivision plan accompanying this application and in accordance with evidence to be presented at Planning Commission public hearings, this application will comply with all other applicable Objectives and Policies of the Plan 2040 Comprehensive Plan.

Respectfully submitted,

## BARDENWERPER, TALBOTT & ROBERTS, PLLC

Bardenwerper Talbott & Roberts, PLLC 1000 N. Hurstbourne Parkway, Second Floor Louisville, KY 40223 (502) 426-6688

# Proposed findings of fact pertaining to compliance with the 2040 Plan

## BARDENWERPER, TALBOTT & ROBERTS, PLLC

- ATTORNEYS AT LAW -

1000 N. HURSTBOURNE PARKWAY • BUILDING INDUSTRY ASSOCIATION OF GREATER LOUISVILLE BLDG. • SECOND FLOOR • LOUISVILLE, KENTUCKY 40223 (502) 426-6688 • (502) 425-0561 (FAX) • WWW.BARDLAW.NET

## <u>PROPOSED FINDINGS OF FACT REGARDING COMPLIANCE WITH ALL</u> <u>APPLICABLE GUIDELINES AND POLICIES OF THE CORNERSTONE 2040</u> <u>COMPREHENSIVE PLAN</u>

Applicant:	Phillips Edison & Co. c/o Tony Haslinger
Owner:	Hurstbourne Townfair Station, LLC
Location:	1915 & 1927 S. Hurstbourne Parkway
Proposed Use:	Indoor Fun Park/Entertainment Venue
Engineers, Land Planners and Landscape Architects:	Land Design & Development, Inc.
Request:	Zone change from C-1 to C-2

The Louisville Metro Planning Commission, having heard testimony before its Land Development & Transportation Committee, in the Public Hearing held on June 6, 2019 and having reviewed evidence presented by the applicant and the staff's analysis of the application, make the following findings:

## **COMMUNITY FORM**

Goal 1 – Guide the form and design of development to respond to distinctive physical, historic and cultural qualities.

WHEREAS, the proposed zone change and detailed district development plan (DDDP) complies with applicable Objectives a, b, c, & f and applicable Policies 1, 2.1, 3.1.8, 4, 5, 6, 7, 8, 9, 10, 11, 12, 13, 14, 17, 18, 19, 20, 23, 27 & 28 because, this development will take an existing vacant C-1 building and very slightly modify same only to the extent of allowing C-2 uses which is consistent with the Suburban Marketplace Form and will continue to allow property to provide medium and high intensity retail services to serve the surrounding suburban residential areas as the "anchor" tenant of this development was a Walmart Center that closed as part of a massive nationwide store closing announcement wherein two other Louisville Metro Walmart stores closed; the property also contains other retail, strip center uses originally drawn to the property because of the now vacant anchor tenant building; the rezoning will repurpose the building to allow it to adapt to a rapidly changing retail, commercial landscape wherein large ("big box") stores are converted to new uses for new tenants; this proposal's new use is an "entertainment complex" to anchor the development for the future; the new use will drive retail traffic to support the remaining retail stores in the center and position the overall property to adapt now and in the future to new market demands; one of the difficulties in finding a new similar tenant is the retail market's shift from traditional brick-and-mortar stores to the online retail environment and the rezoning will allow the center to survive and continue to serve the suburban area in a commercial manner fulfilling the Suburban Marketplace goals; the property will continue to have connected and shared parking along with sidewalks promoting pedestrian and bicycle use consistent with the Suburban Marketplace goal; and

WHEREAS, the development and proposed zone change will remain compatible with the scale and site design of nearby existing developments because virtually no physical changes are being proposed to the already developed center and many of the neighboring developments were built after the subject center; in this situation, the applicant is in the process of investing money into this center in order to keep it from declining like some others have with the loss of a tenant like Walmart, and as a result will propose use binding elements to prohibit some of the objectionable uses which may concern those in the area; and

WHEREAS, the property will continue to allow a mixture of densities through the expansion of the allowable uses with the negotiated buffers from the original rezoning already in place with landscaping fully developed; as a result, this rezoning will not cause the expansion of the Suburban Marketplace into residential areas; the proposed rezoning will continue to locate the higher density and intensity uses near the major arterial and primary collector of Hurstbourne Pkwy. and Bunsen Pkwy., and it will place the employment uses near existing infrastructure and public transportation which already exists; the potential adverse impacts, such as noise, lighting and traffic will continue to be mitigated through the use of buffers, setbacks and compliance with the Land Development Code with almost no change from what existed as a Walmart center; finally, the use of the entertainment venue will promote mixed use development and utilization of the site located in the Suburban Marketplace, responding to the objective of distinctive physical, historic, and cultural qualities of the area; and

### *Goal 2 – Encourage sustainable growth and density around mixed-use centers and corridors.*

WHEREAS, the proposed zone change and DDDP complies with applicable Objectives b & d and Policies 1, 2, 5, 6, 7, 9, 10, 12 13, 14, 15, 16, & 17 because the proposed change in zoning from C-1 to C-2 to allow additional uses will encourage sustainable growth and avoid the above referenced potential decline and will continue to provide density around a mixed-use center and along commercial corridors by placing density compatible with the Suburban Marketplace and existing infrastructure; the design and density are appropriate with adjacent uses that will serve the needs of the surrounding community as they will not change from what exists now at the site other than the potential use; the development will be compact in an activity center resulting in efficient land use and it will take advantage of and compliment cost-effective infrastructure investment; the mixture of compatible uses will reduce traffic and limit trips for customers and users of the site; the development will reuse and rehabilitate a "big box" Walmart Store to prevent that building and the entire site from deteriorating and becoming a vacant, underused or unused activity center; this is because the applicant is not only trying to fill the vacant Walmart building, but also to lease the vacant space in the remaining retail buildings and keep the existing tenants from leaving; the plan will provide neighborhood serving retail and entertainment uses, all of which will share entrance and parking facilities so that there will be no change in traffic and no change to the number of curb cuts currently serving the site, all of which will also continue to be accessible by pedestrian and bicycle traffic; and

Goal 3 – Enhance neighborhood by protecting and integrating open space, watershed and other natural resources.

WHEREAS, the proposed zone change and DDDP complies with applicable Objectives a, c & d and Policies 9, 10 & 12 because the proposed development plan will enhance the surrounding neighborhoods by not diminishing any open space or natural resources; the zoning change will not impact any flood prone areas, nor will it impact any wet or permeable soils or steep slopes; the proposal avoids any change in topography and does not increase any environmental changes or damage; the landscape buffers and setbacks will continue to provide the community transitions between the site and the surrounding residential properties; moreover, the existing detention basins will continue to limit any issues with flooding or standing water with no new impervious surface proposed, while respecting the natural features of the property and protecting the health, safety and welfare of the adjacent properties and future uses of the development; and

*Goal* 4 – *Promote and preserve the historic and archaeological resources that contribute to our authenticity.* 

**WHEREAS**, the proposed zone change and DDDP complies with applicable Objective b and Policies 1 & 2 because the rezoning and development plan will preserve the existing buildings and use of the retail activity center through interior renovations and cosmetic exterior improvements resulting from the adaptive reuse of the large "big box" Walmart building; and

## MOBILITY

*Goal 1 – Implement an accessible system of alternative transportation modes.* 

**WHEREAS,** the proposed zone change and DDDP complies with applicable Objectives a, b, c & e and Policies 1, 3, 4, 7 & 14 because the development plan evidences the current existing physical condition of the property which contains an accessible system of alternative transportation modes of travel through sidewalks and connections between the uses for bicycles and pedestrian traffic; the site is served by public transportation through multiple TARC bus lines adjacent to the property; the entire development with entertainment and retail uses are located on a major arterial of Hurstbourne Pkwy; and a primary collector of Bunsen Pkwy., encouraging efficient access and minimizing distances of travel; and it also continues to place higher density and intensity near existing commercial corridors and along the major arterial and primary collector with TARC service available; and

Goal 2 – Plan, build and maintain a safe, accessible and efficient transportation system.

WHEREAS, the proposed zone change and DDDP complies with applicable Objectives a, b, c & d and Policies 1, 2, 4, 5, 6, 7, & 8 because the development plan complies with the objectives and policies of Goal 2 by promoting safe, accessible and efficient transportation uses by accommodating pedestrian, bicycle and vehicular access through the connected lots and accessible rights-of-way between the lots which are already part of the development; the site distances for the curb cuts will not change and are adequate for the area; the internal circulation of pedestrian and vehicular traffic is appropriate with the connected walkways and shared access, parking, etc.; the entrances are compatible with surrounding development with the applicant proposing to install a new monument sign to replace the current Walmart sign; and

Goal 3 – Encourage land use and transportation patterns that connect Louisville Metro and support future growth.

**WHEREAS,** the proposed zone change and DDDP complies with applicable Objectives a, b, c, & d and Policies 1, 2, 3, 4, 5, 7, 10, 12, 14, 17, 18, 20 & 24 because the development plan complies with the objectives and policies of Goal 3 by providing walking and bicycling opportunities with the sidewalks and interconnected walkways and by providing a mix of complimentary neighborhood serving businesses, services and reducing miles travelled by car by providing the activity center the tools to survive into the future; the plan will not burden the transportation network but will allow the site to continue to be consistent with the purpose of the Suburban Marketplace; the plan is consistent with long range transportation plans of the community; the parking requirements of the site consider the density of the use and the character and pattern of the Form District in that it will continue to serve the community in the same way that it currently serves, with the only change being replacing some retail uses with new retail uses such as entertainment; the existing curb cuts, including the recently added right in/right out on Hurstbourne Parkway will fulfill the policy of joint access for development sites; and the plan also satisfies the policy of supporting biking and pedestrian travel by providing for those modes of access; and

## **COMMUNITY FACILITIES**

*Goal 2 – Plan for community facilities to improve quality of life and meet anticipated growth.* 

**WHEREAS**, the proposed zone change and DDDP complies with applicable Objective b and Policies 1, 2, & 3 because this development plan is not a community facilities plan, but it does locate development in areas currently served by existing infrastructure, it has adequate water supply and access to sewers so as to not burden existing or future community facilities; and

## ECONOMIC DEVELOPMENT

Goal 1 – Provide an economic climate that improves growth, innovation, investment and opportunity for all.

**WHEREAS**, the proposed zone change and DDDP complies with applicable Objectives a, c, d, f & h and Policies 3, 7, & 9 because this development plan complies with Goal 1 of Economic Development as it provides economic climate that improves growth, innovation, and investment opportunity for all by reusing and redeveloping a retail property for different, but similar, uses serving the surrounding community; it locates these new potential uses in an area with existing infrastructure in an efficient manner increasing economic opportunities in the area; it will also provide opportunities to small businesses in the area by replacing the "anchor" tenant with another large user thereby increasing economic opportunity to business owners and employment; and

Goal 2 – Cultivate a vibrant, unique city that attracts, retains, and develops a highly-skilled workforce.

**WHEREAS,** the proposed zone change and DDDP complies with applicable Objectives a, b, c, d & f and Policies 1, 3, 4, 5, & 7 because this development plan complies with Goal 2 of Economic Development as it enhances the quality of life in the area by reusing and readapting the current use which can be difficult to replace in the current retail market environment, while protecting the economic value of the surrounding areas by assisting the economic viability of the activity center; and it also satisfies the goal and policy of infill development to take advantage of the existing infrastructure; and

## LIVABILITY

Goal 1 – Protect and enhance the natural environment and integrate it with the built environment as development occurs.

WHEREAS, the proposed zone change and DDDP complies with applicable Objectives d & e and Policies 7, 12, 17 23, 25, 26, 27, 28, 31, 32, 35, & 39 because the development plan complies with the objectives and policies of Goal 1 of Livability element in that it provides pedestrian and bicycle connectivity while not creating new traffic for the area; it also will continue to deal with any impacts to drainage associated with the site through the use of detention basins accounting for the impervious surface; and landscaping will be added where necessary and required under the Land Development Code to reduce the impacts of the site to nearby residential uses; and

## Goal 2 – Ensure equitable health and safety outcomes for all.

**WHEREAS,** the proposed zone change and DDDP complies with applicable Objectives a, b, c & d and Policy 8 because the development plan complies with the objectives and policies of Goal 2 of Livability element by allowing the activity center to transition with the changing retail marketplace to a new use benefitting the nearby residences and businesses by preventing what will otherwise become vacant buildings; and

## Goal 3 – Ensure equitable access to land use planning and Policy-making resources.

**WHEREAS**, the proposed zone change and DDDP complies with applicable Objective c and Policies 1, 2, & 4 because the development plan complies with the objectives and policies of Goal 3 of Livability element providing equitable access to the land use planning and policy resources by providing the surrounding residents and property owners notice of the development changes, notice of all public meetings, by providing the neighborhood meeting, and providing an opportunity for area involvement in the plan design and sought-after zoning changes; and

## *Goal* 4 – *Integrate sustainability and resilience in community planning processes.*

**WHEREAS,** the proposed zone change and DDDP complies with applicable Objectives a, b, c, e & f and Policies 1, 2, & 8 because the development plan complies with the objectives and policies of Goal 4 of Livability element by providing and enhancing choices for mobility and encouraging clean air by reducing miles driven by providing needed services to the area; it also provides entertainment and retail services in and along high capacity transit corridors of Hurstbourne Pkwy. and Bunsen Pkwy., supporting public transportation with the medium and high intensity uses; and

### HOUSING

WHEREAS, the proposed zone change and DDDP complies with applicable Objectives and applicable Policies of Goal 1, 2, & 3 as it creates and locates services and employment opportunities in an existing activity center near residential areas, thereby strengthening and supporting the housing in the area; this use will facilitate connected and mixed-use areas and ensure long term affordability and living options for all in the community;

\* \* \*

**WHEREAS,** for all the reasons explained at LD&T and the Planning Commission public hearing and also in the public hearing exhibit books, on the approved detailed district development plan, this application also complies with all other applicable Guidelines and Policies of the Cornerstone 2040 Comprehensive Plan;

**NOW, THEREFORE**, the Louisville Metro Planning Commission hereby recommends to the Louisville Metro Council that it rezone the subject property from C-1 to C-2 and approves the Detailed District Development Plan.