



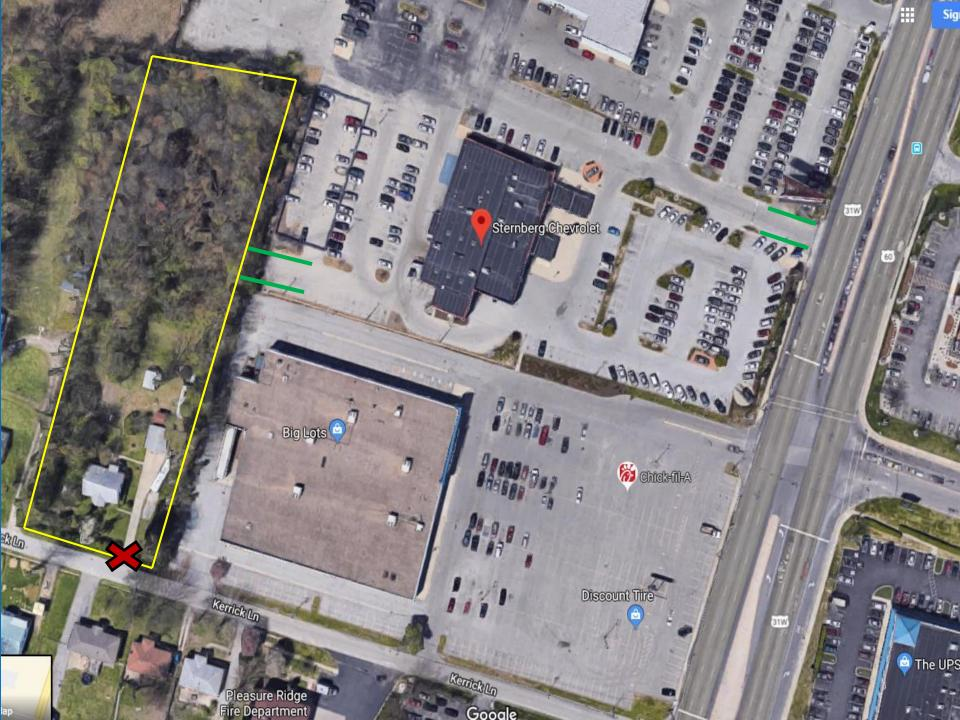


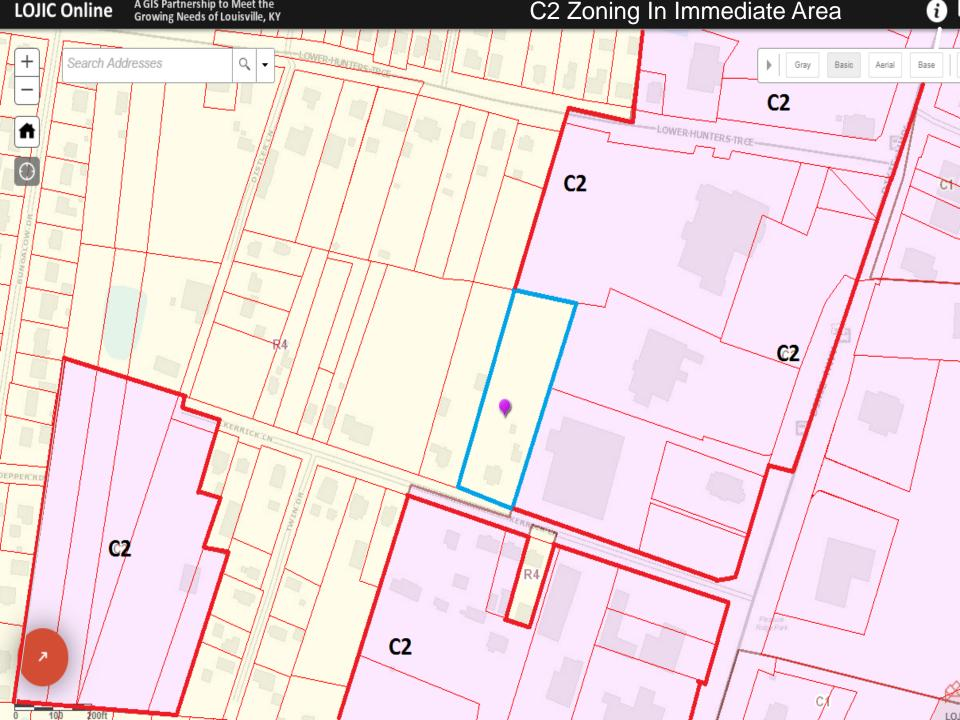
LOUISVILLE METRO PLANNING COMMISSION JUNE 20, 2019 CASE NO. 19ZONE 1022:

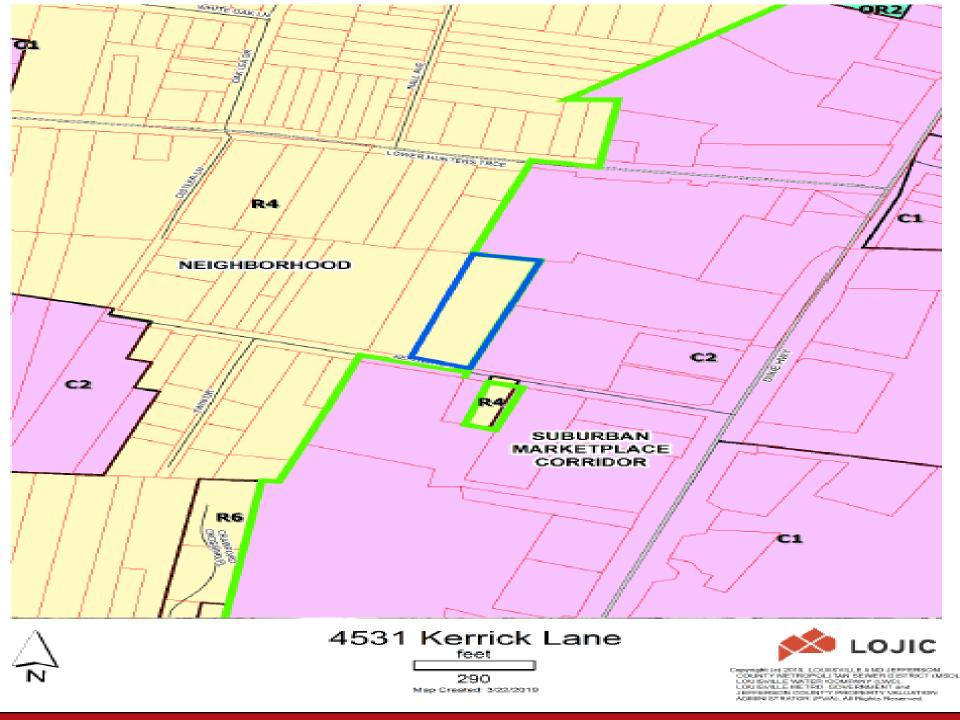
- 1. CHANGE IN ZONING FROM R-4 SINGLE-FAMILY RESIDENTIAL TO C-2 COMMERCIAL
 - 2. CHANGE IN FORM FROM NEIGHBORHOOD TO SUBURBAN MARKETPLACE CORRIDOR
 - DETAILED DISTRICT DEVELOPMENT PLAN

4531 KERRICK LANE -1.77 ACRES











18ZONE1013 R4 → C2; NFD → SMCFD

4531 Kerrick Lane

290

Map Created: 3/22/2019



Copyright (e) 2019, LOUISVILLE AND JEFFERSON COUNTY METROPOLITAN SEWER DISTRICT (MSC LOUISVILLE WATER COMPANY (LWC). LOUISVILLE WATER COMPANY (LWC). LOUISVILLE METRO GOVERNMENT and JEFFERSON COUNTY PROPERTY VALUATION ADMINISTRATOR (PVA). All Rights Reserved.















STERNBERG



QUESTIONS?