19-VARIANCE-0006 Dupont Circle Variance



Louisville Metro Board of Zoning Adjustment Public Hearing

Zach Schwager, Planner I August 19, 2019

Request

Variance: from St. Matthews Development Code section 11.D.2.c to allow a sign to exceed the height in the Regional Center Form District.

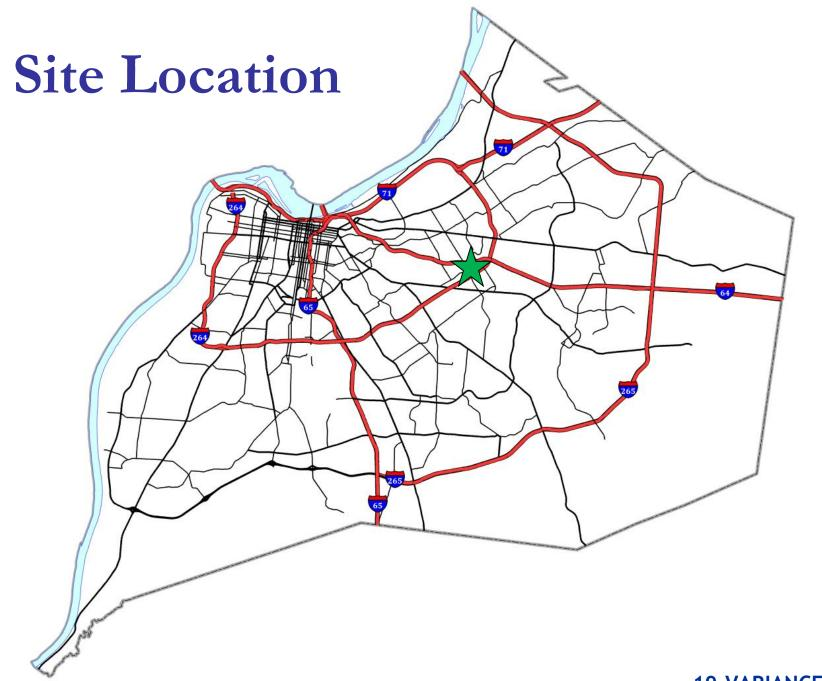
Location	Requirement	Request	Variance
Sign Height	25 ft.	40 ft.	15 ft.



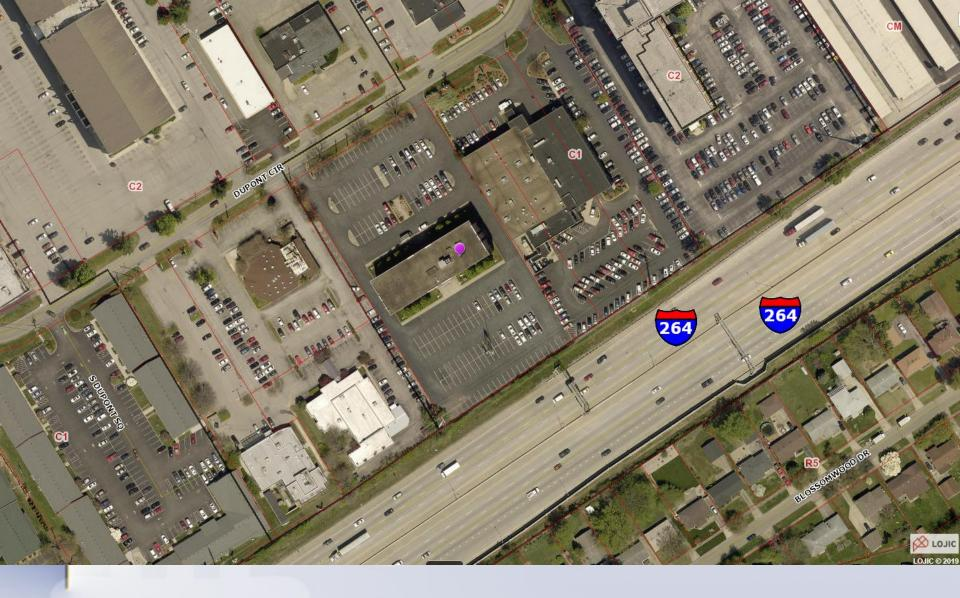
Case Summary / Background

- The subject property is located in the City of St. Matthews on the south side of Dupont Circle.
- The applicant is proposing an attached sign that would be 40 ft. above the ground on the northern façade.














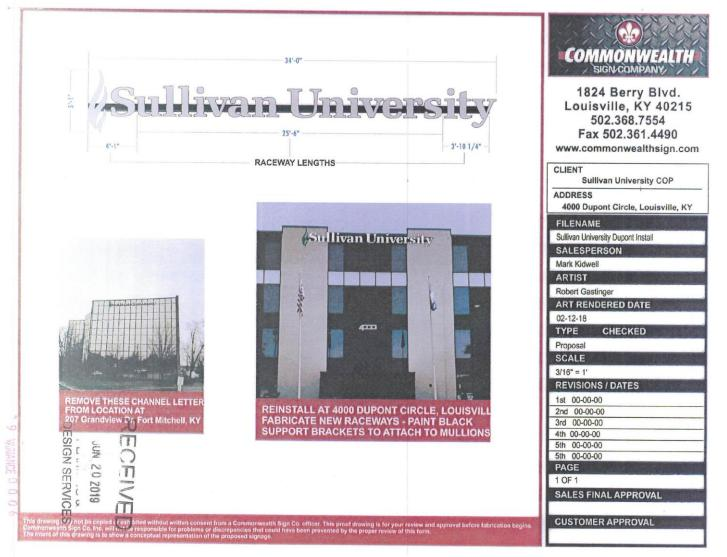


Elevation





Rendering







Louisville Front of the subject property and proposed sign location.

19-VARIANCE-0006









Property to the right.





Property across Dupont Circle.





Existing freestanding sign.

Conclusion

 The variance request appears to be adequately justified and meets the standard of review.



Required Action

Variance: from Land Development Code table 8.3.2 to allow a sign to exceed the allowable area in the Suburban Marketplace Corridor Form District. Approve/Deny

Location	Requirement	Request	Variance
Area	300 sq. ft.	600 sq. ft.	300 sq. ft.

