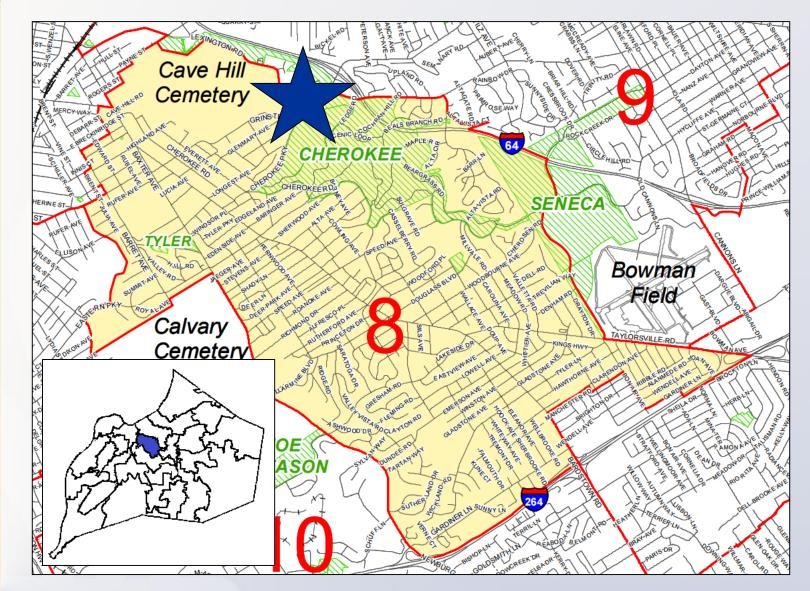
16ZONE1044 ONE PARK

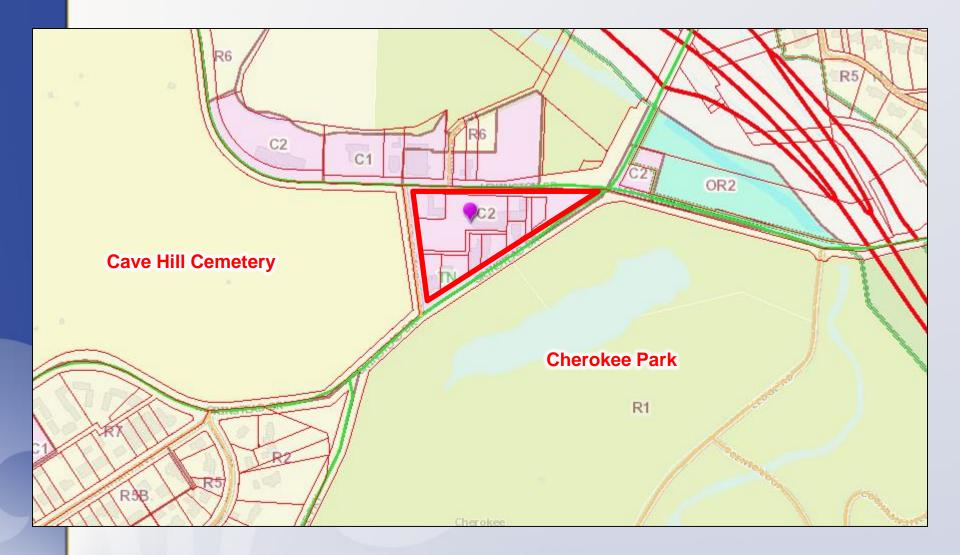
Louisville



Planning & Zoning Committee December 3, 2019

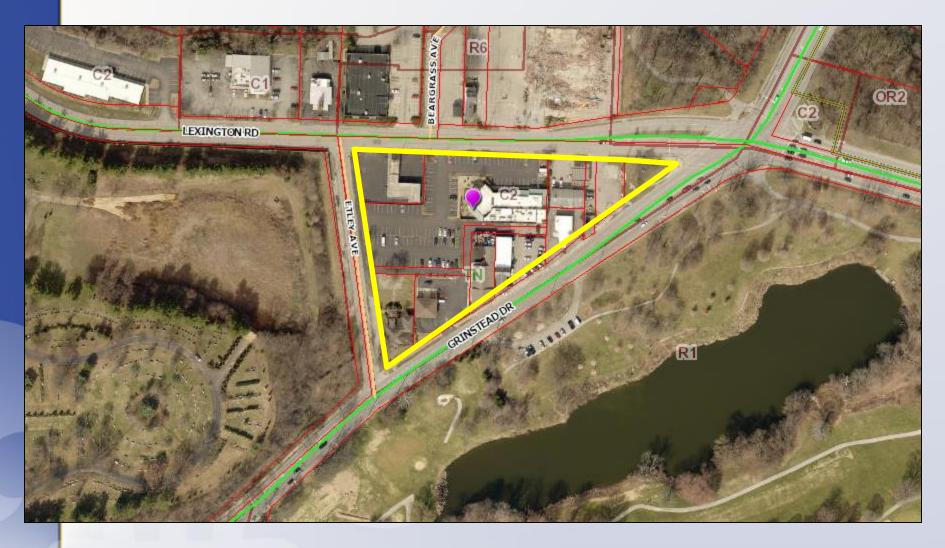


2294, 2300, 2338 & 2340 Lexington Road 2501, 2503, 2509, 2511 and 2515 Grinstead Drive TB 74A Lots 12 and 15 District 8 - Brandon Coan



Existing: C-2/TN Proposed: PDD/TN





Existing: Retail Proposed: Mixed Use





Request(s)

- Change in zoning from C-2 to PDD (Planned Development District)
- Detailed District Development Plan with Binding Elements

- PDD Pattern Book
- Alley Closure



Case Summary

- Commercial, Hotel, Office, and Multi-Family proposed
- Multi-story building
- The tallest portion of building is 18 stories
- Pattern Book
- Located in the Irish Hill Neighborhood



Irish Hill Neighborhood Plan

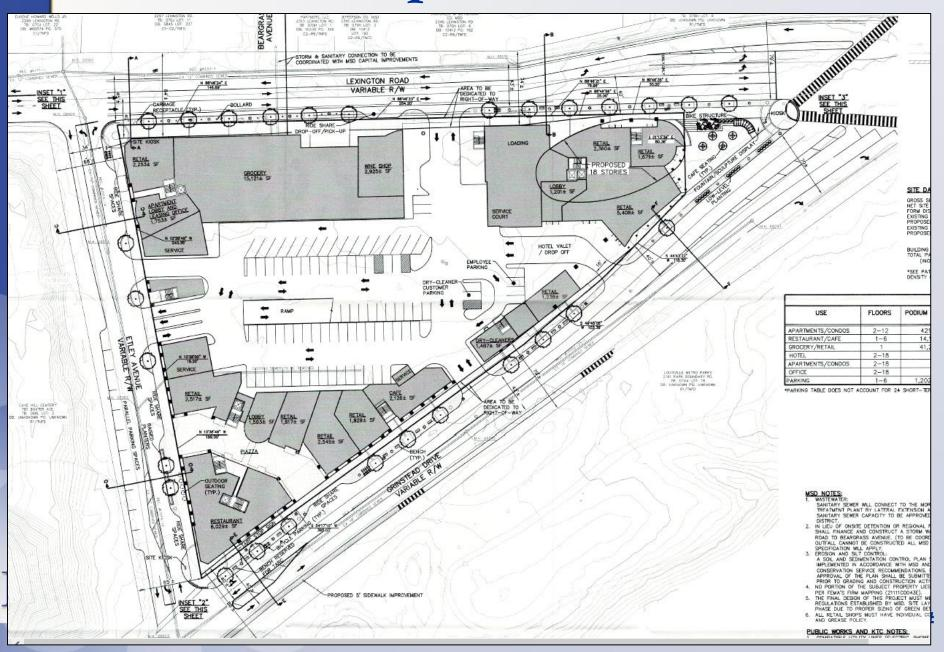
- No specific recommendations for the subject site
- Subject site not mentioned in the objectives for goals nor is indicated in the implementation plan.



Site Photos-Subject Property



Development Plan



Development Plan





Birdseye view of site from over Cherokee






View of building façade along Grinstead Dr. looking west



Birdseye view of site at Grinstead Dr. and Lexington Road intersection





View of building façade along Lexington Rd. looking west



Birdseye view of site with buildings along Etley Ave. and Grinstead Dr.

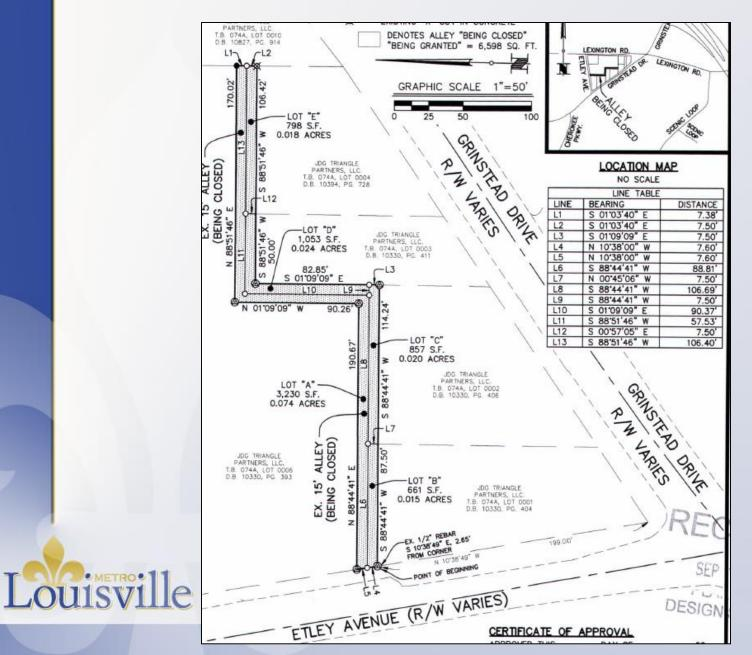




View of buildings along Etley Ave. and Grinstead Dr.



Street Closure Plat



Public Meetings

- 12 Neighborhood Meetings were conducted between 6/21/2016 and 4/23/2019.
- LD&T meetings on 8/22/2019 and 9/12/2019
- Planning Commission public hearings on 9/30/2019 and 10/17/2019
 - 46 people spoke in support and 31 people spoke in opposition to the zoning map amendment.
 - The Commission recommended approval of the zoning map amendment from C-2 to PDD by a vote of 5-0 (three members were not present, one was present but did not vote).

