Docket No. 19-DDP-0056

Revised Detailed Development Plan to increase the number of units from 12 to 16, reduce total building square footage by 13,660 sq ft, reduce the building height from 2-stories to 1, and reduce impervious surface by 2,090 sq ft for the currently approved condominium community on property located at 3930, 3934 & 3936 Massie Ave in the City of St. Matthews

Attorneys: Bardenwerper, Talbott & Roberts, PLLC

Engineer/Landscape Architect: Carman











Looking northeast down Massie Ave. Site is on the right.



Homes across Massie Ave. from site.



Looking southwest down Massie Ave towards Chenoweth Lane. Site is on the left.

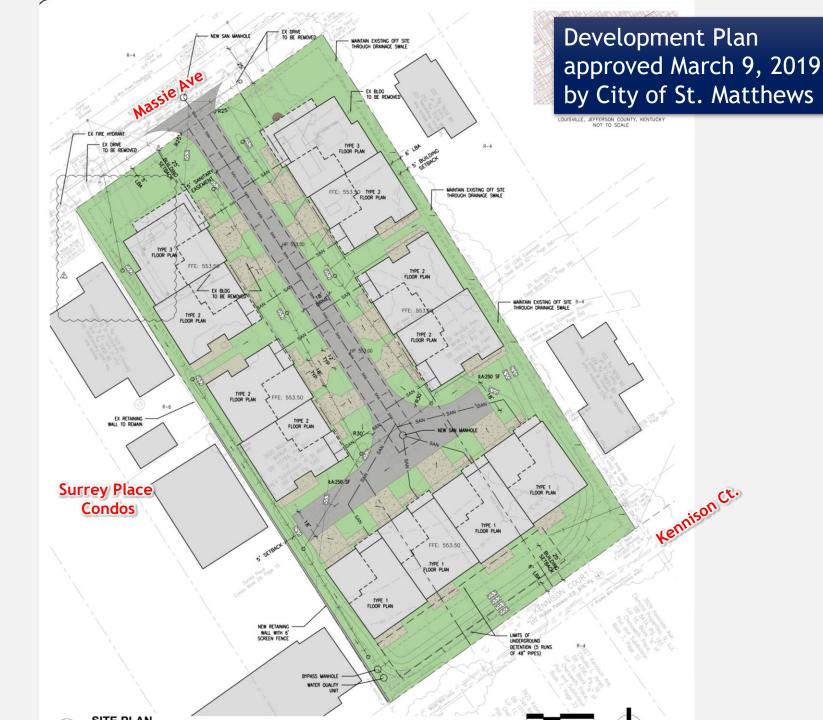




Surrey Place condominium community adjacent to site on southwest side of site.



Massie Place condominiums - corner of St. Matthews Ave and Massie Ave.

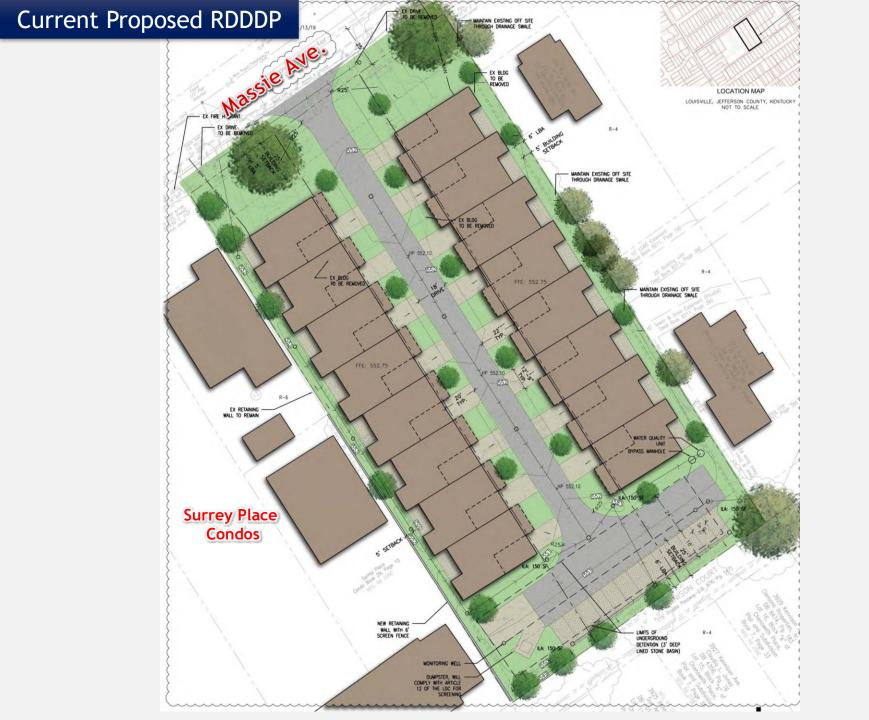






Previous Elevations





Proposed Elevations



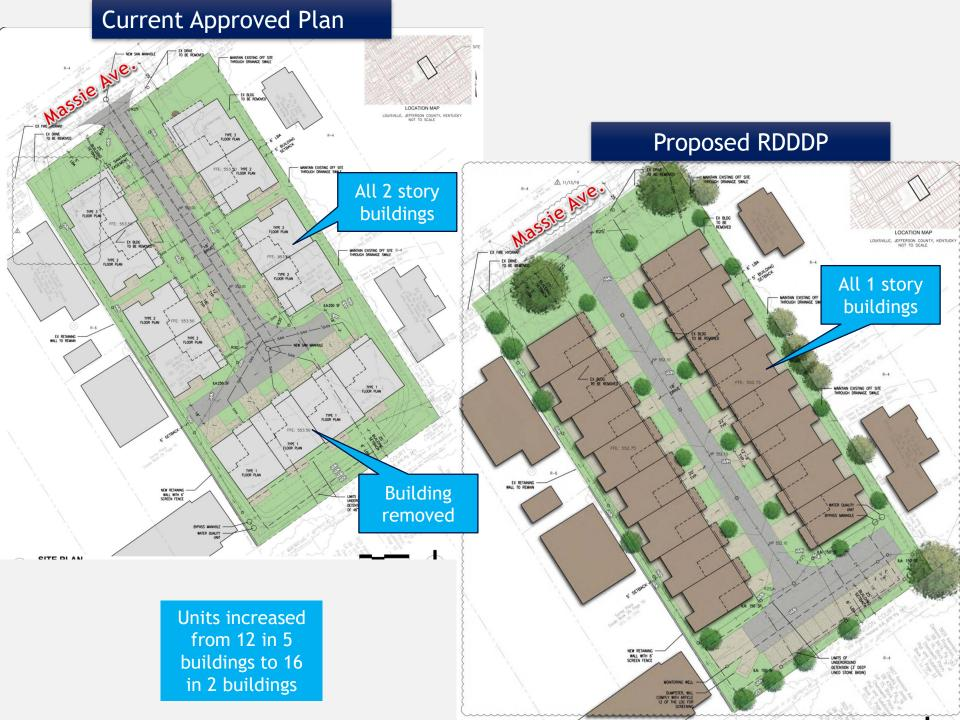
Massie Ave.

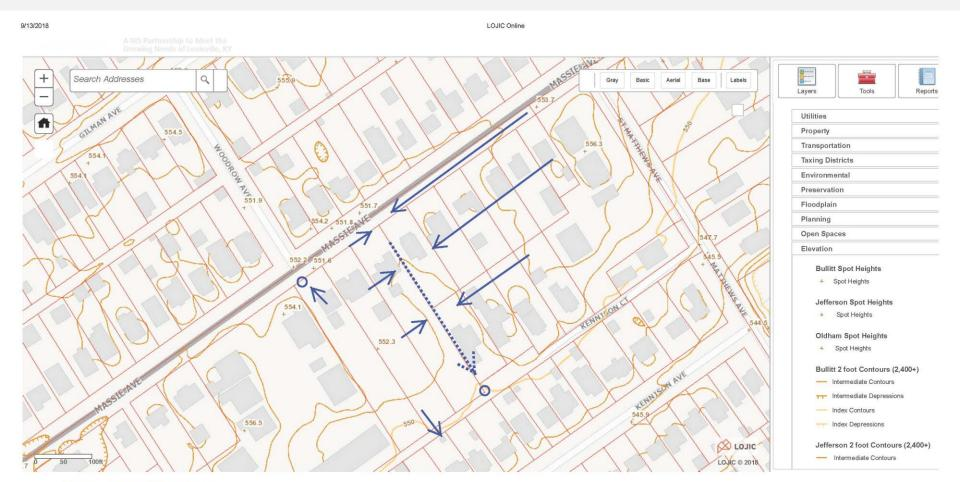


Proposed Elevations





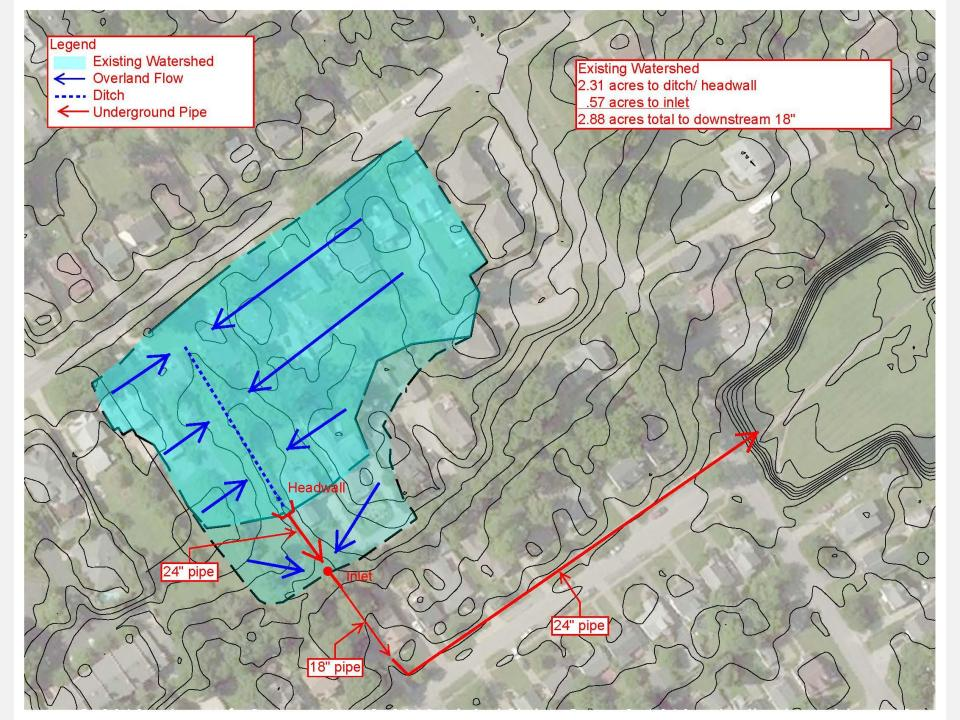


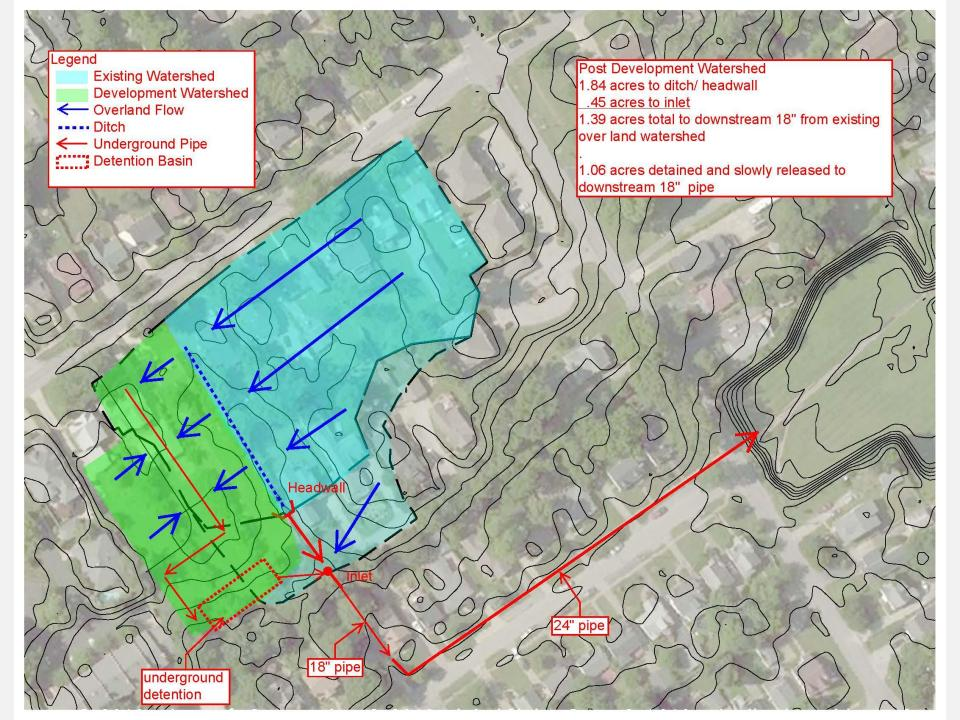


Predeveloped Condition

https://apps.lojic.org/lojiconline/

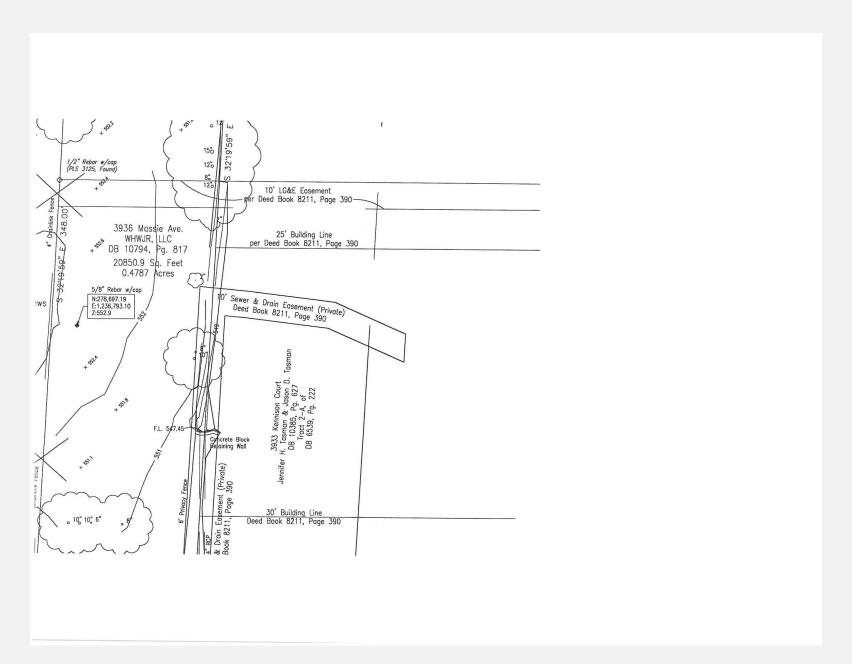
Current drainage flow for the property and area.



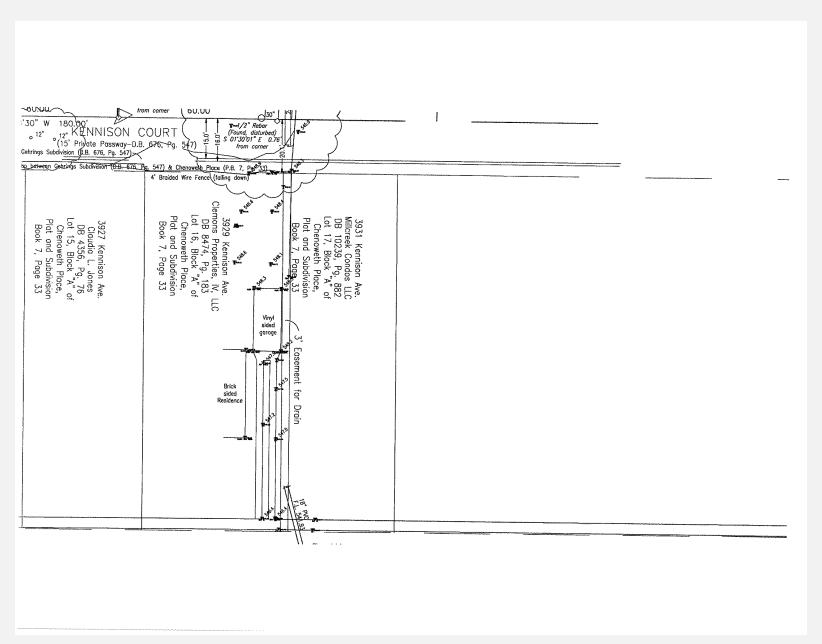




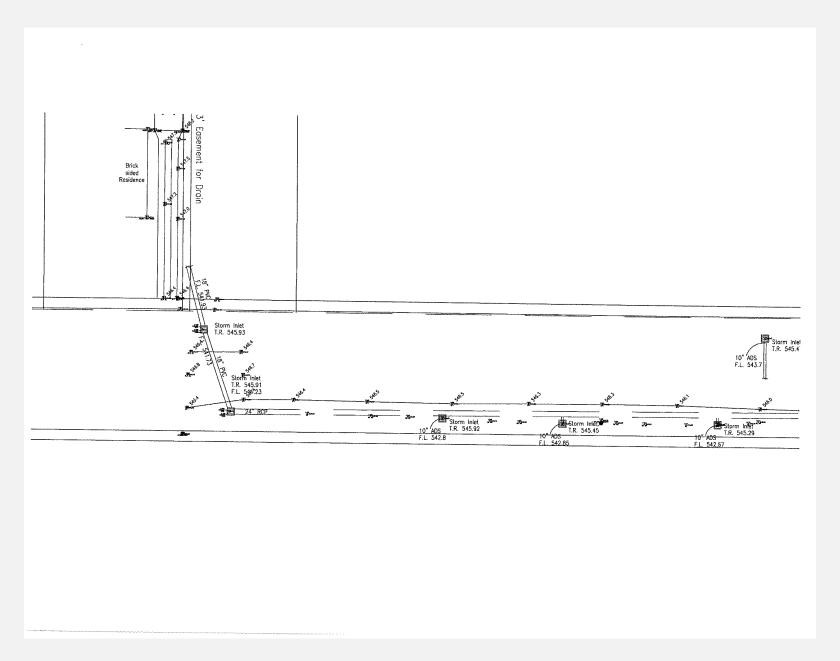
Drainage survey completed of existing drainage system from site to detention basin.




Zoomed portion of drainage survey - site to the left.



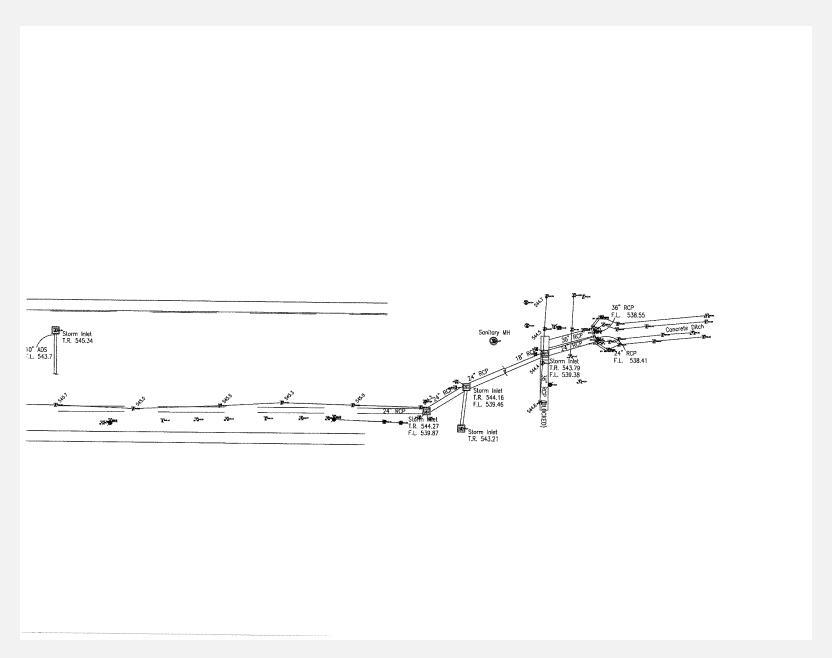
Zoomed portion of drainage survey - south of site from Kennison Ct. to Kennison Ave.



Zoomed portion of drainage survey - along Kennison Ave.



Zoomed portion of drainage survey - along Kennison Ave.



Zoomed portion of drainage survey - along Kennison Ave. to detention basin.





Geotechnical • Construction Materials • Environmental • Facilities

October 2, 2018

Mr. John Carman Carman Landscape Architecture 400 East Main Street, Suite 106 Louisville, Kentucky 40202

Reference: Karst Survey

Massie Avenue Site - Karst Survey 3930, 3934 & 3936 Massie Avenue Louisville, Jefferson County, Kentucky

ECS Project No. 61:1642

Dear Mr. Carman:

ECS Southeast, LLP (ECS) conducted a karst survey for the referenced site in accordance with ECS Proposal No. 61:P1220, dated September 17, 2018. The karst survey was conducted in general accordance with Chapter 4 Part 9 (Development on Karst Terrain, dated July 2008) of the Louisville-Jefferson County Land Development Code (LDC).

The karst survey included the following elements: a visual reconnaissance of site conditions for the karst geologic features defined in the LDC; a review of current and historical aerial photographs; a review of soil survey information; a review of geologic maps; and a review of topographic maps.

The geologic formations reportedly underlying the site (Sellersburg and Jeffersonville Limestones) are designated with a high karst potential. The karst potential is based on the tendency for the site to develop or have karst features as shown on the Kentucky Geological Survey Geologic Information Service Karst Potential Map and is not necessarily indicative of the actual presence or absence of karst activity at the site.

No karst-related features (e.g., sinkholes, springs, sinking streams, caves, etc.) were identified on the site in the documents reviewed, including the historical aerial photos, geologic maps, topographic maps or soil survey information. However, a large sinkhole was reported in the same formation approximately 600 feet southwest of the site. In addition, four possible karst-related features were identified during the site reconnaissance conducted on September 26, 2018 by Grant Hess of ECS. The approximate locations of the features observed are depicted on the attached site plan, and pictures of each feature are attached. Brief descriptions of the features are provided below:

Features F-1 and F-2 were closed depressions approximately 8 to 12 inches in diameter and 6 inches deep. The closed depressions were holding water at the time of the visit. The two features were located on the southern half of 3934 Massie Avenue property. An aerial photo from 2010 shows a feature (possible ponded water) in the general area of the feature F-1.

Feature F-3 was a small diameter partially-open throat approximately 3 inches in diameter and 8-10 inches deep. The feature was located beneath a small bush west of the screen room on 3936 Massie Avenue property.

Feature F-4 was a closed depression approximately 5 to 6 feet in diameter and 4 inches deep. The feature was located near the center of the 3936 Massie Avenue property. An aerial photo from 2014 shows a feature that was approximately the same dimensions as the closed depression in the general area of F-4.

The features identified during this survey should be further evaluated during the geotechnical exploration and construction phases of the project. Typically, karst features in this vicinity and similar to those identified in this survey can be remediated in such a way that the ground is appropriately stabilized to support the planned construction.

We appreciate the opportunity to serve as your geotechnical consultants for this project. We look forward to future association with you on this and other projects.

Respectfully submitted,

ECS Southeast, LLP

William "Grant" Hess Project Geologist

Attachments: Massie Ave Topo- Drawing EE3913

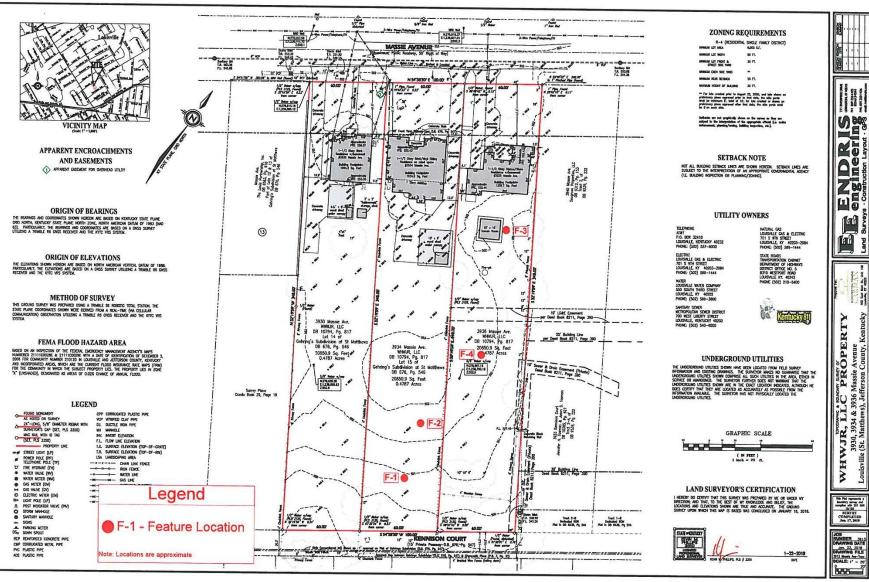
Site Photos

G.T. Vandevelde, P.E.

Kentucky License New 1470:

GERALD T.
VANDEVELDE

SONAL ENGIN



INCERTING LAYOUT - GPS CONSTRUCT

DRAWING FILE 3913 Marie Ass-Topo BCALE: 1" - 20"

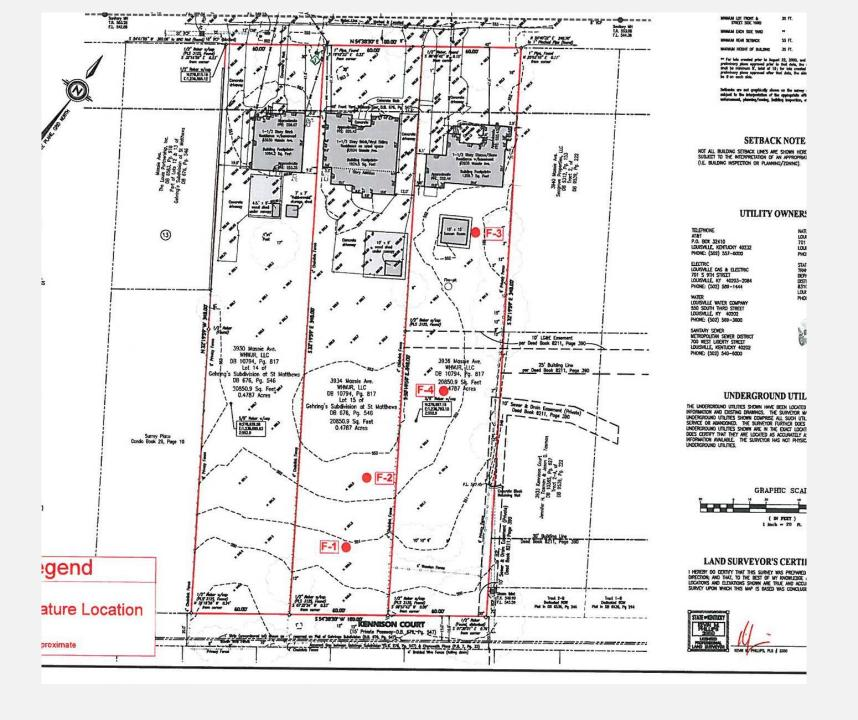




Photo 1 - View of F-1 (looking north).



Photo 3 - View of F-3 (looking west).



Photo 5 - View of F-4 (looking north).



Photo 2 – View of F-2 (looking north).



Photo 4 – View of the bush and F-3 of the site (looking west).



Photo 6 - View F-1 with standing water (looking north).

Site Photos ECS Project No. 61-1642



Massie Avenue Site - Karst Survey 3930, 3934 & 3936 Massie Avenue Louisville, Jefferson County, Kentucky