HILLSV/// FUN HEREBON COUNT	Landmarks Certificate of Appropriateness & Overlay District Permit Louisville Metro Planning & Design Services	
	Case No.: <u>20 - COA - 0073</u> Date: <u>4 / 29 / 20</u>	Intake Staff:PB

## Instructions:

For detailed definitions of *Certificate of Appropriateness* and *Overlay District Permit*, please see page 4 of this application. Applications for *Signage* are no longer submitted to Planning & Design Services. Applications for Signage are to be made directly to the Construction Review Division.

## **Project Information:**

Certificate of Appropriateness:	□ Butchertown □ Clifton X□ Cherokee Triangle □ Individual Landmark □ Limerick □ Old Louisville □ Parkland Business □ West Main Street
<u>Overlay Permit</u> : □ Bardstown/E	Baxter Ave Overlay (BRO)
🗆 Nulu Reviev	v Overlay District (NROD)
Project Name: <u>Basement win</u>	ndow replacement
Project Address / Parcel ID:	1279 Bassett Ave Louisville, KY 40204
Deed Book(s) / Page Numbers <sup>2</sup> :	10045/344
Total Acres:0934	
Project Cost: <u>1,000 – 1,500</u>	PVA Assessed Value:
Existing Square Feet:	New Construction Square Feet: Height (ft.): Stories:
Project Description ( <i>use addition</i> Replace rotting/boarded up windows	
	RECEIVED
2017년 11년 11년 11년 11년 11년 11년 11년 11년 11년	APR 29 2020
	PLANNING & DESIGN SERVICES
Landmarks Certificate of Appropria	ateness & Overlay District Permit – Planning & Design Services Page 1 of 4

20 - COA - 0073

## **Contact Information:**

<b>Owner:</b> X Check if primary contact	Applicant: X Check if primary contact	
Name: James DeGonda		
Company:		
Address: 1279 Bassett Ave		
City: Louisville State: KY Zip: 4020		
Primary Phone: 502-216-8486		
Alternate Phone:		
Email: degonda@comcast.net		
Owner Signature (required):		
Attorney:  Check if primary contact	Name:	
Company:		
Address:		
	City: State: Zip:	
Primary Phone:	Primary Phone:	
Alternate Phone:	Alternate Phone:	
Email:	Email:	
<b>Certification Statement:</b> A certification statement <b>must k</b> subject property is (are) a limited liability company, corporation, owner(s) of record sign(s) the application.	<b>be submitted</b> with any application in which the owner(s) of the partnership, association, trustee, etc., or if someone other than the	
I, James P. DeGonda, in my	capacity as owner berohy	
	capacity as <u>owner</u> , hereby representative/authorized agent/other	
certify that <u>I am</u> name of LLC / corporation / partnership / associat	is (are) the owner(s) of the property which	
	ized to sign this application on behalf of the owner(s).	
Signature:Jim DeGonda	Date:04/27/2020	
	cation may result in any action taken hare rueing declared and and wingly making a material false statemed to the	
	PLANNING & DESIGN	
District Development Plan Application – Planning & Design		
	20 - COA - 0073	

## Please submit the completed application along with the following items:

### **Project information**

- □ Land Development Report<sup>1</sup>
- X Current photographs showing building front, specific project area, and surrounding buildings
- X Pictures, samples, brochures, or other technical data describing materials, such as windows, doors, roofing, fencing, etc. to be used in the renovation or replacement
- □ One map of the project area and surrounding properties (may be obtained from <u>http://www.lojic.org/</u> using the *LOJIC Online Map*)

## Site plan (see site plan example on next page)

- Two sets of <u>site plans</u> *drawn to scale* with dimensions, as applies to the project, indicating property lines, structures, landscaping, fencing, and parking
- Two copies of floor plans drawn to scale with dimensions and each room labeled
- Two copies of <u>elevation drawings</u> (a drawing showing exterior walls) *drawn to scale* with dimensions.
   For fencing, only photos/drawings of the proposed fence are required.

### **Committee Review Only**

Committee reviews may be required due to the complexity of the case. The necessity of these items will be determined by staff upon review. Projects requiring committee level review include construction of new buildings, demolition, and projects that vary widely from design guidelines.

- $\Box$  Two sets of 11"x17" format site plans drawn to scale with dimensions
- $\Box$  Two sets of 11"x17" elevation drawings to scale with dimensions
- $\Box$  Two sets of 11"x17" landscaping drawings to scale with dimensions
- One set of mailing label sheets for: 1<sup>st</sup> tier Adjoining Property Owners (APOs)<sup>3</sup>, owners, applicants, contacts, and Case Manager. Applicant is responsible for mailing.
- One copy of the mailing label sheets



## APR 29 2020

#### Resources:

- PLANNING & DESIGN SERVICES
- 1. Detailed instructions to obtain a Land Development Report are available online at: http://ags2.lojic.org/lojiconline/
- Deeds and plats can be found at the Jefferson County Clerk's Office, located at the 2<sup>nd</sup> floor of Metro Hall (527 West Jefferson Street, telephone: 502-574-6220). Many deeds, plats and other records are available online at: <u>http://www.landrecords.jcc.ky.gov/records/S0Search.html</u>
- Adjoining property ownership information can be found at the Property Valuation Administrator (PVA) office at 531 Court Place, Suite 504 or via their website: <u>https://jeffersonpva.ky.gov/</u>
- 4. View agency comments at: <u>http://portal.louisvilleky.gov/codesandregs/mainsearch</u>. Enter your case number in the 'Permit/Case/Docket Number' search bar and then select your case under the 'Application Number' tab.

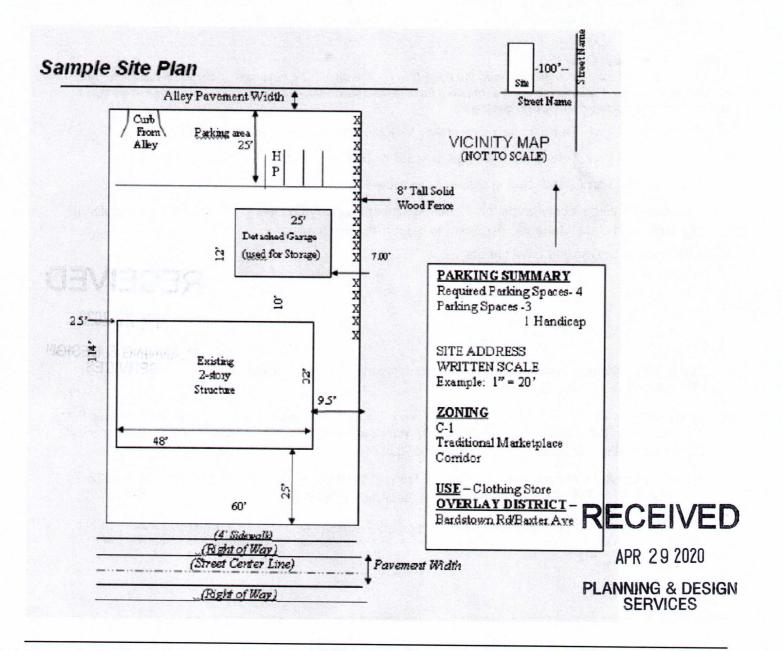
## Submittal Instructions:


Applications are due on Fridays at 5:00 p.m. Once complete, please bring the application and supporting documentation to: Planning and Design Services, located at 444 South 5<sup>th</sup> Street, Suite 300. For more information, call (502) 574-6230 or visit <u>http://www.louisvilleky.gov/PlanningDesign</u>.

## **Definitions:**

*Certificate of Appropriateness:* A project involving physical changes to the exterior of a building, structure, or property designated as a local landmark or located within a local preservation district shall require prior approval in the form of a Certificate of Appropriateness. An approval requires substantial conformance to design guidelines established for each landmark and district. The design guidelines, along with other information regarding local preservation districts, may be found at the website of the Landmarks and Preservation Districts Commission: <a href="http://www.louisvilleky.gov/PlanningDesign/Historic+Landmarks+and+Preservation+Districts+Commission.htm">http://www.louisvilleky.gov/PlanningDesign/Historic+Landmarks+and+Preservation+Districts+Commission.htm</a>

**Overlay District Permit:** A project involving physical changes to the exterior of a building, structure, or property within an overlay district shall require prior approval in the form of an Overlay Permit. An approval requires substantial conformance to design guidelines established for each overlay district. The design guidelines, along with other information regarding overlay districts, may be found at the following website: <u>http://www.louisvilleky.gov/PlanningDesign/Overlay+Districts.htm</u>






# RECEIVED

APR 29 2020 PLANNING & DESIGN SERVICES

20 - COA - 0073



## RECEIVED

APR 29 2020 PLANNING & DESIGN SERVICES

20 - COA - 0073