20-DDP-0011 & 20-RSUB-0002 The Woods of Farnsley Moorman





Louisville Metro Land Development and Transportation Committee Lacey Gabbard, AICP, Planner I July 9, 2020

Requests

- Waiver from Land Development Code section 7.30.30.E to permit more than 15% of a rear yard to occupy a drainage easement (20-WAIVER-0028)
- Revised Detailed District Development Plan
- Revised Preliminary Subdivision Plan

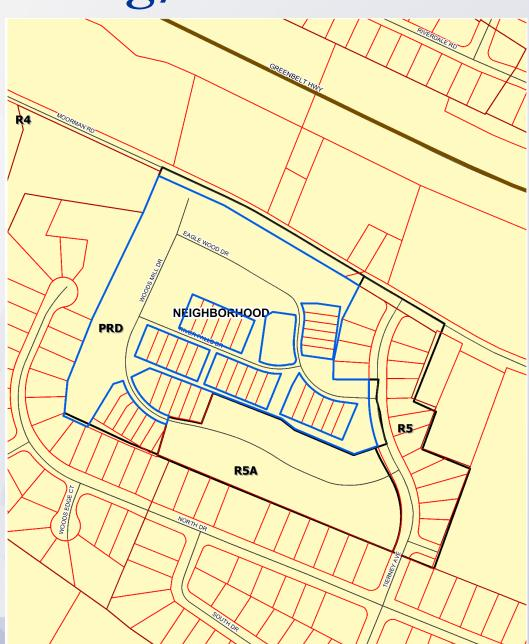


Case Summary

- Property is zoned PRD Planned Residential
 Development in the Neighborhood form district
- The subject site is partially developed as shown on 18DEVPLAN1193, with forty-two (42) single family homes/lots
- Applicant is requesting a change in lot lines for the remaining vacant lots, resulting in:
 - A reduction of total lots from 81 to 80
 - A reduction in open space from 134,518sf to 93,943sf
 - An increase in parking from 225 spaces to 240 spaces



Zoning/Form Districts



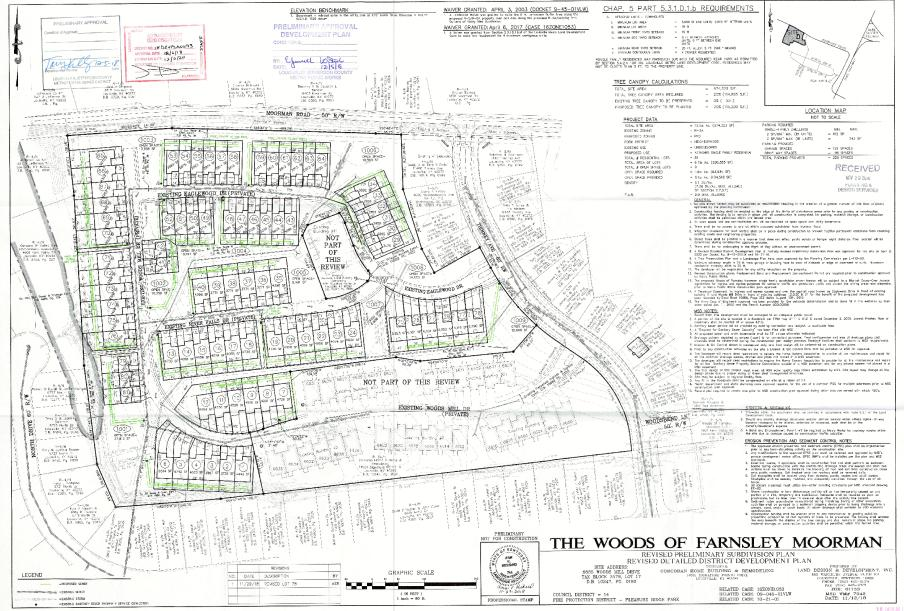


Aerial Photo

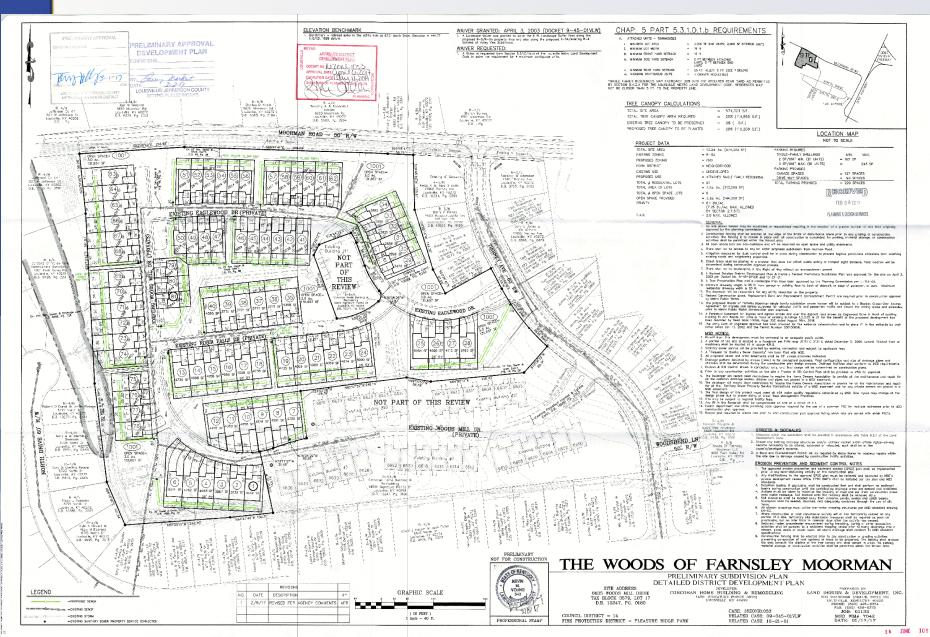




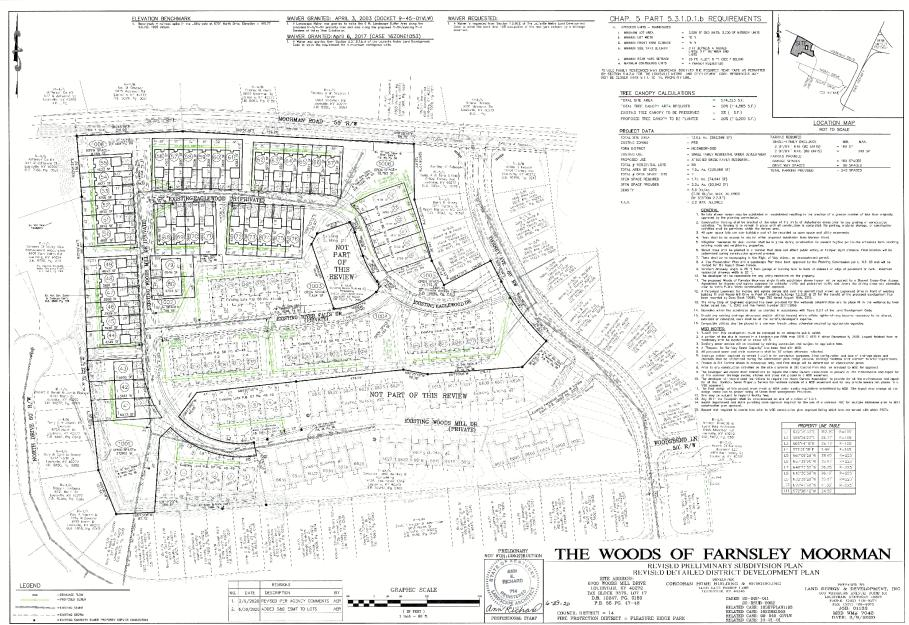
Currently approved plan 18DEVPLAN1193



16ZONE1053



Applicant's Development Plan



Staff Finding

 The detailed district development plan, revised preliminary subdivision plan and waivers appear to be adequately justified.



Required Actions

- APPROVE or DENY the Waiver to permit more than 15% of a rear yard to occupy a drainage easement (20-WAIVER-0028)
- APPROVE or DENY the Revised Detailed District Development Plan
- APPROVE or DENY the Revised Preliminary Subdivision Plan

