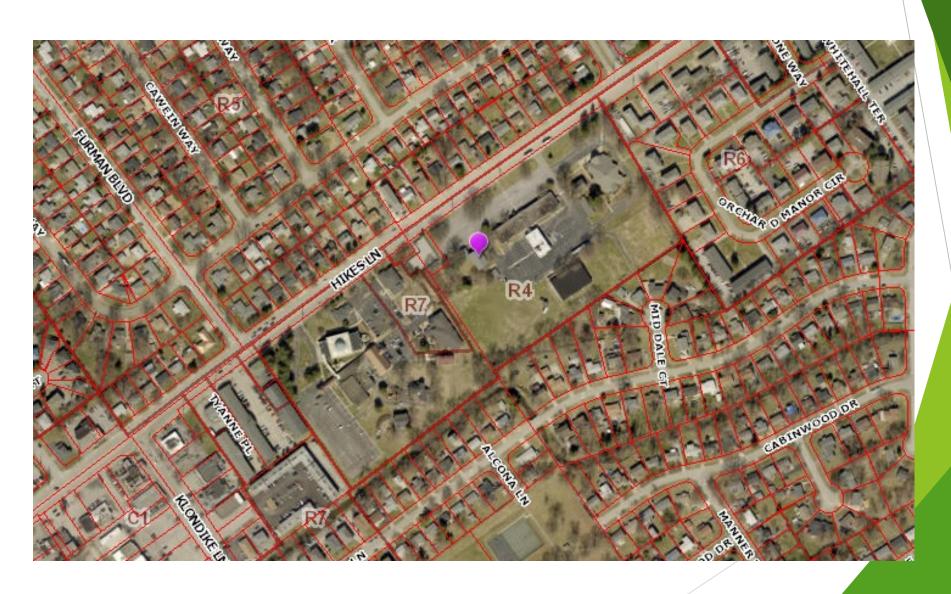
LDG Multifamily

Proposed Rezoning- R-4 to R-7

3042 Hikes Lane

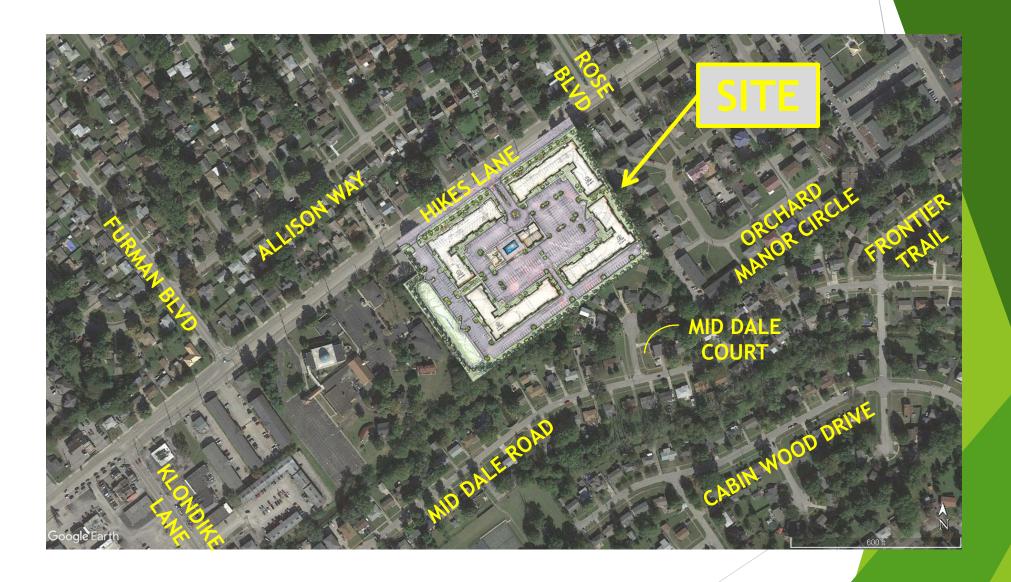
Site and Area



Site and Area




Site in Context



Hikes Lane (Site to Left)



Hikes Lane (Site to Right)



Apartment Building-Orchard Circle



Apartment Building-Orchard Circle



Apartment Building-Hikes Lane



Apartment Building-El Patio Place



El Conquistador-Hikes Lane



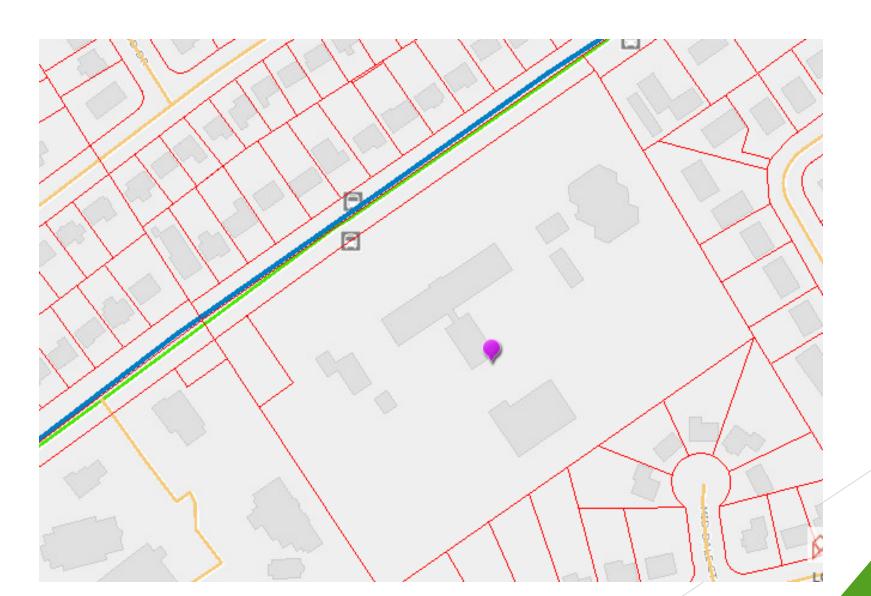
St. Michaels (West of Subject Property)



Apartments to West of St. Michael's



Road Class and Transit Access



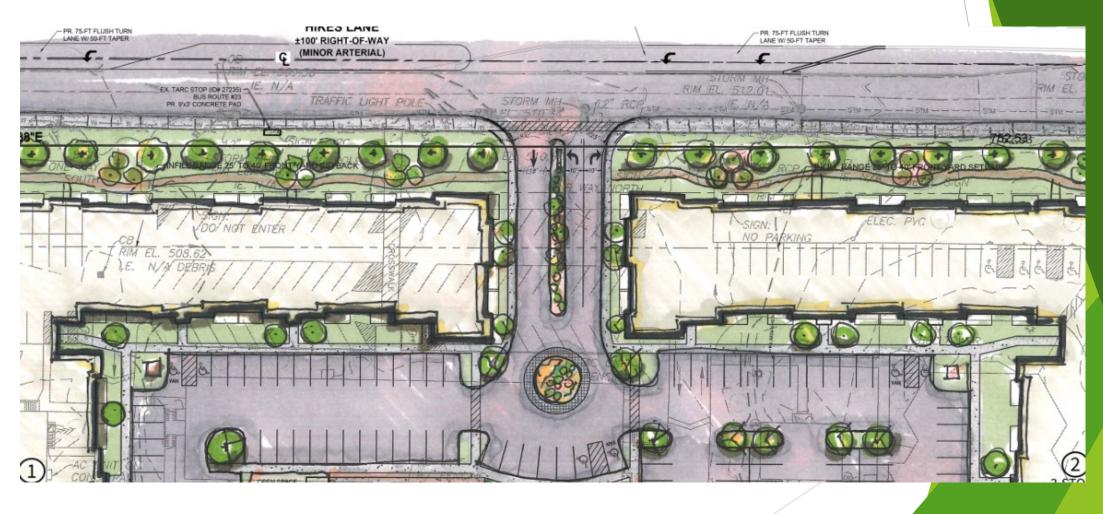
Proposed Site Plan



Amenities and Pedestrian Access



Pedestrian Access and Tree Planting on Hikes Lane



Screening along West Property Line



Proposed Building Elevations



Building Rendering



Building from Sidewalk on Hikes Lane



Screening Cross Sections-South Line

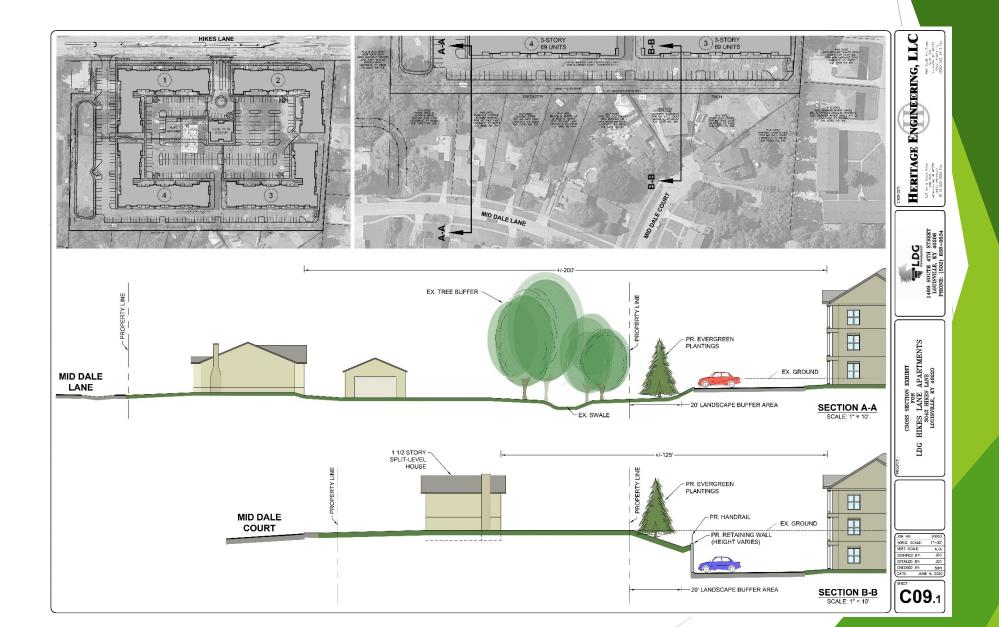


Table 2. Peak Hour Level of Service

	A.M.			P.M.		
Approach	2020	2023	2023	2020	2023	2023
	Existing	No Build	Build	Existing	No Build	Build
Hikes Lane at Furman Boulevard	В	В	В	С	С	С
	10.3	10.9	11.5	20.7	22.8	23.0
Hikes Lane Eastbound	Α	Α	Α	Α	Α	Α
	5.8	6.3	6.7	8.8	9.1	9.3
Hikes Lane Westbound	В	В	В	В	С	С
	12.8	13.8	14.3	19.3	20.7	21.5
Furman Boulevard Southbound	С	С	С	D	D	D
	24.4	23.9	24.3	42.0	48.0	47.5
Hikes Lane at West Entrance						
Hikes Lane Westbound (left)			Α			В
			8.6			10.3
Entrance Northbound			В			С
			13.5			19.2
Hikes Lane at East Entrance						
Hikes Lane Westbound (left)			Α			В
			8.6			10.2
Entrance Northbound			В			С
			13.5			18.9

Original Proposal





LOCATION MAP





C04



SOUTH 4TH ST SOUTH 4TH ST SVILLE, KY 400

GENERAL/DETAILED I
DEVELOPMENT P
FOR
HIKES LANE AI
3042 HIKES IA

THANK YOU





