LAND DEVELOPMENT & TRANSPORTATION COMMITTEE October 14, 2021

SHAKES RUN SECTIONS 10-15 & 19

CASE # 21-RSUB-0009

Revised Major Preliminary Subdivision Plan

<u>OWNERS</u>

SHAKES RUN PARTNERS, LLC SHAKES RUN DEVELOPMENT 9, LLC

REPRESENTATIVE

KELLI JONES SABAK, WILSON & LINGO, INC.



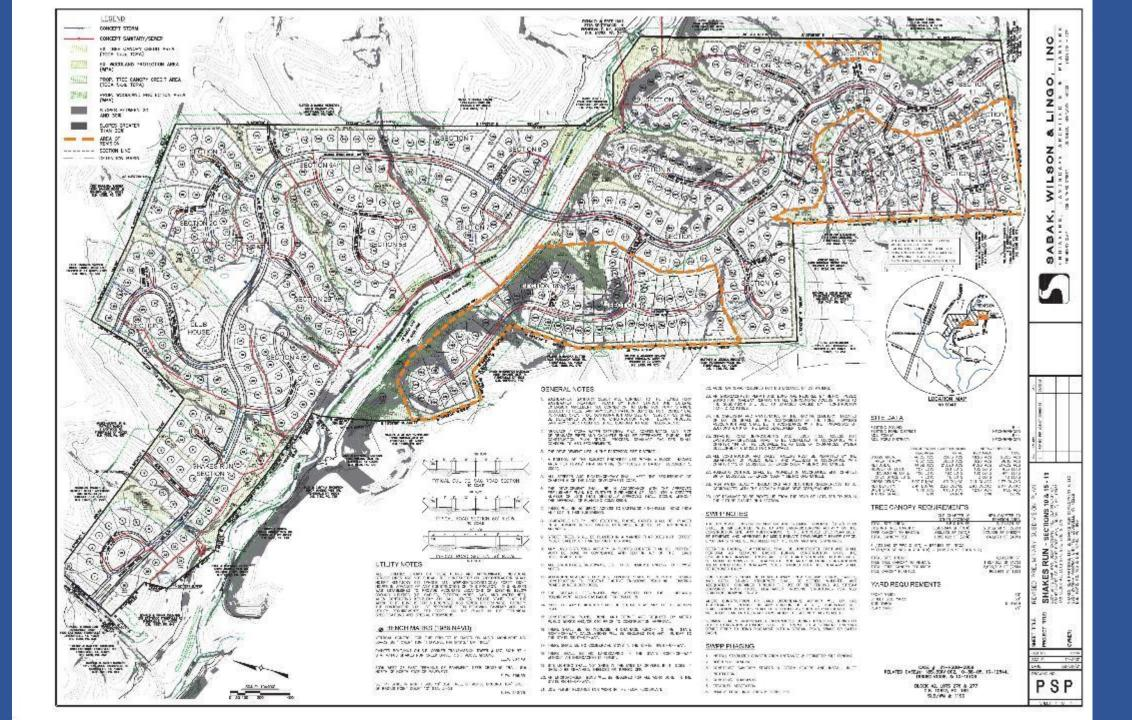
ZONING MAP

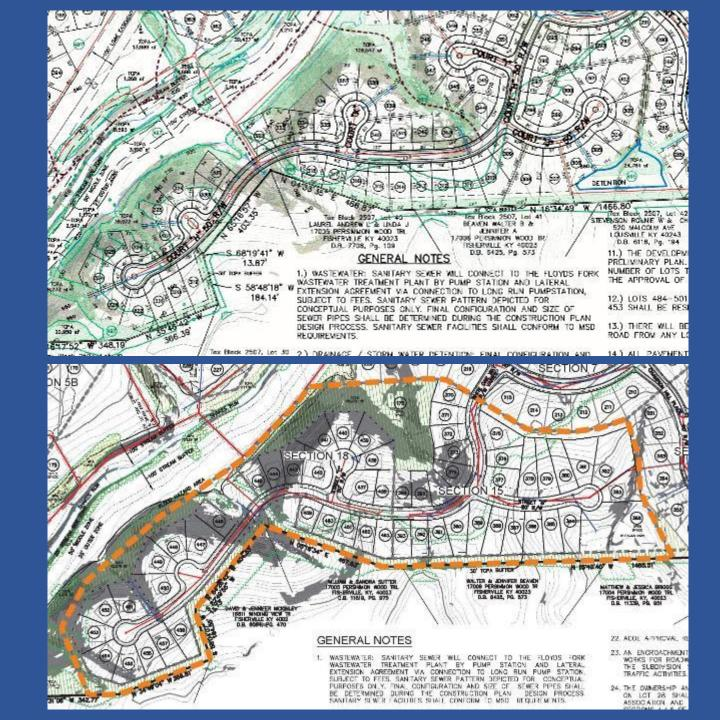


ROV Δ_ AP 5 EXISTIN



PLAN ш S O PROP





 $\frac{1}{\infty}$

 ∞

ഥ

-

SECTIONS

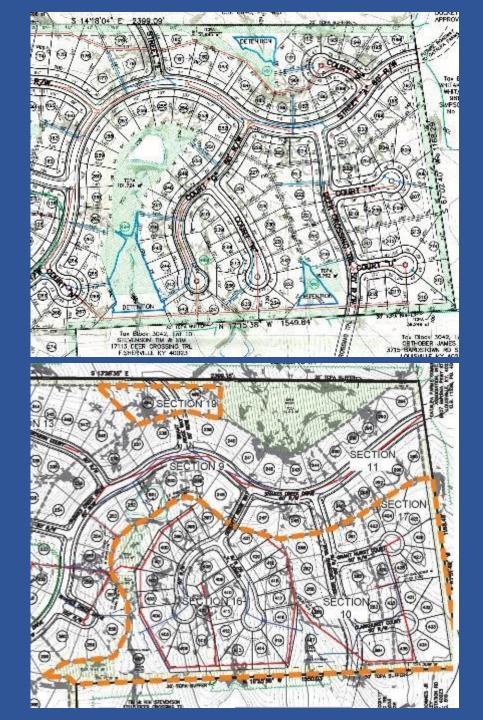
2006 APPROVED PLAN

- 56 BUILDABLE LOTS
- 30' TREE PRESERVATION AREA ON PRIVATE LOT AT EDGE OF DEVELOPMENT.

2021 PROPOSED PLAN

- 54 BUILDABLE LOTS
- 30' TREE PRESERVATION AREA IN OPEN SPACE AT EDGE OF DEVELOPMENT





2006 APPROVED PLAN

- 49 BUILDABLE LOTS
- 30' TREE PRESERVATION AREA ON PRIVATE LOT AT EDGE OF DEVELOPMENT.

2021 PROPOSED PLAN

- 48 BUILDABLE LOTS
- 30' TREE PRESERVATION AREA IN OPEN SPACE AT EDGE OF DEVELOPMENT

	2006 APPROVAL (CASE #10-38-05)		AREA OF REVISION	
	REV. AREA	TOTAL	REV. AREA	TOTAL
GROSS AREA:	48.25 ACS	250.5 ACS	48.25 ACS	250.5 ACS
AREA IN ROW:	6.67 ACS	36.60 ACS	6.27 ACS	36.18 ACS
NET AREA:	41.58 ACS	213.90 ACS	41.98 ACS	214.32 ACS
NUMBER OF LOTS:	107 LOTS	501 LOTS	105 LOTS	453 LOTS
RESIDENTIAL LOTS:	100 LOTS	483 LOTS	102 LOTS	444 LOTS
OPEN SPACE LOTS	: 7 LOTS	18 LOTS	3 LOTS	10 LOTS
GROSS DENSITY:	2.07 DU/AC	1.93 DU/AC	2.11 DU/AC	1.77 DU/AC
NET DENSITY:	2.41 DU/AC	2.25 DU/AC	2.43 DU/AC	2.07 DU/AC
OPEN SPACE:	9.78 ACS	61.60 ACS	12.97 ACS	81.8 ACS
% OPEN SPACE:	20%	24.60%	27%	32.7%

2006 APPROVED PLAN

- 483 BUILDABLE LOTS
- 18 OPEN SPACE LOTS
- 24.6% OPEN SPACE

2021 PROPOSED PLAN

- 444 BUILDABLE LOTS
- 10 OPEN SPACE LOTS
- 32.7% OPEN SPACE

PLAN ш S O PROP

