Owner: Montez Malone

Applicant: Susan Cox Development, LLC

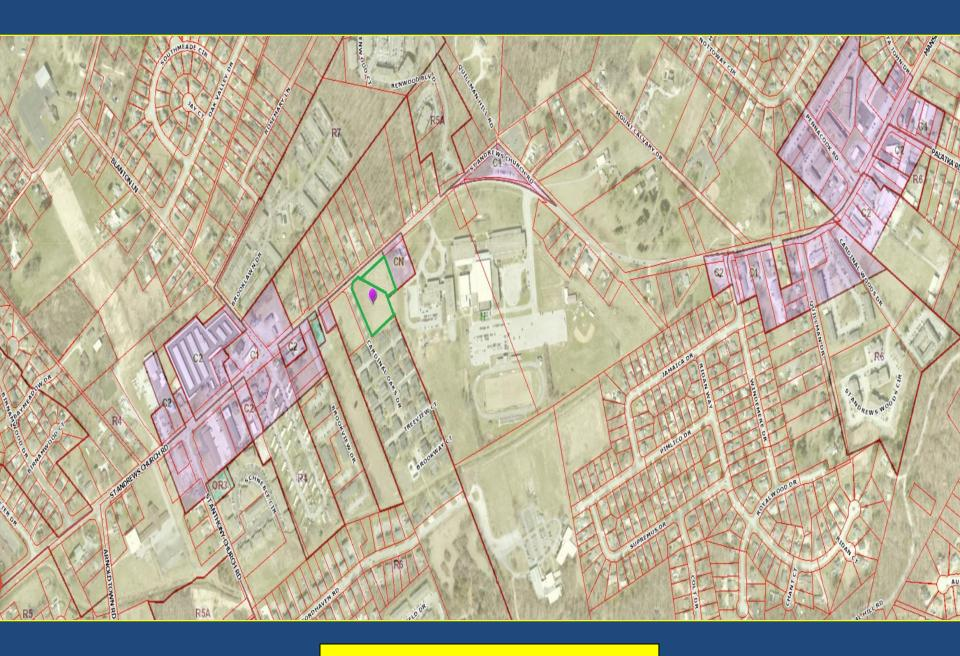
Case No: 22-ZONE-0111

Requests: Zone Change, DDDP & Waivers

Louisville Metro Planning Commission – February 2, 2023



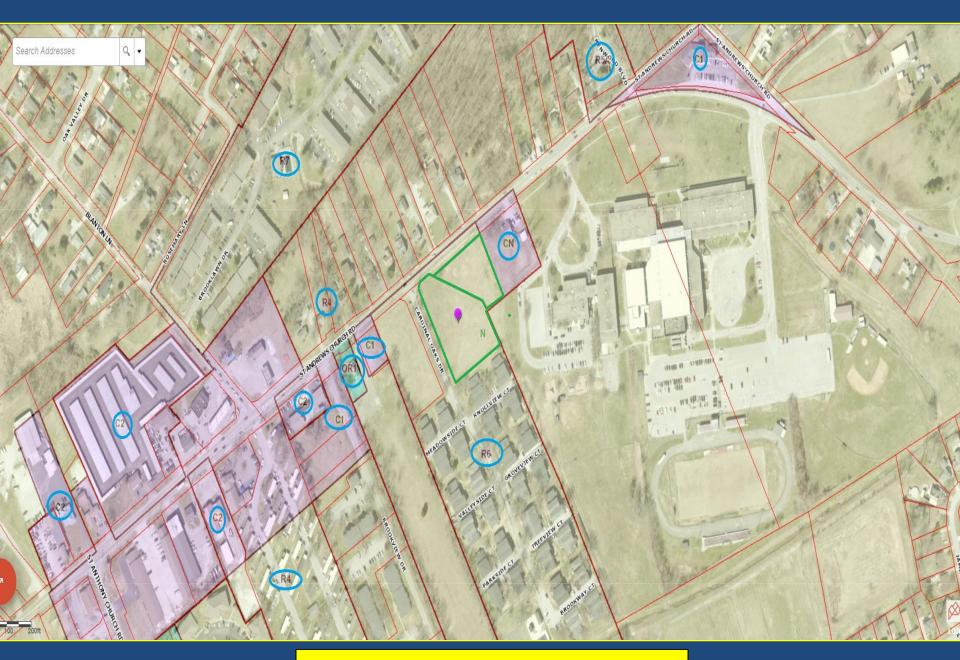
7717 & 7721 Saint Andrews Church Road, Louisville, KY 40214



Zoning of Immediate Area



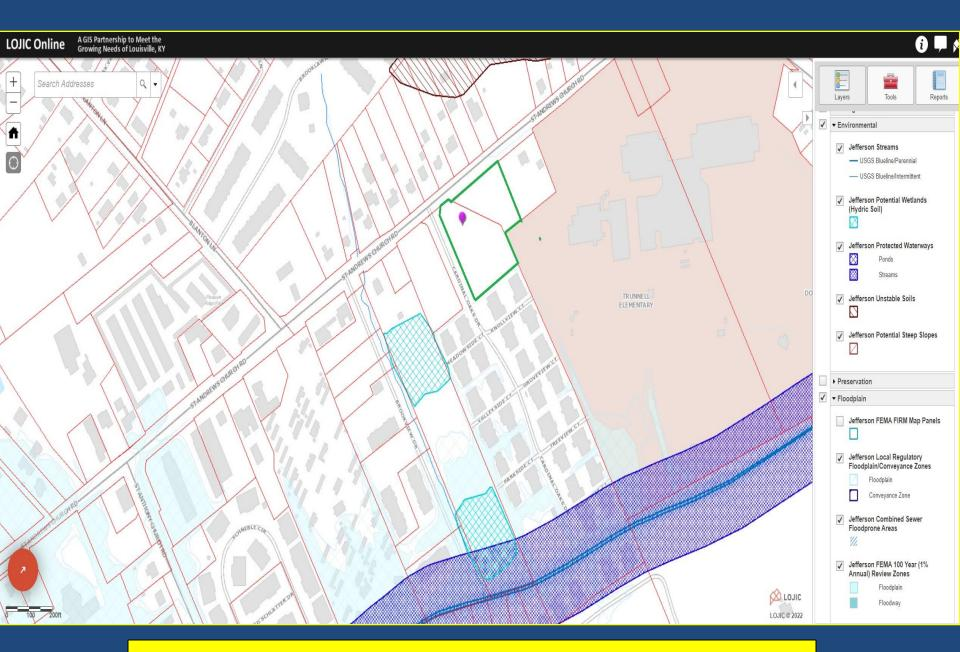
Google Maps Aerial of Surrounding Area



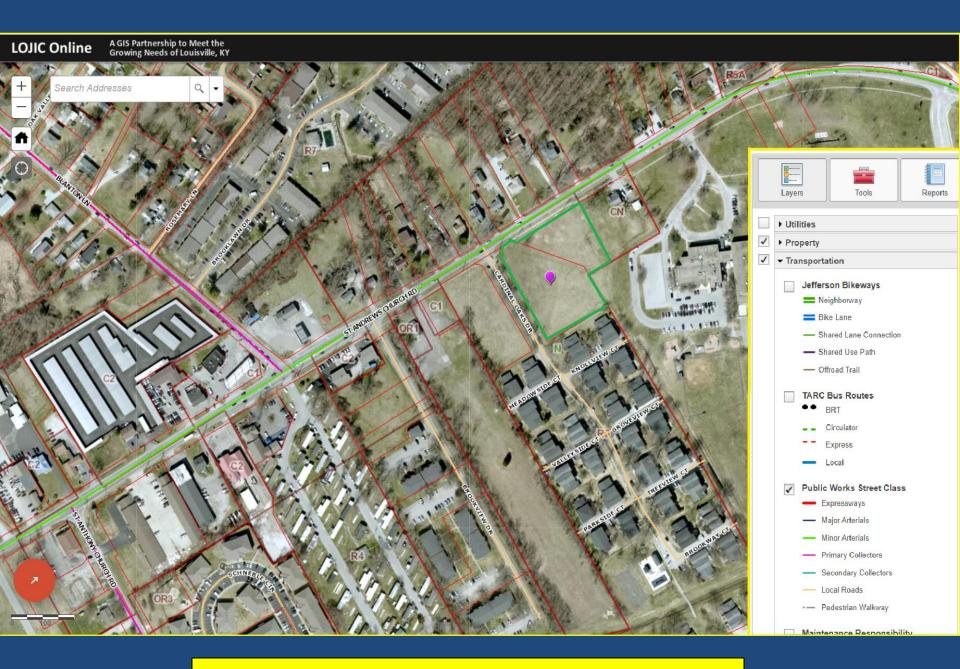
Zoning Mix of Immediate Area




Google Maps Aerial of Property



Zero Environmental & Floodplain Features On Property




Classifications of Streets in Immediate Area




North - Northeast on St. Andrews Church Road



Entrance to Cardinal Oaks Drive



South - Southeast on St. Andrews Church Road



Subject Property on St. Andrews Church Road



Opposite of Subject Property on St. Andrews Church Road




7626 St. Andrews Church Road – 360 Salon Zoned C-1




7700 & 7656 St. Andrews Church Road – Matt's Barber Shop




7729 & 7731 St. Andrews Church Road – Vacant/Church Use



7741 St. Andrews Church Road – Discount Tires/Transmission Shop



3305 Blanton Lane – Formerly BP Oil & Wrecker



7800 St. Andrews Church Road - Circle K



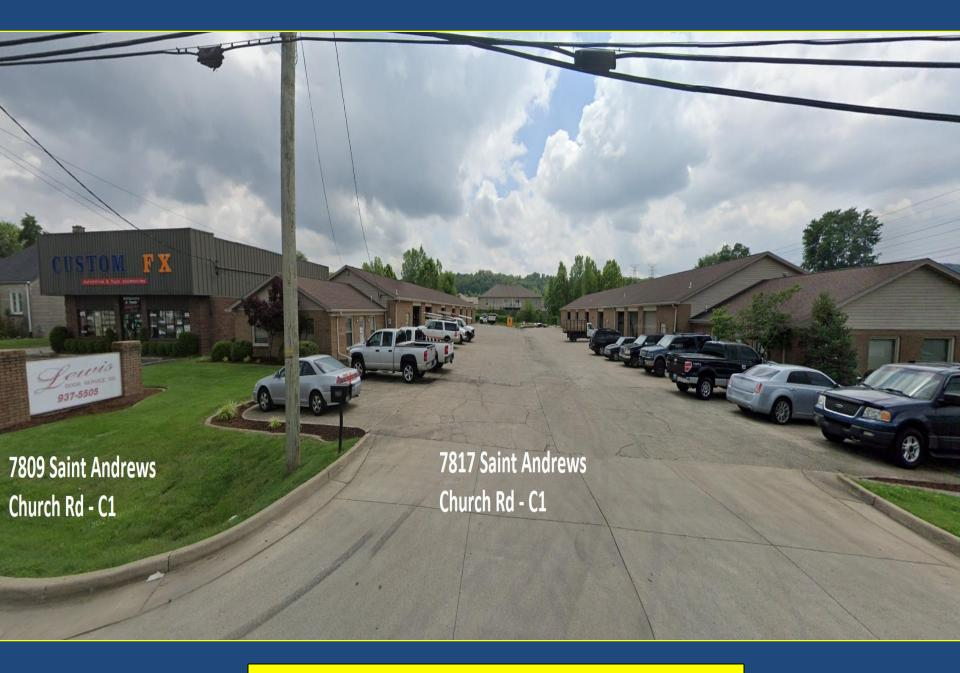
7810 & 7808 St. Andrews Church Road



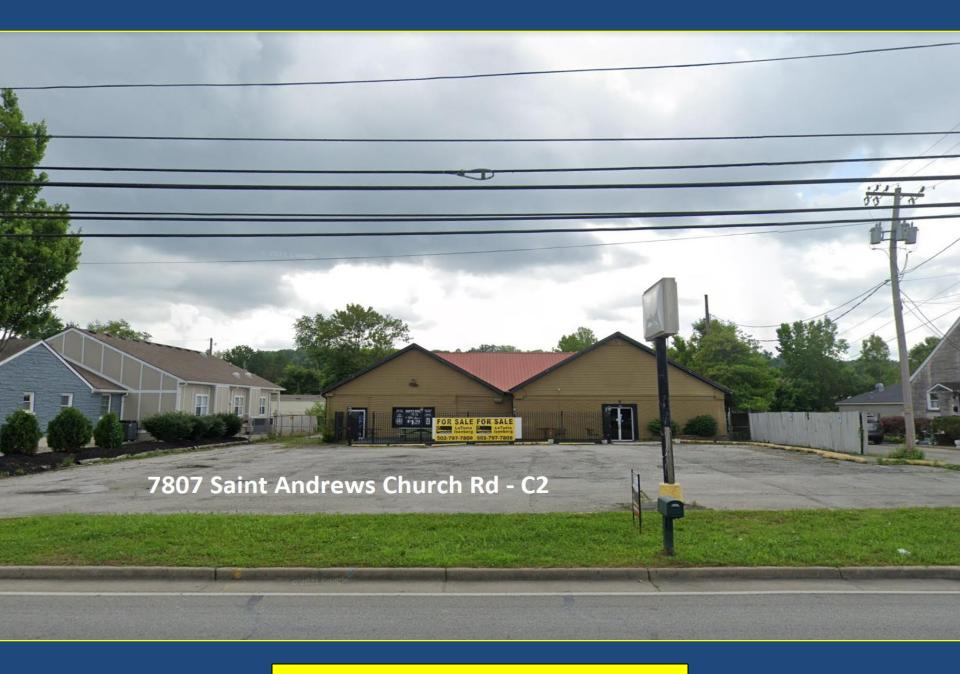
7818 St. Andrews Church Road



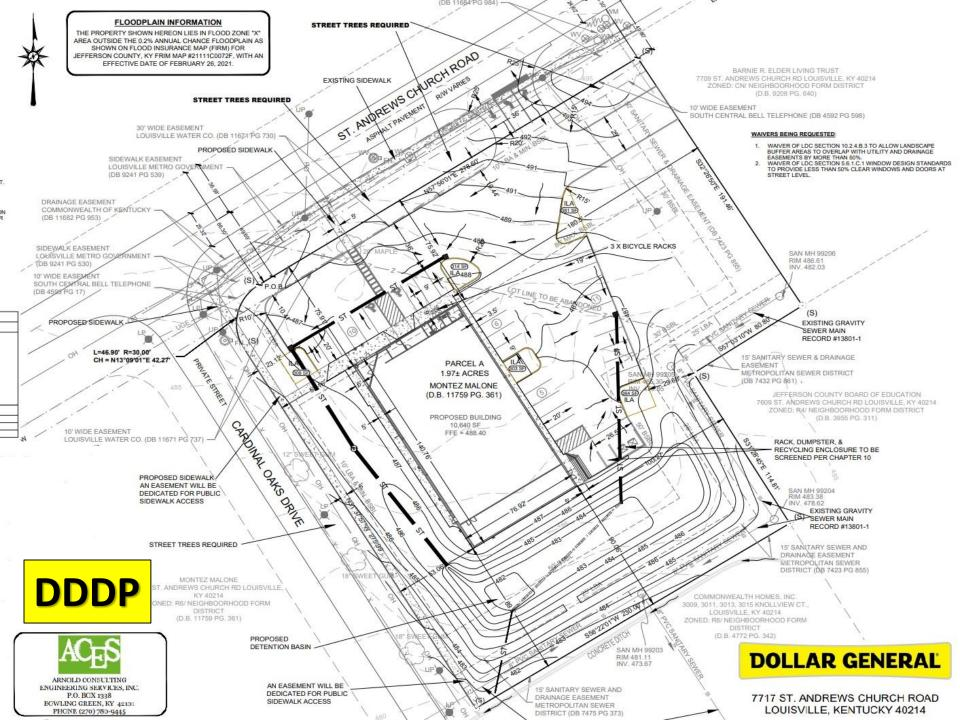
7835 St. Andrews Church Road

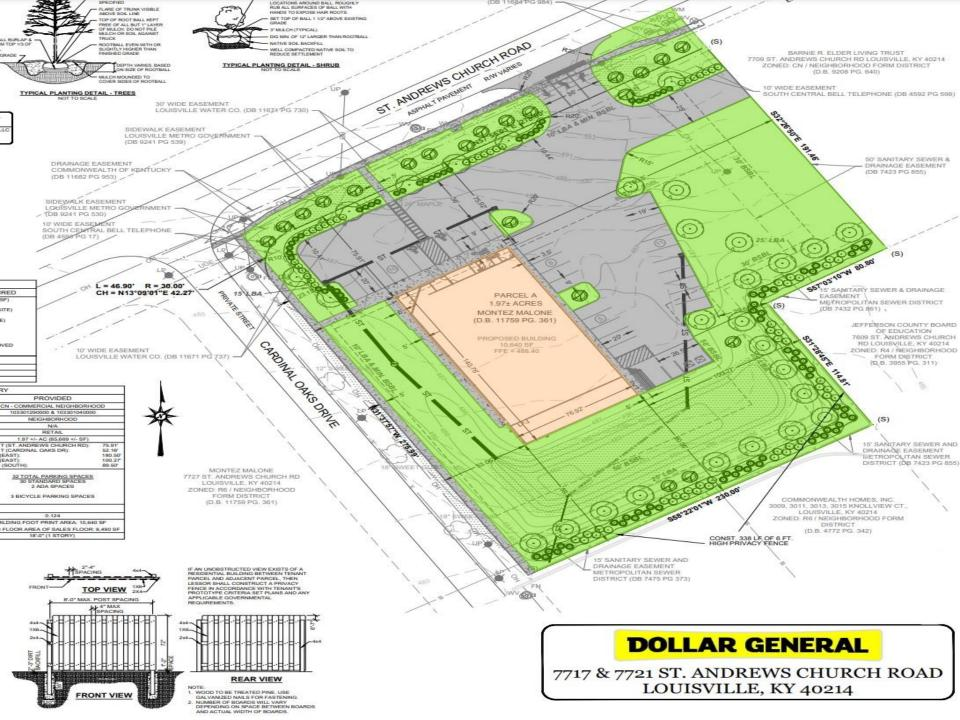


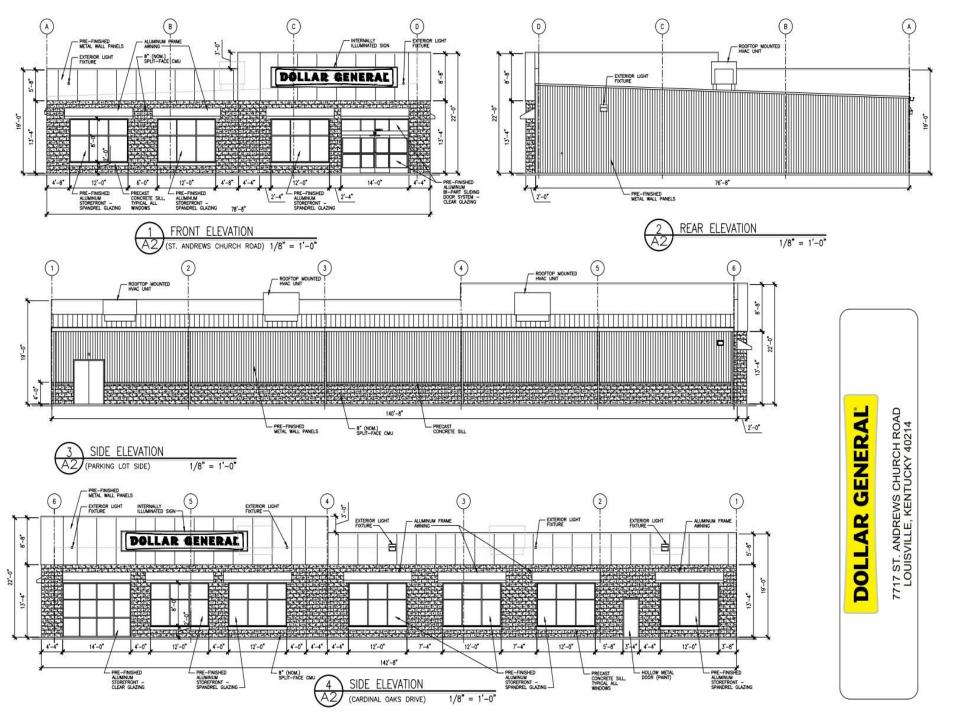
7809 & 7817 St. Andrews Church Road



7807 St. Andrews Church Road







Façade Renderings and Architectural Features






COLOR RIGHT SIDE ELEVATION

40.00



Intersection of Outer Loop & Smyrna Road



Owner: Montez Malone

Applicant: Susan Cox Development, LLC

Case No: 22-ZONE-0111

Requests: Zone Change, DDDP & Waivers



7717 & 7721 Saint Andrews Church Road, Louisville, KY 40214