PROCESS AND EDUCATION

Land Development Code

Office of Planning and Design Services



DEVELOP LOUISVILLE *LOUISVILLE FORWARD*

What is Zoning?

Zoning is a method in which each parcel of land within a city is designated a 'zone' which determines what the land can be used for, as well as ensure compatibility with surrounding parcels.

What are Zoning Districts?

Any area within Jefferson County delineated on the Zoning District Map to which a set of regulations governing permitted land use, density and intensity of development applies.

WHAT IS THE LAND DEVELOPMENT CODE?

It's a set of land use and design rules that regulates development and what can be done on private property.

Two Tiered Zoning

- 1st tier Zoning districts
- 2nd tier Form districts
 - "An area with distinct boundaries, delineated on the Zoning District Map to which a set of regulations governing the pattern and form of development and redevelopment applies."

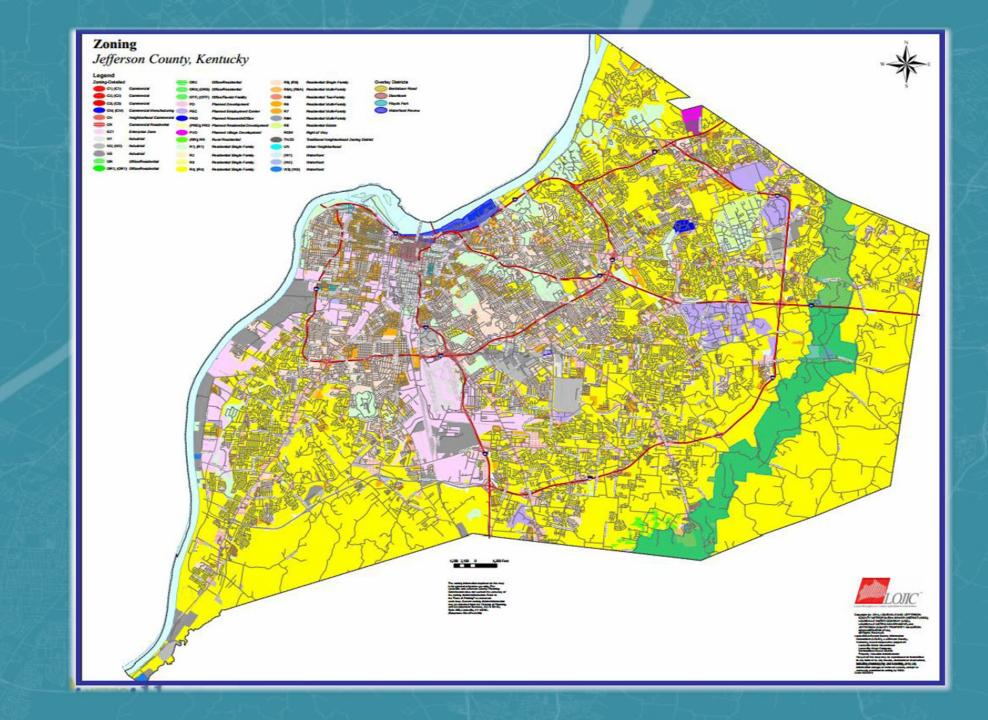
Zoning Districts

Residential

- Single Family Residential Districts
- Multi-family Residential Districts
- Office-Residential Districts

• Non-Residential

- Commercial Districts
- Manufacturing Districts
- Multipurpose Districts:

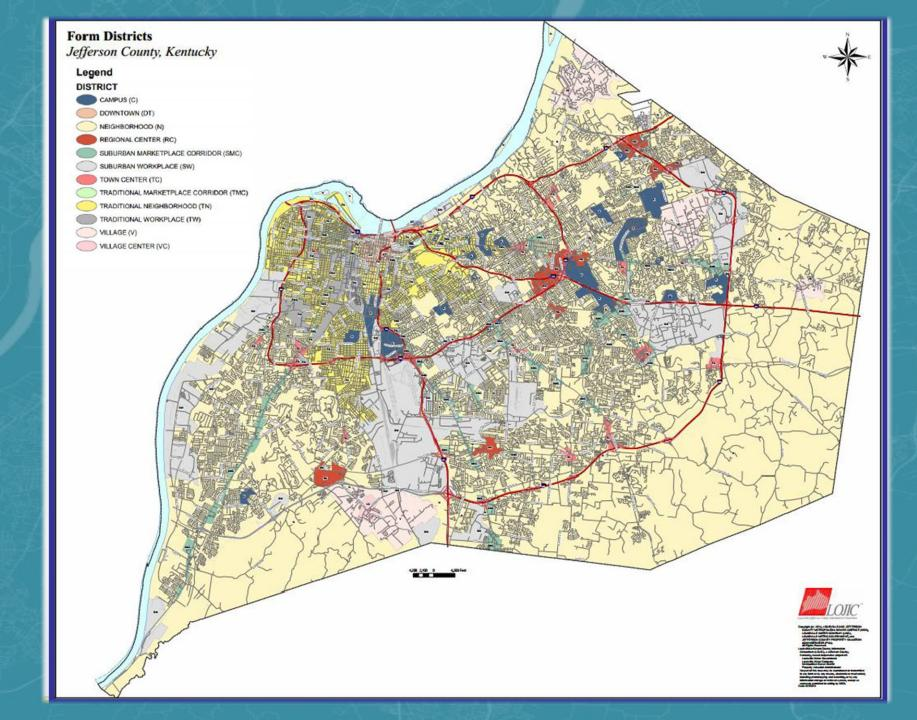


- Regulate building and site design
- Twelve Form Districts
- Traditional
 - Buildings located close to road
 - Parking spaces behind building
 - Streets grid pattern with alleys and sidewalks
 - Narrow residential lots
 - Non-residential uses at street corners
- Suburban
 - Buildings set back from road
 - Parking in front of building
 - Larger residential lots
 - Less transit and pedestrian oriented than traditional forms





Traditional	Suburban		
Form	Form		
Downtown	Regional Center		
Traditional Marketplace Corridor	Suburban Marketplace Corridor		
Village Center	Village Outlying		
Traditional Workplace	Suburban Workplace		
Traditional Neighborhood	Neighborhood		
Town Center	Campus		



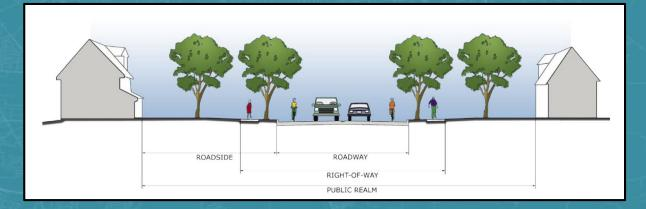
Plan 2040

- Recommended the creation of two new form districts:
 - Urban Center Neighborhood
 - Conservation Neighborhood

Street Design and Access Standards

- Access management
- Street design and naming
- Transit
- Traffic and air quality assessment





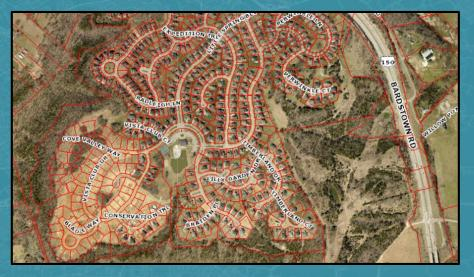
Landscaping and Tree Canopy

- Landscape design
- Tree canopy requirements
- Parkways and scenic corridors
- Streetscape master plans



Other Standards

Subdivision regulations
Sign regulations
Parking regulations
Procedures











PROCESS AND EDUCATION

Development Process

Office of Planning and Design Services



DEVELOP LOUISVILLE *LOUISVILLE FORWARD*

BOZA

- Board of Zoning Adjustment (BOZA) hears the following cases:
- Conditional Use Permits (CUP)
 - Short Term Rentals
 - Outdoor Alcohol Sales and consumption
 - Daycares
- Variances
 - Fence height
 - Building Height
 - Buildings in setbacks

CUP Process

• Agency Review Pre- Neighborhood Application **Submittal** Meeting Formal Agency Application Review **BOZA Public** • Final Hearing Action

Variance Process

Application Submittal

• Agency Review





BOZA Public Hearing

• Final Action

Planning Commission Committees of the Planning Commission

- Development Review Committee (DRC)
- Land Development and Transportation (LD&T)
- Types of cases the Planning Commission hears:
 - Zoning Change
 - Development Plans
 - Subdivisions

Zoning Process



Development Plan/Subdivision Process

Application Submittal

• Agency Review

Land Development and Transportation (LD&T) or Development Review Committee (DRC)

• Final Action



(113)

(1003)

106

(110)[†] 8308 SF

(109)

(107)

108

ISERVATION AREA #3

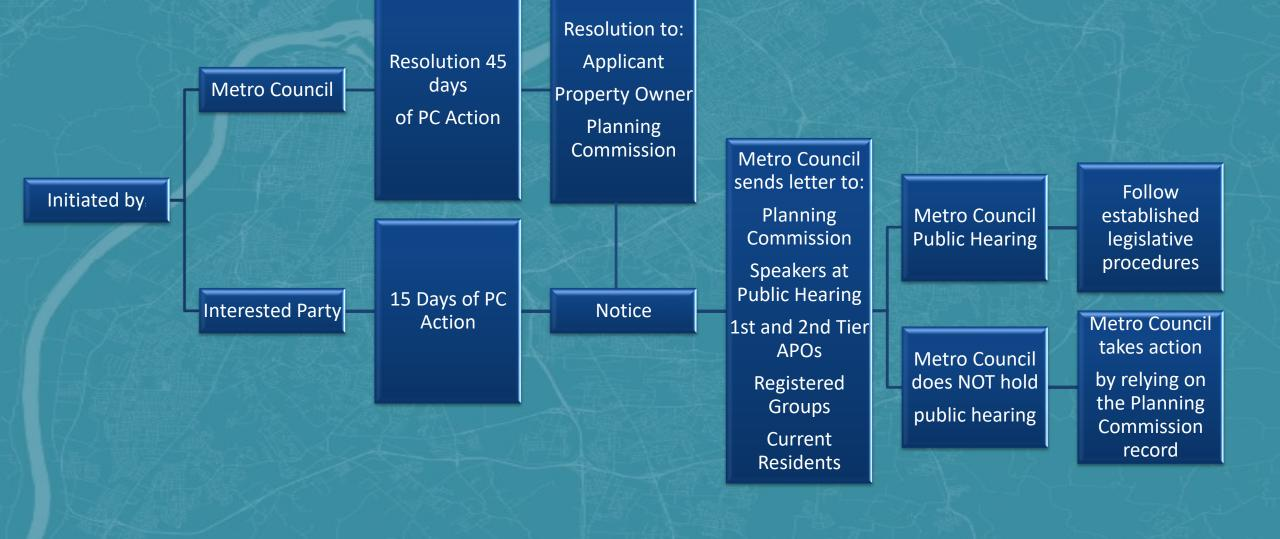
PROP. TOCA #2

1.6± ACRES (71,124 S.F.)

(105)

103

Legislative Review of Development Plans



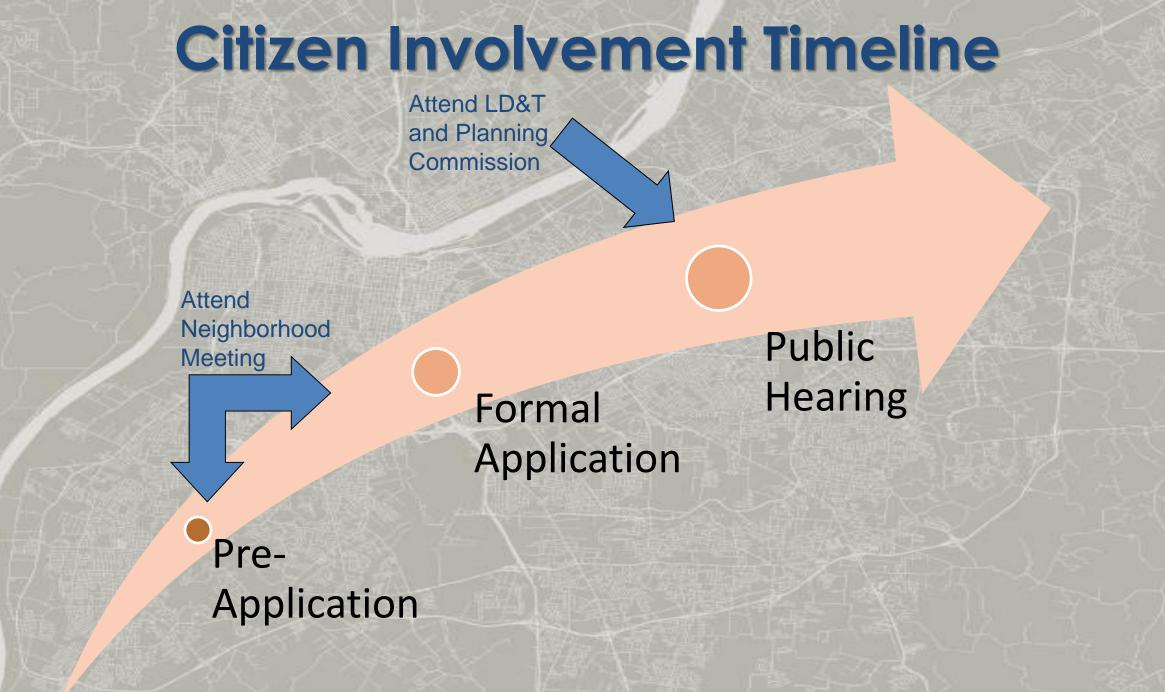
Ministerial vs. Discretionary

- Ministerial:
 - Category 3
 Development Plans
 - Preliminary Subdivisions

- Discretionary:
 - Changes in Zoning
 - Development Plans
 - Waivers

How Citizens Get Involved

- Attend neighborhood meetings
- Sign up for neighborhood notifications for your council district
- Use resources to educate yourself and community
- Contact case manager
- Attend public meetings



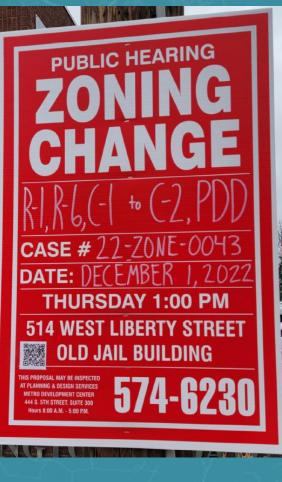
Noticing

- Notices Sent by Email and USPS
 - Prior to Neighborhood Meeting
 - Prior to LD&T
 - Prior to PC
- Notices sent to:
 - 1st and 2nd tier APO & current residents
 - Gov Delivery Recipients
 - PDS Staff
- Sign Posted (KRS 100)
 - Prior to PC
- Legal Ad (KRS 100)
 - Prior to PC



PUBLIC HEARING Louisville Metro Planning Commission June 16, 2016 at 1:00 P.M. Old Jail Building, 514 W. Liberty Zoning Change for Case: #16ZONE1012 At 5900 US Highway 42

Cases may be inspected in the office of Metro Planning and Design, 444 S. 5th Street, Suite 300, Louisville, KY. For special accommodations or additional information, contact Planning at 574-6230 or www.louisvilleky .gov/planningdesign. TDD 1-800-648-6056.



Postcard Notice



A CE

PUBLIC PUBLIC

L

You are invited to attend a review for a CHANGE IN ZONING from R-1 (Single Family Residential), R-6 (Mutli-Family Residential), C-1 (Commercial), and C-2 Commercial to PDD (Planned Development District) with a WAIVER and a ROAD CLOSURE of Beargrass Avenue.

Subject Property:	2297, 2301, 2313, 2345 LEXINGTON RD
Case Number:	22-ZONE-0043 AND 22-STRCLOSURE-0017
Case Manager:	JULIA WILLIAMS (julia.williams@louisvilleky.gov)

Meeting Type: Meeting Date: Time: Location: PLANNING COMMISSION THURSDAY, DECEMBER 1, 2022 Meeting will begin at 1:00 PM and continue until all cases are heard 514 W Liberty Street, 40202

Learn how to watch and participate online at https://louisvilleky.gov/government/upcoming-public-meetings

To view documents related to this proposal, please visit <u>https://aca-prod.accela.com/LJCMG</u> or: Louisville Metro Planning and Design Services (Hours: 8:00 AM to 5:00 PM) 444 S. 5th Street, 3rd Floor, Louisville, KY 40202 (502) 574-6230

Or visit https://louisvilleky.gov/government/planning-design for:

- More information on zoning processes
- Public comment opportunities
- Applications for a petition for a night hearing, including procedures to change the time and/or location of a
 public hearing to 6:00 pm or later downtown, or to a convenient location.
- Visit https://louisville.legistar.com/Calendar.aspx for meeting agenda and staff report

Persons who desire special accommodations should contact the Planning Commission office at (502) 574-6230 at least one week prior to this meeting. TDD users please use the Relay Service, 1-800-648-6056.



Neighborhood Notification

$\bigcirc \bigcirc$ $\bigcirc \bigcirc \bigcirc$

<u>https://public.govdelivery.com/accounts/KYLOUISVILLE/subscriber/new</u>

Weekly Activity Report



LOUISVILLE METRO PLANNING & DESIGN SERVICES

Inter-Agency Review Agenda

5850N CO ³								
NEW APPLICATIONS								
Case #	Project Name	Address	Council District	Submittal Date	Comments Due Date	Case Manager		
Certificate of Appropriate	enecc							
20-COA-0264	Clifton- Painting a certificate of appropriateness to pa	316 S EWING AVE aint front porch pillars.	09	11/24/2020		Charles Fister		
20-COA-0265	Old Louisville Historic Restoration NPS & SHPO-compliant restoration	1338 S FLOYD ST of c. 1895 residence located in the TNZD.	06	11/25/2020		Katherine Groskreutz		
20-COA-0266	Old Louisville - Renovate Rear Section of the Building Restore the upper porch and railing,	1455 S 6TH ST, Bidg replace siding, add door to basement	06	11/29/2020		Katherine Groskreutz		
Change in Zoning-Form	District							
20-ZONE-0117	Pirouette Ave apts A change in zoning from PRD to R6	9418 PIROUETTE AVE to allow 136 unit apartment community on 8.9	13 92 acres.	11/30/2020	12/08/2020	Joel Dock		
Change in Zoning-Form	District Pre-Application							
20-ZONEPA-0115	Snow Removal Equipment Building A change in zoning pre-application t	4350 PARK BLVD to rezone 7.91 acres of R-6 to C-1 for a storag	21 je facility.	11/24/2020	12/07/2020	Joel Dock		
20-ZONEPA-0116	KJS Multi-Family Development	4805 BARDSTOWN RD	22	11/30/2020	12/16/2020	Dante St. Germain		
A change of zoning from R4 Residential & C1 Commercial to R7 Residential is requested for 18.01 +/- acres located at 4805, 4809, 4811, 4813, 4901, and 4907 Bardstown Road to allow 348 multi-family residential units in 15 three story buildings with a dog park, clubhouse, and open space.								
20-ZONEPA-0118	Hoba Gallery A change in zoning pre-application t	3119 PORTLAND AVE to rezone .19 acres from UN to CR to allow for	05 r an existing residen	11/30/2020 tial structure to be a	12/09/2020 in art gallery.	Joel Dock		
Conditional Use Permit P	Pre-Application							
20-CUPPA-0156	Short Term Rental A conditional use permit pre applica	1321 HOWARD ST tion for a short term rental on 0.16 acres in the	21 e R4 zoning dostrict	11/25/2020	12/02/2020	Zachary Schwager		
District Development Pla	an a							
20-DDP-0073	265 Logistics Park A revised district development plan	application to create a 96800 square foot offic	e & warehouse on 2	11/30/2020 24.2 acres in a M-3 2	12/08/2020 zoning district.	Jay Luckett		
Floyds Fork Overlay Rev	few (

Page 1

ILSV/	
Louisville Met	ro Business-Portal
www.louisvilleky.gov/businessportal	
ne ♀Search + New - ?Help	
Attention builders/contractors:	Register for an Account
Attention builders/contractors: Building permits are listed under the Building tab below. Building, con	Register for an Account an Account of the Account
Attention builders/contractors:	
Attention builders/contractors: Building permits are listed under the Building tab below. Building, con For Special Events or Fireworks Permits:	

To search for a planning case, enter data into one or more of the fields below. Case numbers (since 2007), should be entered in the **Record Number** field. To search for a historic zoning case with a docket number (cases before 2007), enter the docket number in the **Project Name** field. For example, enter 9-15-00 in the Project Name field to find information for that zoning case. Do not add any extra numbers or characters to the docket number. After you click on the appropriate search result, use the dropdown under **Record Info** and click on **Attachments** to view any documents associated with the case.

https://aca-louisville.accela.com/ljcmg/



<u>https://louisville.legistar.com/Calendar.aspx</u>

Provide and the second s				Contraction of the second		
Louisville Metro Government				ille Metro Go & Meeting Porta		<u>Sign Ir</u>
Louisvilleky.gov Legislation Calendar	Metro Council	All Boards & Comr	nittees People 2008-2013 Arc	hives 🔪 Planning Sub-Cor	mmittees	
List View Calendar View Search: This Mont	th 💌	All All Boards & C	Committees	notes 🗆 closed captions		🔽 🕻 Share) 🖾 RSS 🖉 Alerts
Search Calendar <u>Help</u>						
26 records Group Export						
Name	Meeting Date 👻	31 Meeting Time	Meeting Location	Meeting Details Agenda	Action Summary/Minutes	Video
Board of Zoning Adjustment	12/21/2020	31 1:00 PM	Online Via Webex	Meeting details Not ava	ailable Not available	Not available
Code Enforcement Board	12/18/2020	31 9:30 AM	Old Jail Building	Meeting details 🛛 覚 Age	enda Not available	Not available
Historic Landmarks & Preservation Dst. Commission	12/17/2020	31 9:00 AM	Online via Webex	Meeting details Not ava	ailable Not available	Not available
Development Review Committee	12/16/2020	31 1:00 PM	Online via Webex	Meeting details Not ava	ailable Not available	Not available
VAPStat Joint Meeting	12/14/2020	31 3:00 PM	Old Jail Auditorium <i>Meeting run via Cisco WebEx Video</i>	Meeting details Not ava	ailable Not available	Not available
Code Enforcement Board	12/11/2020	31 9:30 AM	Old Jail Building	<u>Meeting details</u> 📆 <u>Age</u>	enda Not available	Not available
Metro Council	12/10/2020	31 6:00 PM	Council Chambers	Meeting details Not ava	ailable Not available	Not available
Committee of the Whole	12/10/2020	31 5:15 PM	First Floor Conference Room	Meeting details Not ava	ailable Not available	Not available
Land Development & Transportation Committee	12/10/2020	31 1:00 PM	Online via Webex	Meeting details Not ava	ailable Not available	Not available
Committee on Committees	12/8/2020	31 4:00 PM	Council Chambers	Meeting details Not ava	ailable Not available	Not available
Board of Zoning Adjustment	12/7/2020	31 1:00 PM	Online Via Webex	<u>Meeting details</u> 📆 <u>Age</u>	enda Not available	Not available
(1.5.C) (1.5.C)			of the disk	••• •• ••• # *	and the second sec	

Planning and Design

PLANNING & DESIGN

Home / Government / See all city departments / Planning & Design

Department Home

About Planning & Design Services

Upcoming Public Meetings

Boards, Commissions and Committees

Neighborhood Meeting Info

Group Housing Regulation

Equity Review of the Land Development Code

Land Development Code



Land Development Code



Planning & Design Applications





 <u>https://louisvilleky.gov/government/planning-</u> design

User Guide



<u>https://louisvilleky.gov/government/planning-design/user-guides</u>

LOJIC

• www.lojic.org

